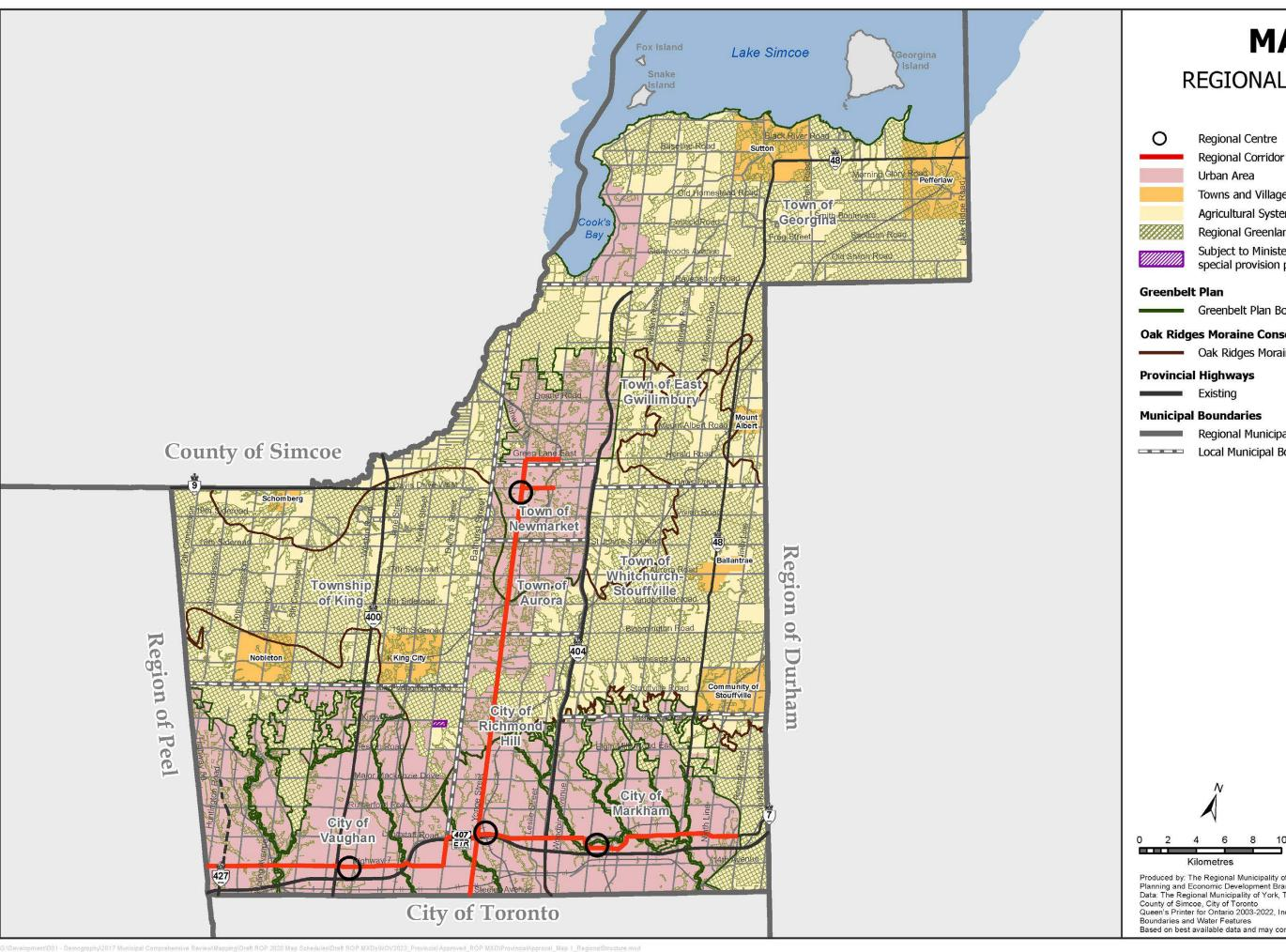
MAPS

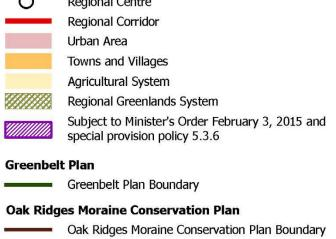
MAP 1	REGIONAL STRUCTURE
MAP 1A	LAND USE DESIGNATIONS
MAP 1B	URBAN SYSTEM OVERLAYS
MAP 1C	PROVINCIAL OAK RIDGES MORAINE CONSERVATION PLAN and GREENBELT PLAN DESIGNATIONS
MAP 2	REGIONAL GREENLANDS SYSTEM
MAP 3	AREAS OF NATURAL AND SCIENTIFIC INTEREST
MAP 4	KEY HYDROLOGIC FEATURES
MAP 5	WOODLANDS
MAP 6	WELLHEAD PROTECTION AREAS and INTAKE PROTECTION ZONES
MAP 7	VULNERABLE AQUIFERS within THE OAK RIDGES MORAINE CONSERVATION
	PLAN AREA and CLEAN WATER ACT
MAP 8	MINERAL AGGREGATE RESOURCE AREAS
MAP 9A	REGIONAL ROAD CYCLING NETWORK
MAP 9B	REGIONAL TRAIL NETWORK
MAP 10	RAPID TRANSIT NETWORK
MAP 11	STREET NETWORK
MAP 12A	SIGNIFICANT GROUNDWATER RECHARGE AREAS and RECHARGE MANAGEMENT AREAS
MAP 12B	SIGNIFICANT SURFACE WATER CONTRIBUTION AREAS and ECOLOGICALLY SIGNIFICANT
	GROUNDWATER RECHARGE AREAS
MAP 13	OAK RIDGES MORAINE LANDFORM CONSERVATION AREA



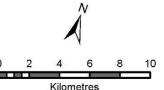


MAP 1

REGIONAL STRUCTURE

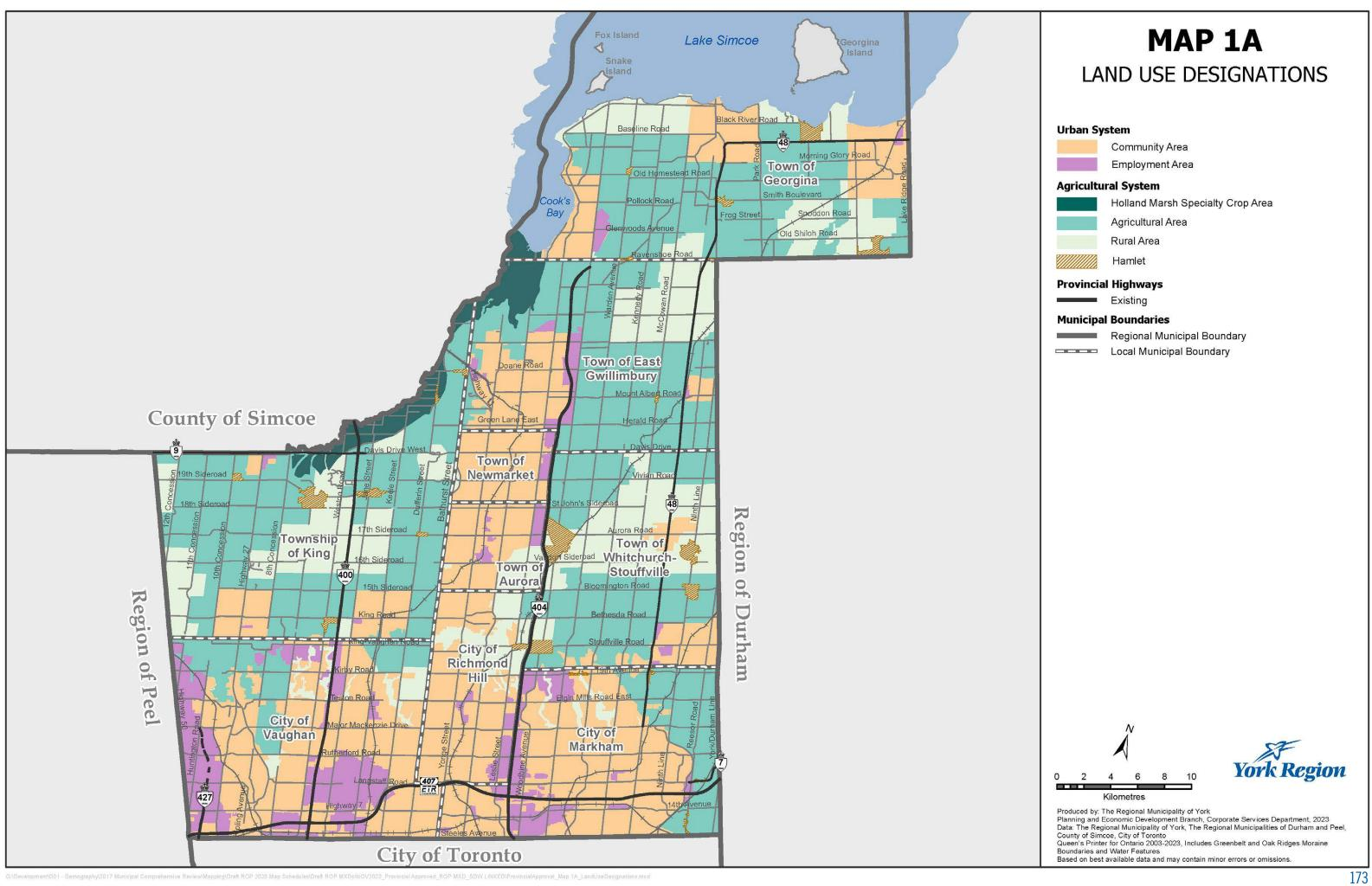


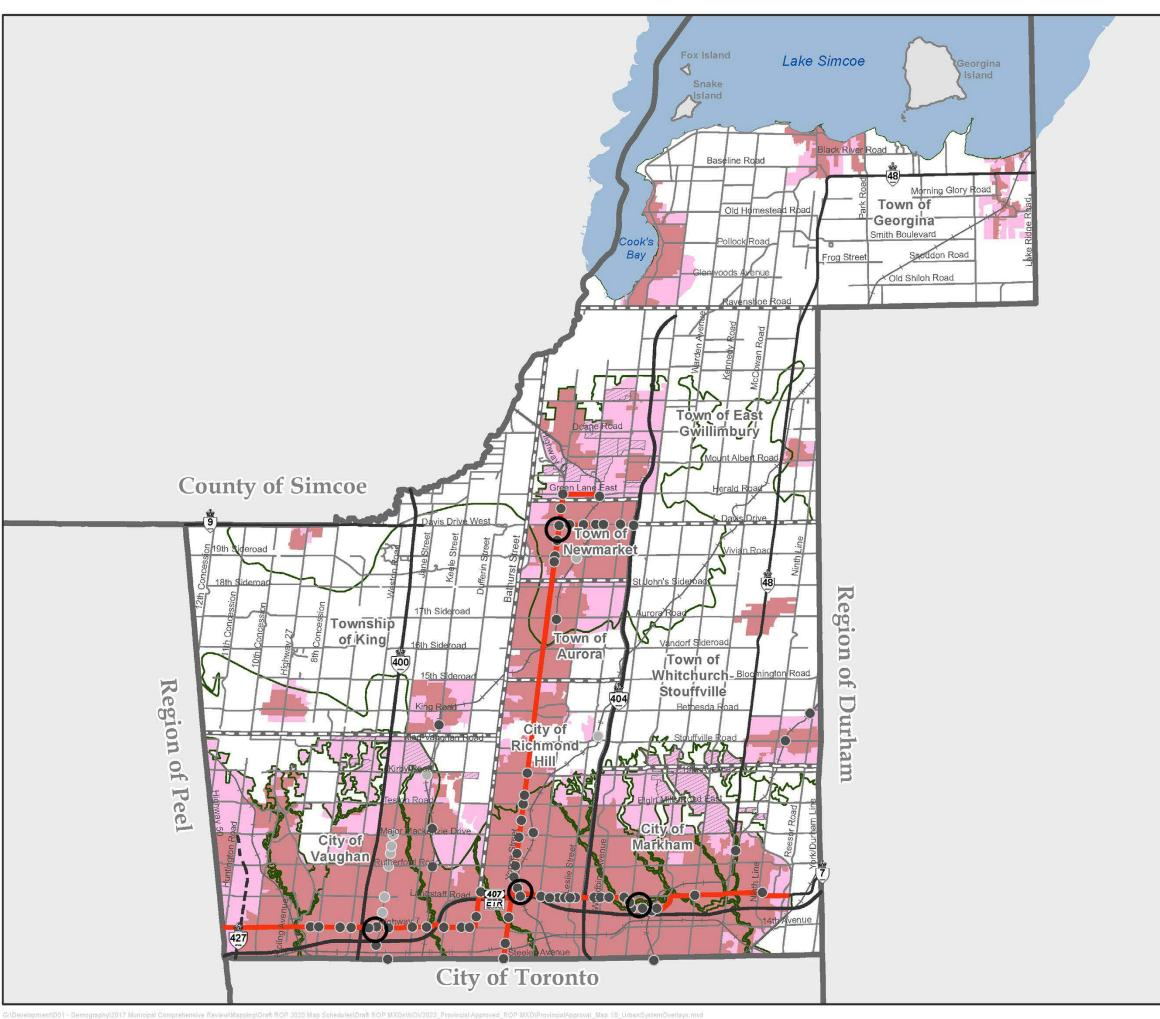
Regional Municipal Boundary Local Municipal Boundary





Produced by: The Regional Municipality of York
Planning and Economic Development Branch, Corporate Services Department, 2022
Data: The Regional Municipality of York, The Regional Municipalities of Durham and Peel, County of Simcoe, City of Toronto
Queen's Printer for Ontario 2003-2022, Includes Greenbelt and Oak Ridges Moraine





MAP 1B

URBAN SYSTEM OVERLAYS

Regional Centre

Regional Corridor

Protected Major Transit Station Area

Future Major Transit Station Area

Built Up Area

Greenbelt Plan

Greenbelt Plan Boundary

Designated Greenfield Area

Designated Greenfield Area

New Community Area

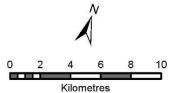
Provincial Highways

Existing

Municipal Boundaries

Regional Municipal Boundary

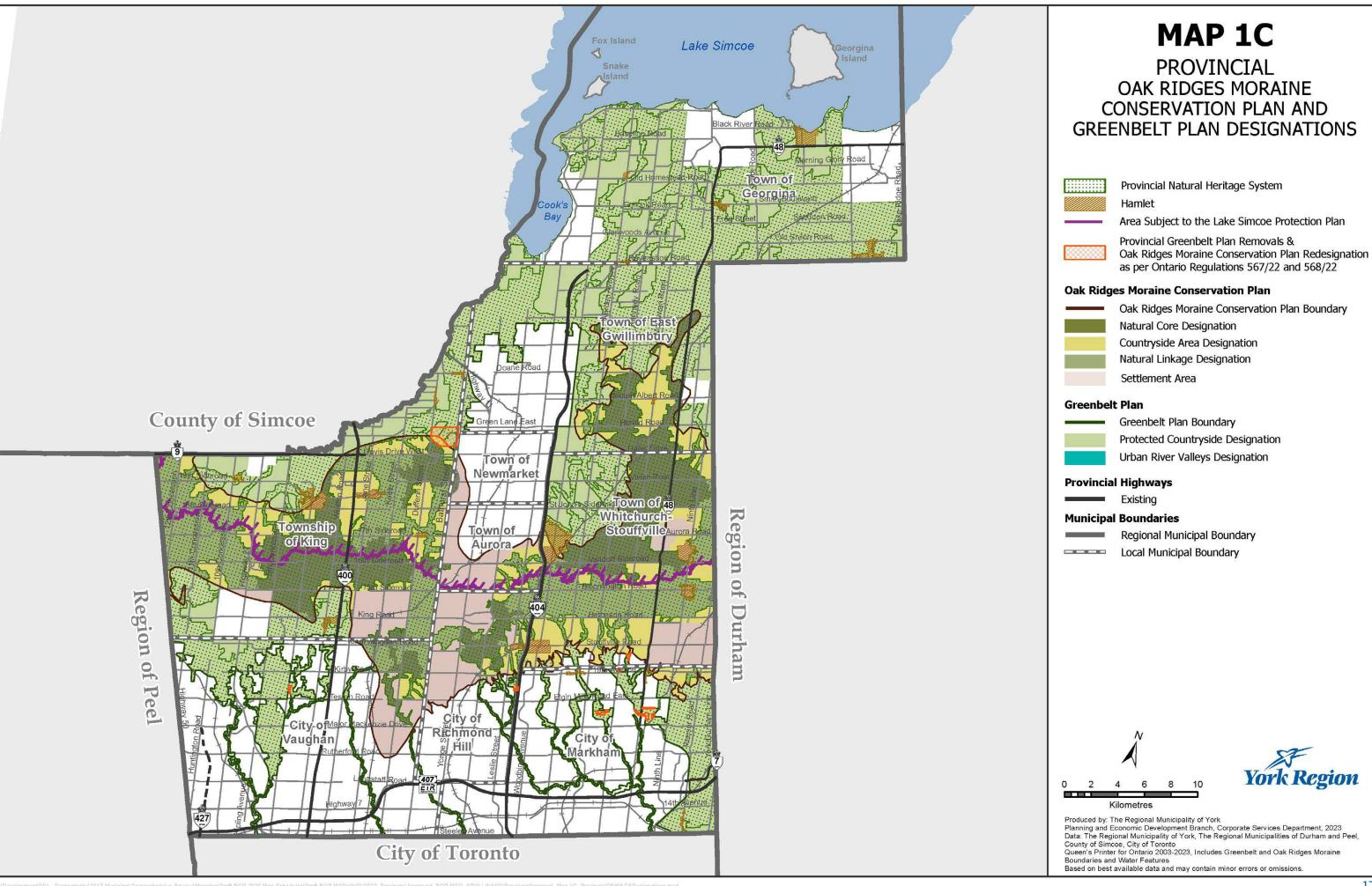
Local Municipal Boundary

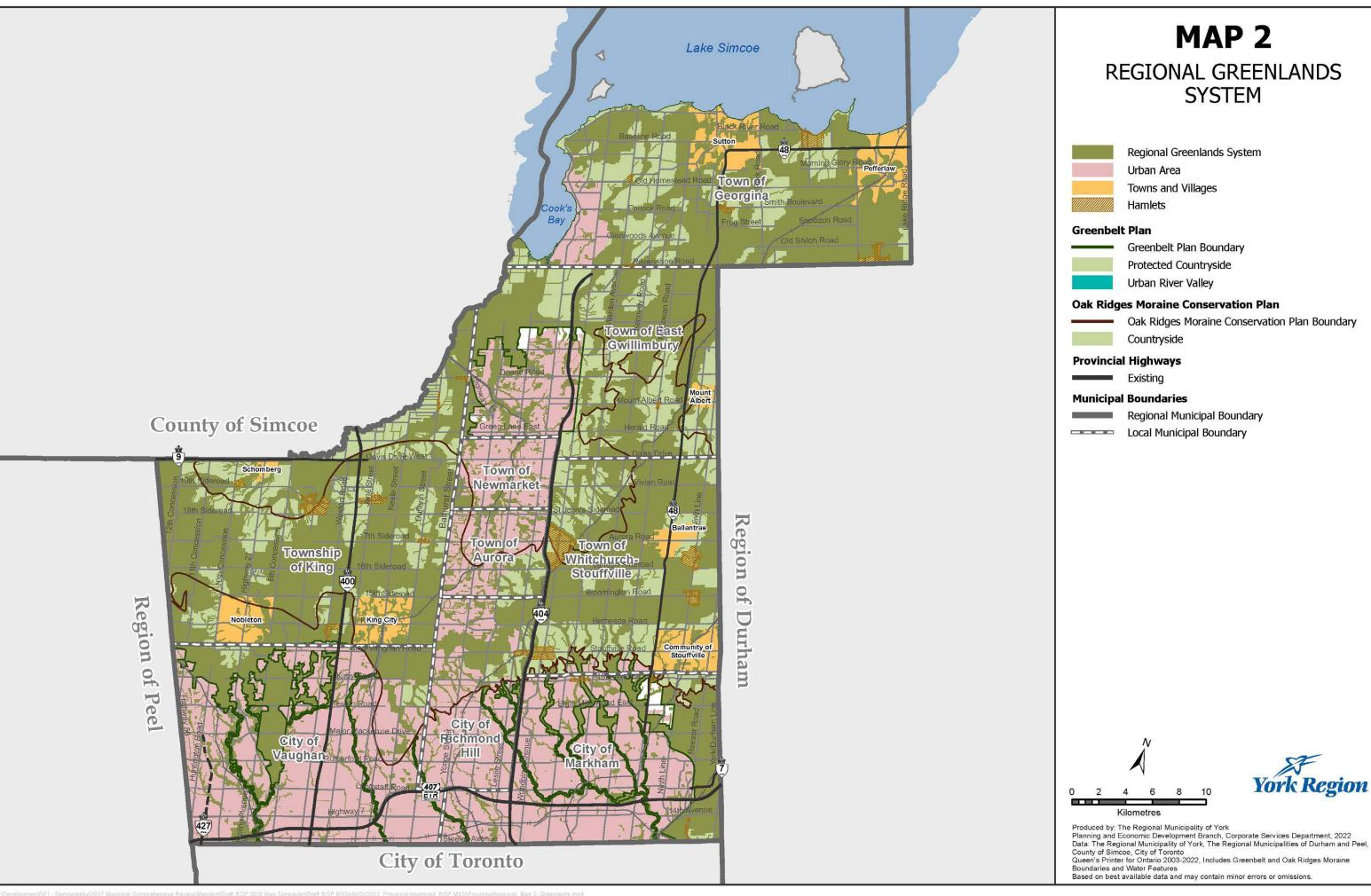


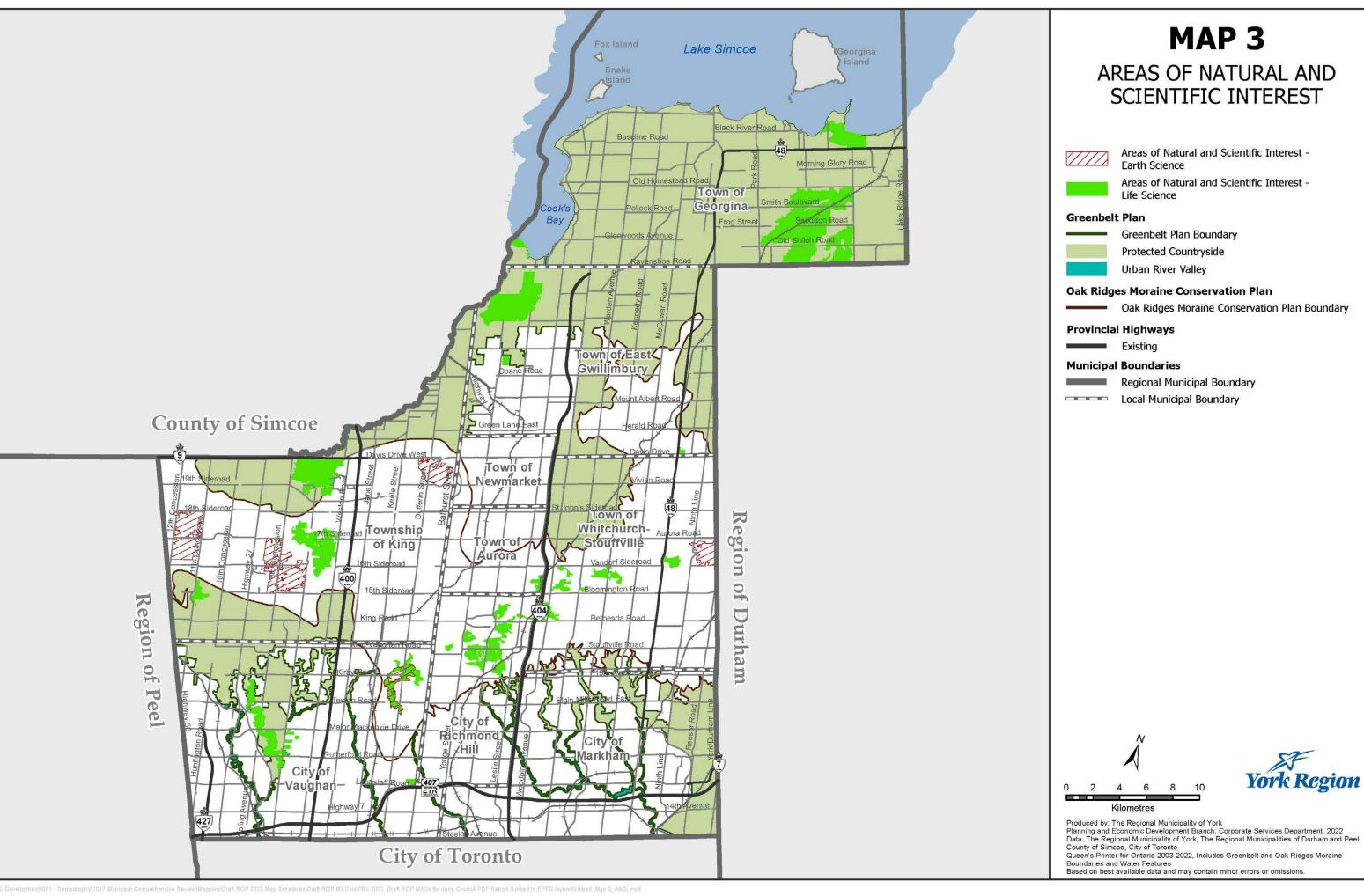


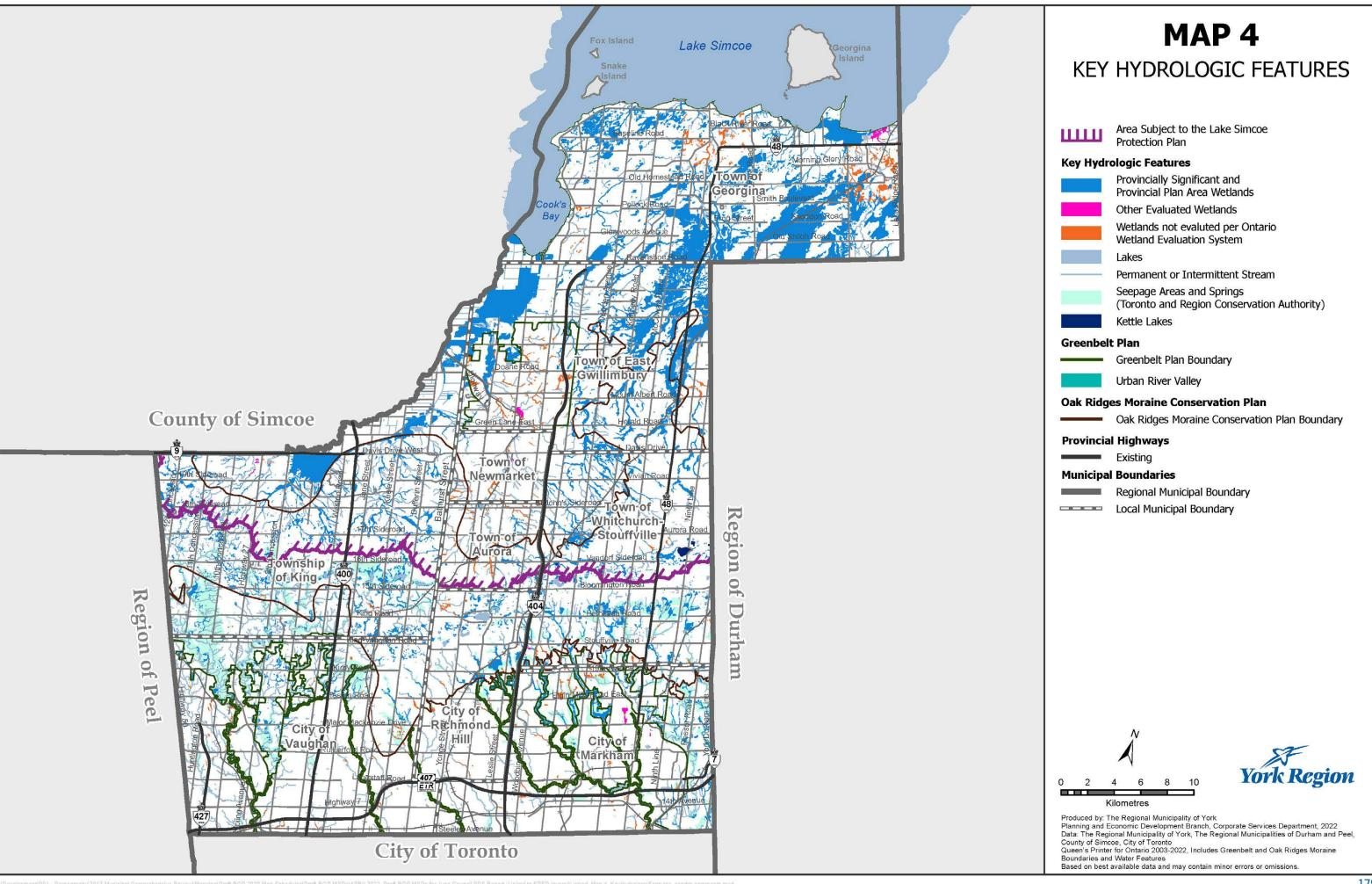
Produced by: The Regional Municipality of York
Planning and Economic Development Branch, Corporate Services Department, 2022
Data: The Regional Municipality of York, The Regional Municipalities of Durham and Peel, County of Simcoe, City of Toronto
Queen's Printer for Ontario 2003-2022, Includes Greenbelt and Oak Ridges Moraine

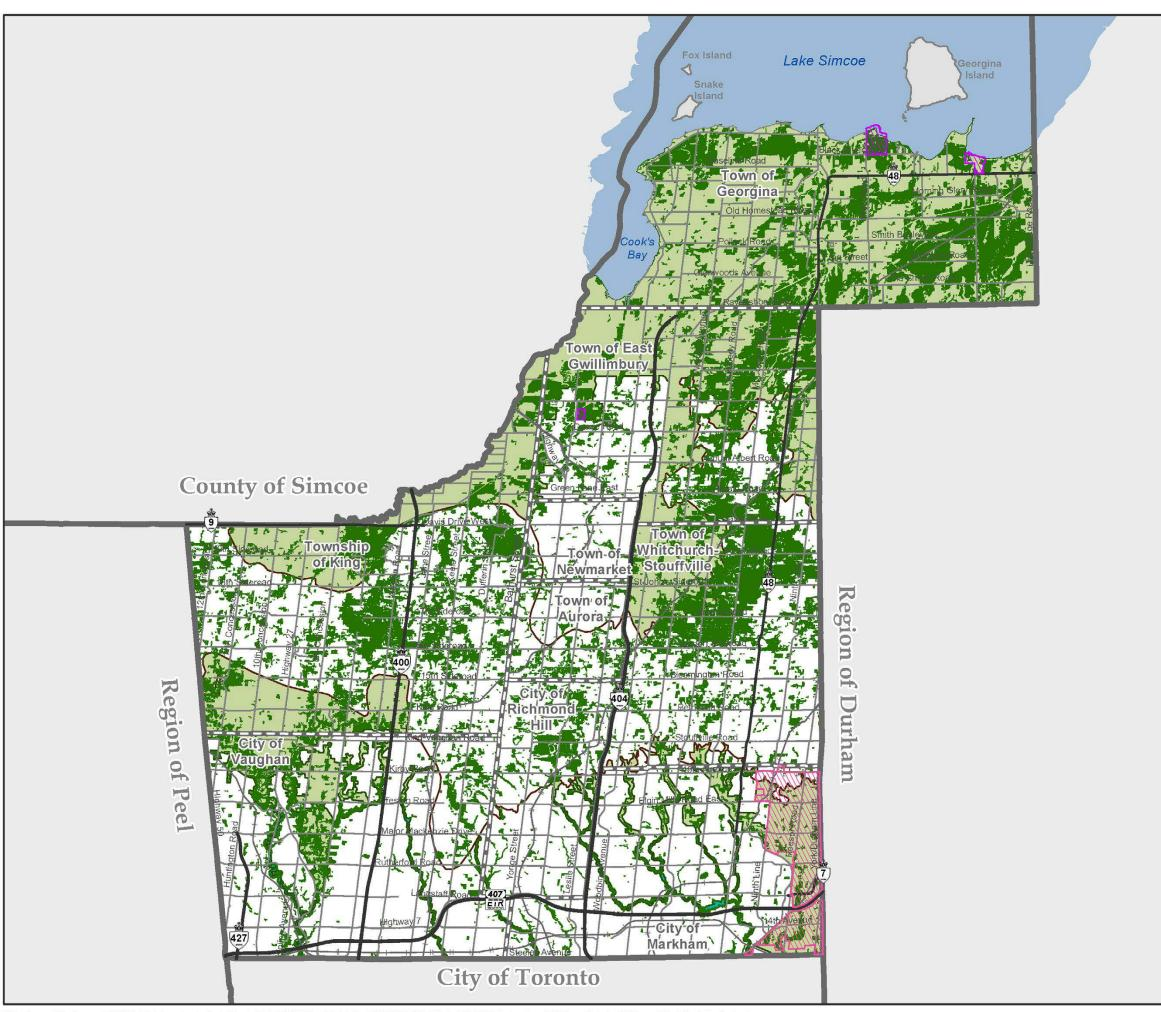
Boundaries and Water Features











MAP 5 **WOODLANDS**

Woodlands



Provincial Park



Rouge National Urban Park

Greenbelt Plan

Greenbelt Plan Boundary Protected Countryside



Urban River Valley

Oak Ridges Moraine Conservation Plan

Oak Ridges Moraine Conservation Plan Boundary

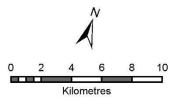
Provincial Highways

Existing

Municipal Boundaries



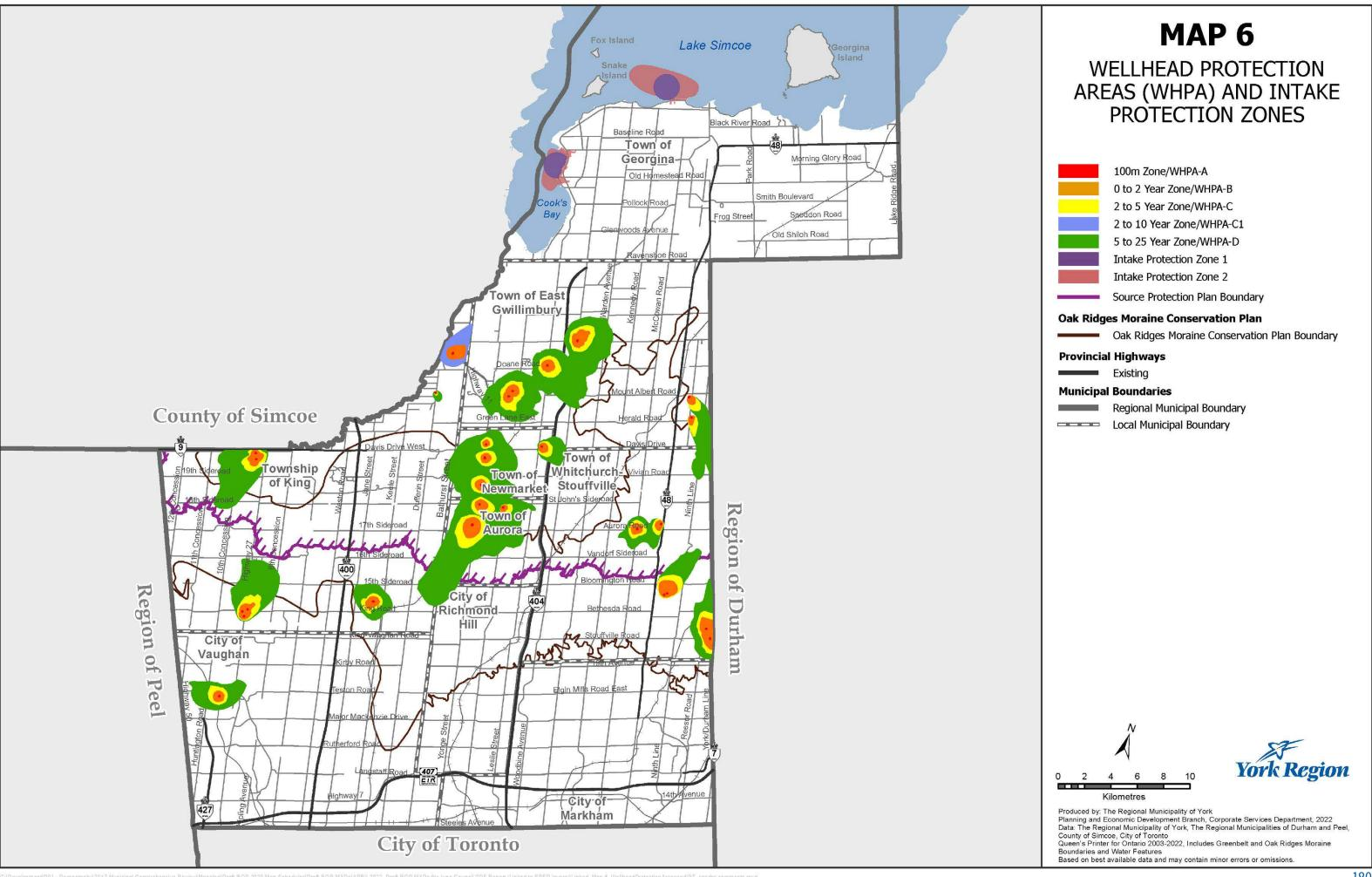
Regional Municipal Boundary

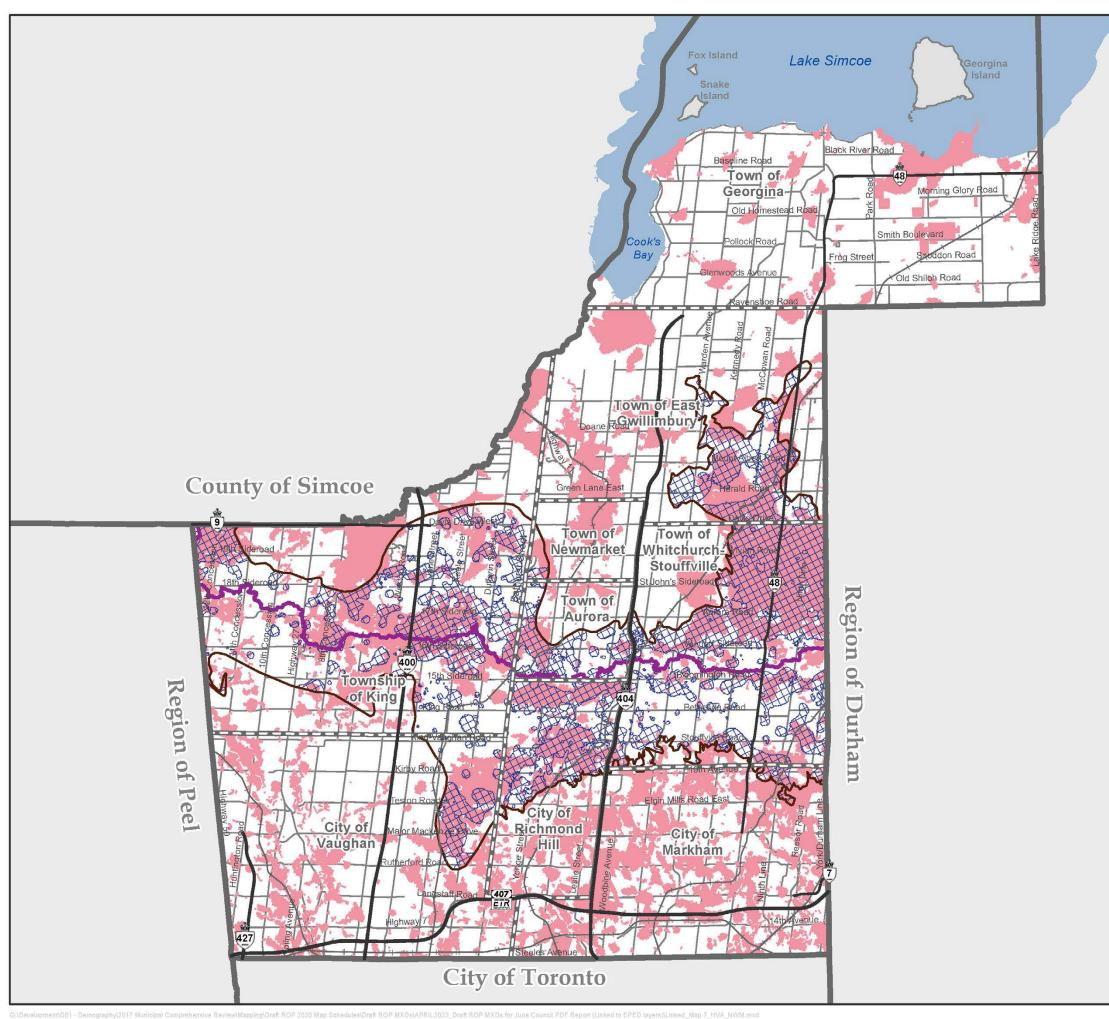




179

Produced by: The Regional Municipality of York
Planning and Economic Development Branch, Corporate Services Department, 2022
Data: The Regional Municipality of York, The Regional Municipalities of Durham and Peel,
County of Simcoe, City of Toronto
Queen's Printer for Ontario 2003-2022, Includes Greenbelt and Oak Ridges Moraine
Boundaries and Water Features
Based on best available data and may contain minor errors or omissions.





MAP 7

VULNERABLE AQUIFERS WITHIN THE OAK RIDGES MORAINE CONSERVATION PLAN AREA AND CLEAN WATER ACT

Highly Vulnerable Aquifers

Area of High Aquifer Vulnerability, Oak Ridges Moraine Conservation Plan

Source Protection Plan Boundary¹

Oak Ridges Moraine Conservation Plan

Oak Ridges Moraine Conservation Plan Boundary

Provincial Highways

Existing

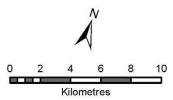
Municipal Boundaries



Regional Municipal Boundary

Local Municipal Boundary

¹Area north of Source Protection Plan boundary is subject to the South Georgian Bay Lake Simcoe Source Protection Plan and area to south is subject to the Credit Valley, Toronto and Region & Central Lake Ontario Source Protection Plan

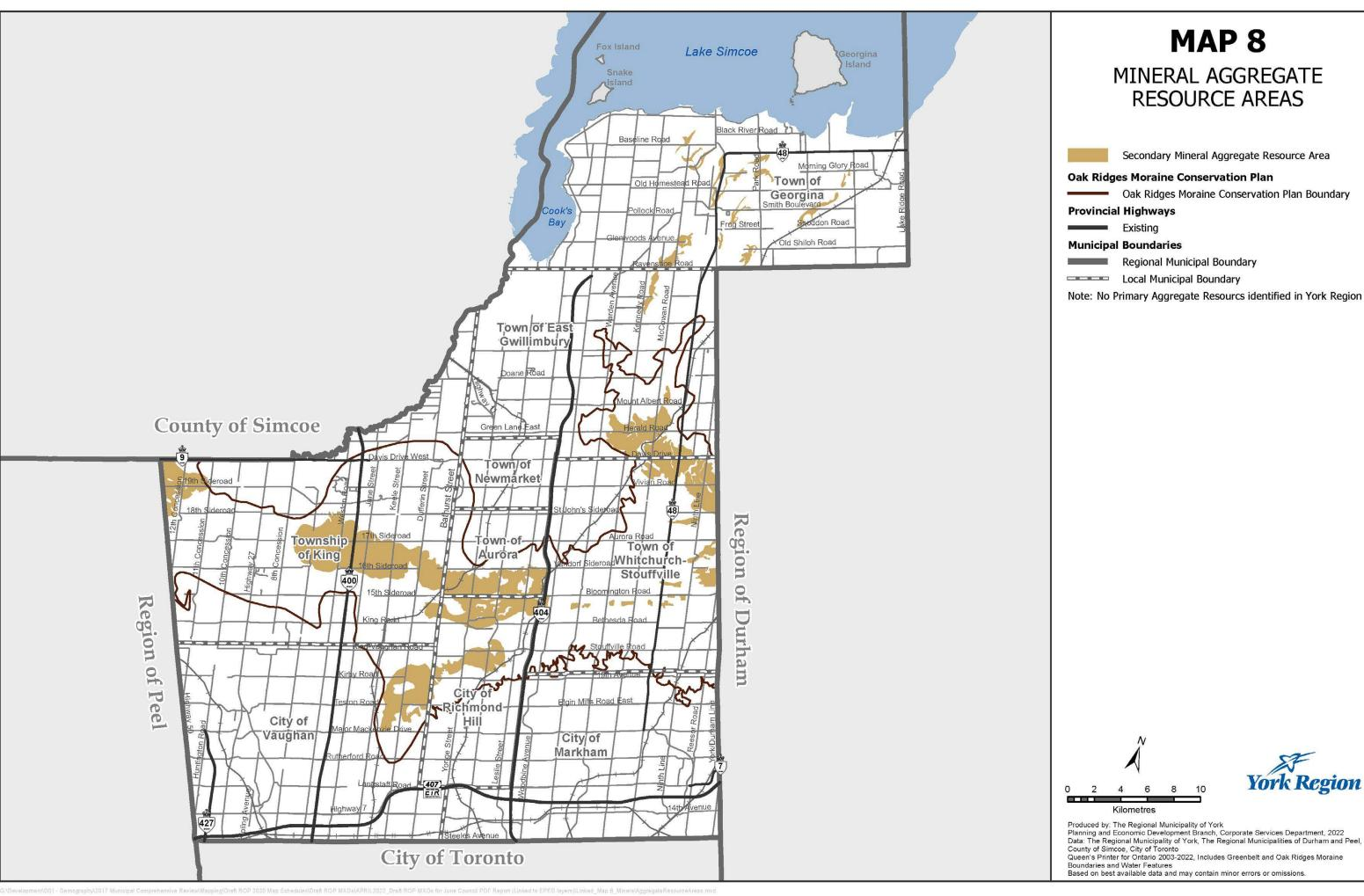




Produced by: The Regional Municipality of York

Planning and Economic Development Branch, Corporate Services Department, 2022
Data: The Regional Municipality of York, The Regional Municipalities of Durham and Peel, County of Simooe, City of Toronto
Queen's Printer for Ontario 2003-2022, Includes Greenbelt and Oak Ridges Moraine

Boundaries and Water Features



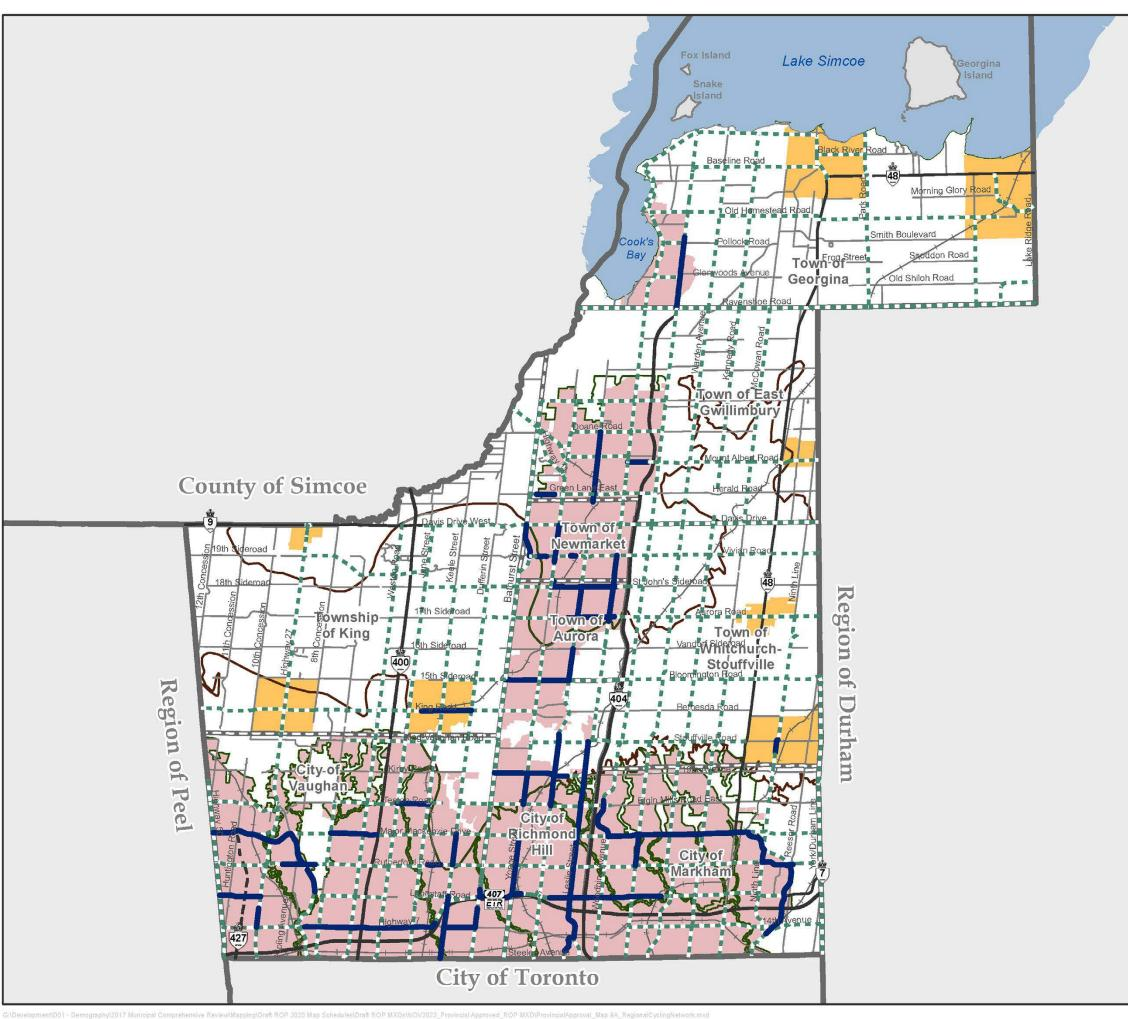
MINERAL AGGREGATE **RESOURCE AREAS**

Secondary Mineral Aggregate Resource Area

Oak Ridges Moraine Conservation Plan Boundary

Regional Municipal Boundary





MAP 9A

REGIONAL ROAD CYCLING NETWORK



Urban Area

Towns and Villages

Cycling Network and Facilities*

Dedicated and Separated Facilities

- - - Proposed Cycling Facilities

Greenbelt Plan

Greenbelt Plan Boundary

Oak Ridges Moraine Conservation Plan

Oak Ridges Moraine Conservation Plan Boundary

Provincial Highways

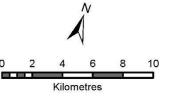
Existing

Municipal Boundaries

Regional Municipal Boundary

Local Municipal Boundary

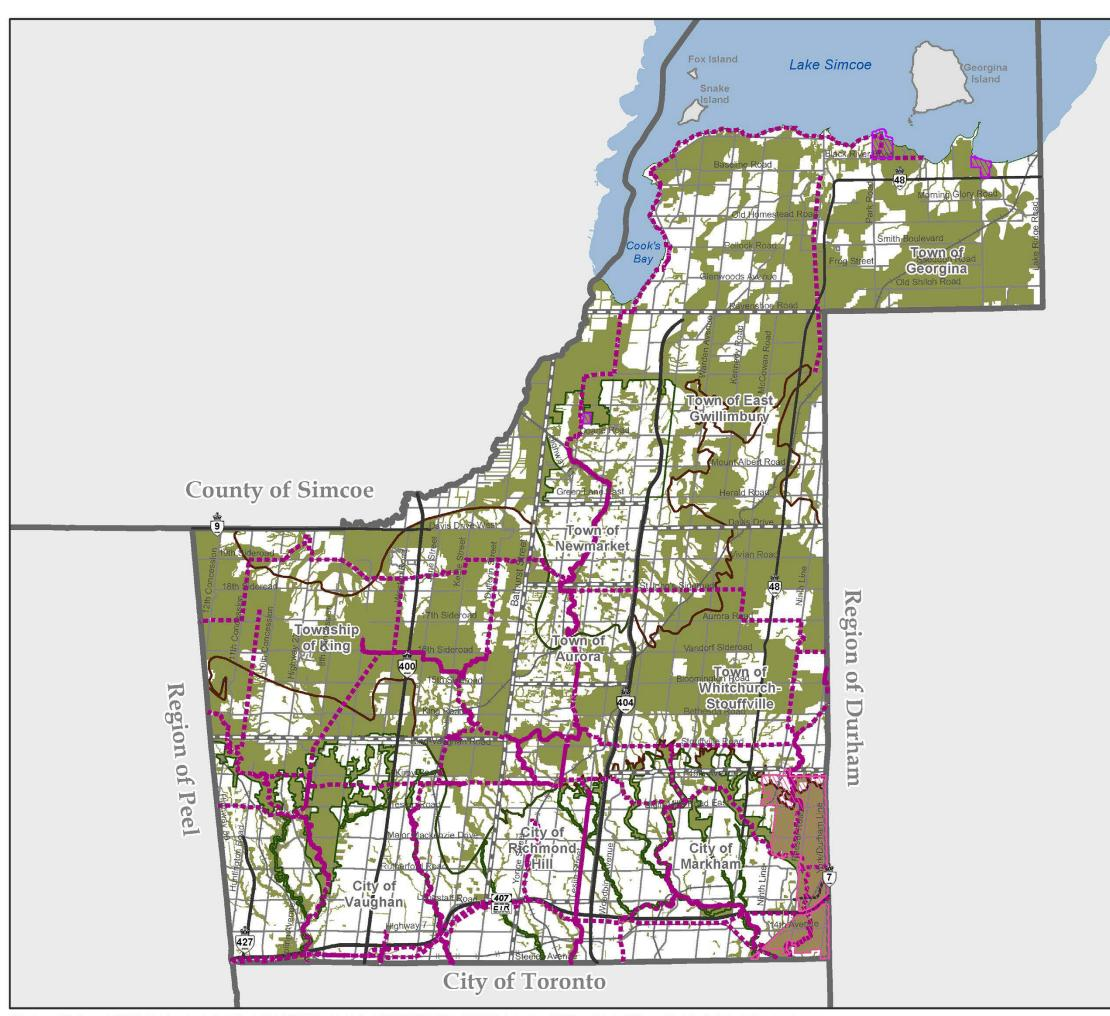
*Wherever possible, existing cycling network is subject to infrastructure improvements in order to align with the Pedestrian and Cycling Planning and Design Guidelines.





Produced by: The Regional Municipality of York
Planning and Economic Development Branch, Corporate Services Department, 2022
Data: The Regional Municipality of York, The Regional Municipalities of Durham and Peel, County of Simcoe, City of Toronto
Queen's Printer for Ontario 2003-2022, Includes Greenbelt and Oak Ridges Moraine

Boundaries and Water Features



MAP 9B

REGIONAL TRAIL NETWORK



Regional Greenlands System

Provincial Park

Rouge National Urban Park

Cycling Network and Facilities

Existing Region-Wide Trail Network Proposed Region-Wide Trail Network

Greenbelt Plan

Greenbelt Plan Boundary

Oak Ridges Moraine Conservation Plan

Oak Ridges Moraine Conservation Plan Boundary

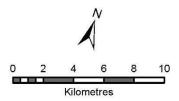
Provincial Highways

Existing

Municipal Boundaries

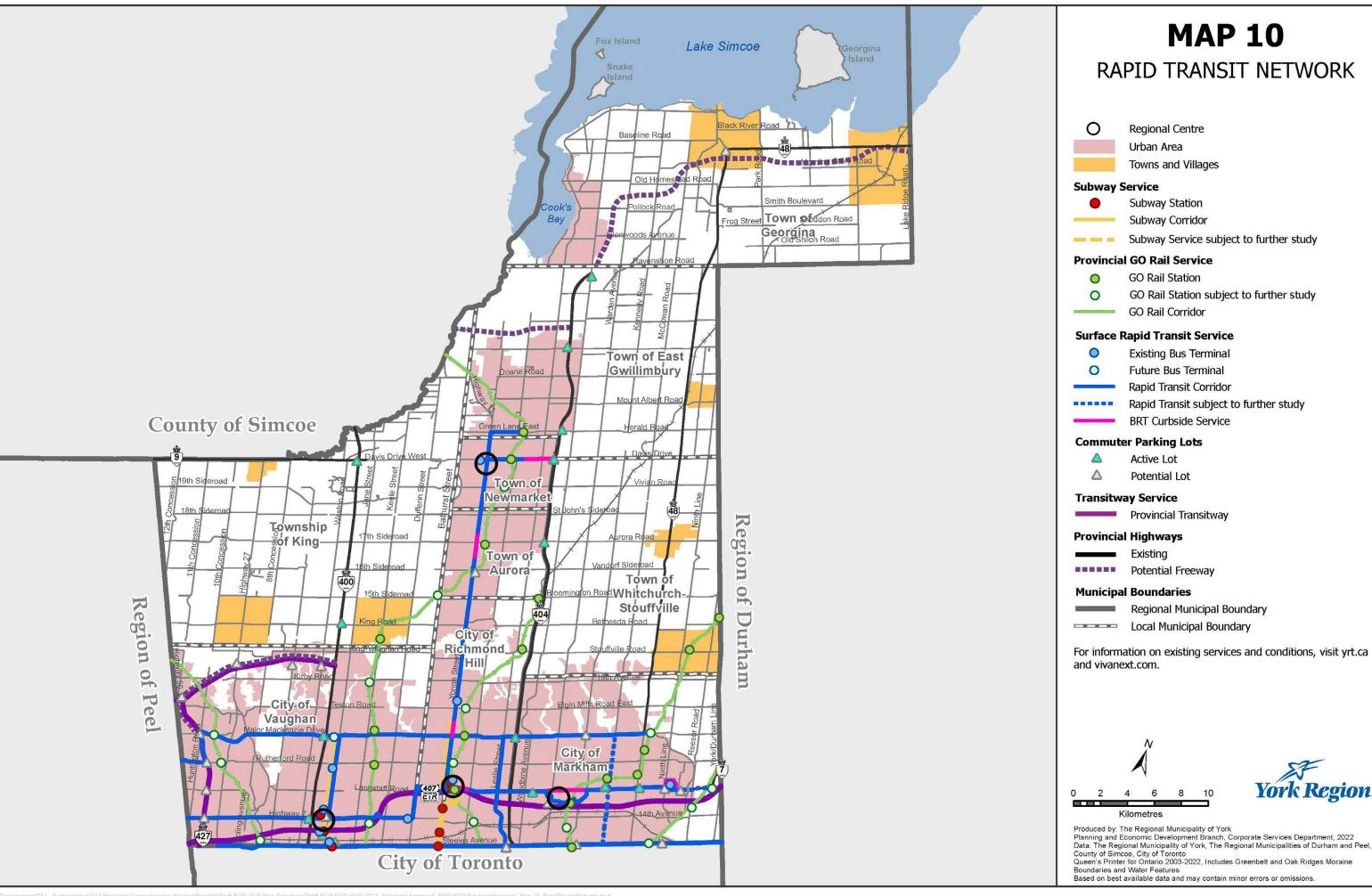
Regional Municipal Boundary

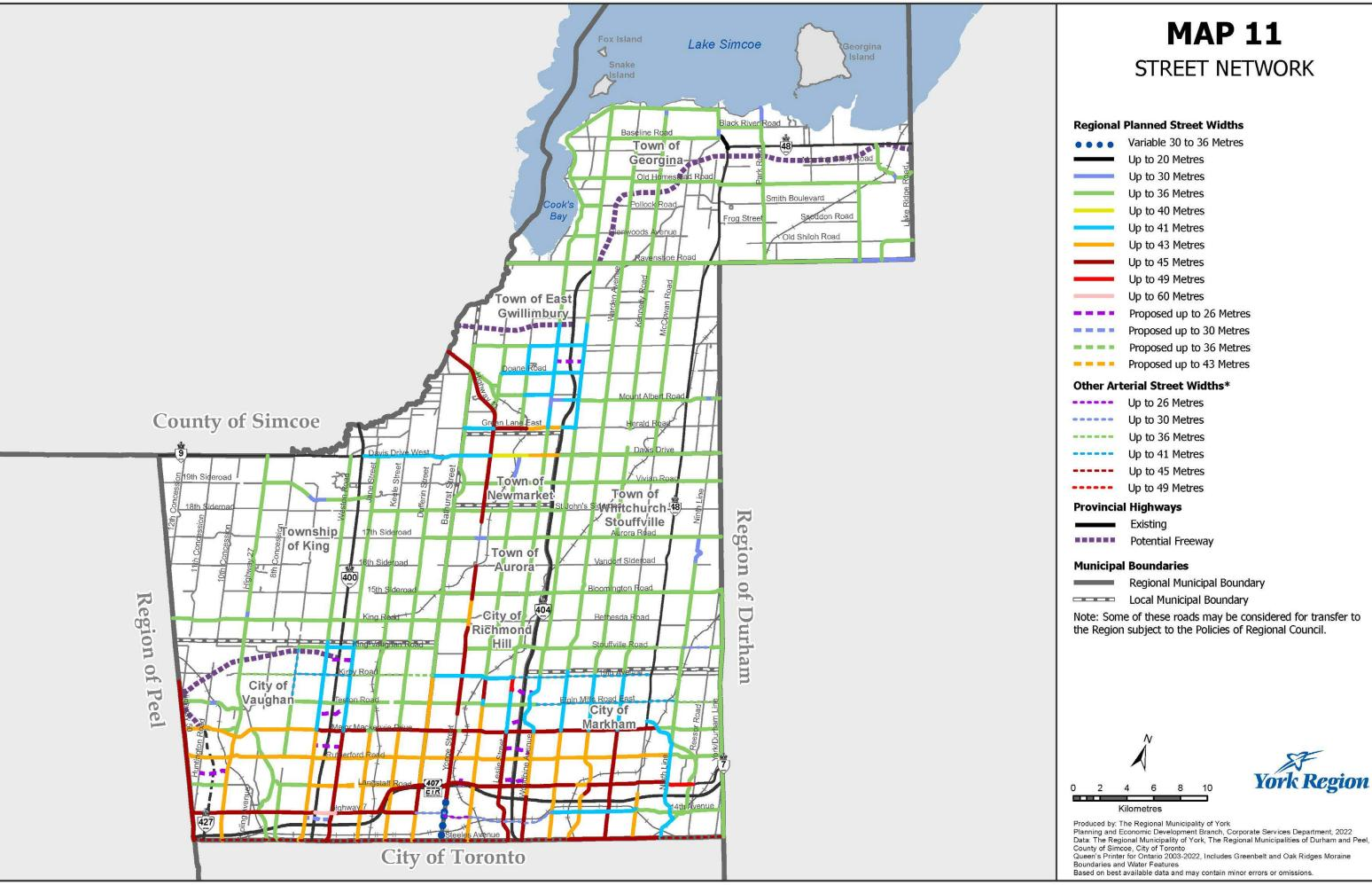
Local Municipal Boundary

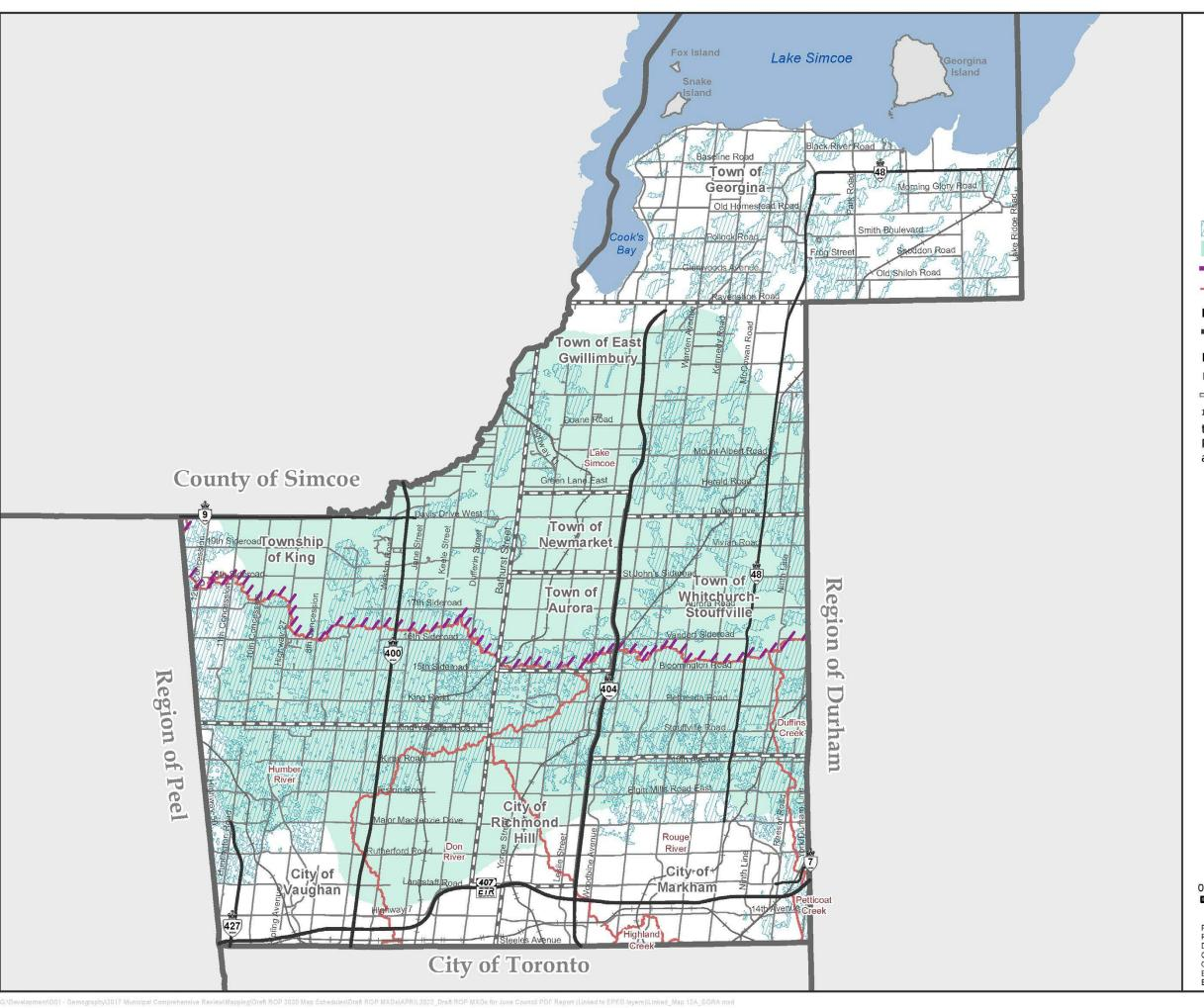




Produced by: The Regional Municipality of York
Planning and Economic Development Branch, Corporate Services Department, 2022
Data: The Regional Municipality of York, The Regional Municipalities of Durham and Peel,
County of Simcoe, City of Toronto
Queen's Printer for Ontario 2003-2022, Includes Greenbelt and Oak Ridges Moraine
Boundaries and Water Features
Based on best available data and may contain minor errors or omissions.

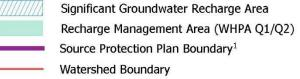






MAP 12A

SIGNIFICANT GROUNDWATER **RECHARGE AREAS AND RECHARGE MANAGEMENT AREAS**



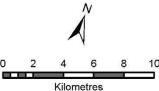
Provincial Highways

Existing

Municipal Boundaries

Regional Municipal Boundary Local Municipal Boundary

¹Area north of Source Protection Plan boundary is subject to the South Georgian Bay Lake Simcoe Source Protection Plan and area to south is subject to the Credit Valley, Toronto and Region & Central Lake Ontario Source Protection Plan

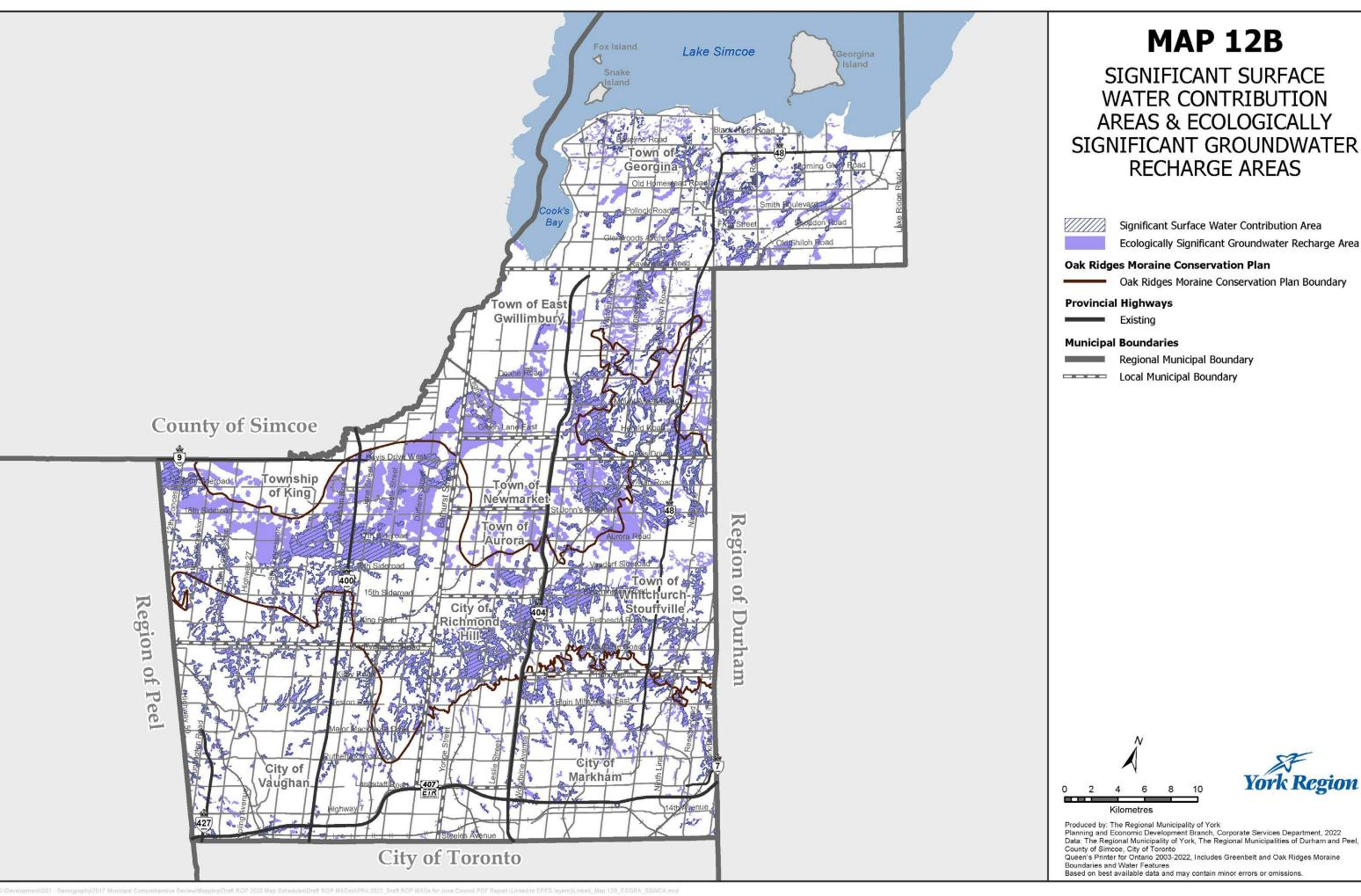




Produced by: The Regional Municipality of York

Planning and Economic Development Branch, Corporate Services Department, 2022
Data: The Regional Municipality of York, The Regional Municipalities of Durham and Peel, County of Simoce, City of Toronto
Queen's Printer for Ontario 2003-2022, Includes Greenbelt and Oak Ridges Moraine

Boundaries and Water Features



WATER CONTRIBUTION **AREAS & ECOLOGICALLY** SIGNIFICANT GROUNDWATER

Oak Ridges Moraine Conservation Plan Boundary



