


### LAND ACKNOWLEDGMENT

"We acknowledge York Region is located on the traditional territory of many Indigenous peoples such as the Anishinaabe, Haudenosaunee, Huron-Wendat and Métis peoples and the treaty territories of the Huadenosaunee, the Williams Treaties First Nations, and the Mississaugas of the Credit First Nation.

York Region falls under the Nanfan Treaty with the Haudenosaunee, Treaty 13 with the Mississaugas of the Credit First Nation, and the Williams Treaties with the Chippewas of Beausoleil, Georgina Island and Rama First Nations and the Mississaugas of Alderville, Curve Lake, Hiawatha and Scugog Island First Nations.

There are also other land claims and treaty rights involving portions of York Region that have not been resolved. The Chippewas of Georgina Island First Nation is the closest First Nation community to York Region. We thank these and other Indigenous peoples for sharing their land with us."



### ENGAGEMENT GUIDELINES



**Video OFF** 



**Muted** 



Question and answer chat box



**Closed captions** 

**VISIT US AT:** york.ca/TMP


### **MEETING OVERVIEW**

1. Presentation on the draft 2022 TMP

2. We listened and we are taking action

3. Question and answer session

4. What's next?



### MEETING PURPOSE



### WELCOME AND MEET THE TEAM



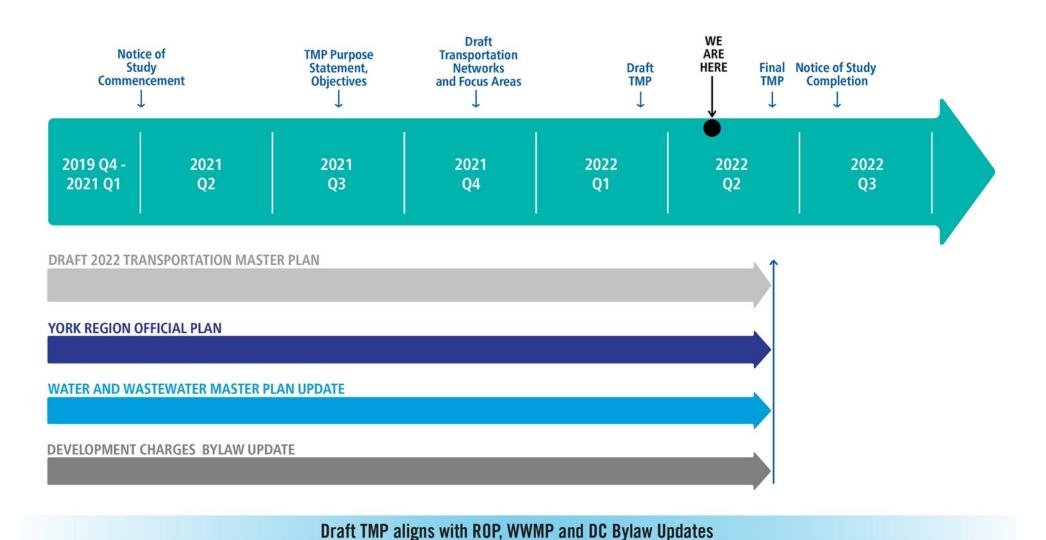
# PRESENTATION ON THE DRAFT 2022 TRANSPORTATION MASTER PLAN

### TMP PROJECT OVERVIEW

- Provides a long-term vision for transportation in York Region
- Forecasts future travel demand based on planned population and employment growth to 2051
- Identifies focus areas for further study and network needs for the next 30 years
- Does not provide details about the timing of specific projects



### TMP PROJECT SCHEDULE



-h----


Please note that this timeline is subject to change

### PROCESS FOR DELIVERING THE TMP

1. Discover
January to July 2021



**2. Explore**July to December 2021



**WE ARE HERE** 

**3. Reveal**January to June 2022



### SUMMARY OF PUBLIC ENGAGEMENT





#### TMP Webpage



Three Virtual PIC's

#### Consultation and Engagement

- Regional Council
- Local municipalities
  - Stakeholders
  - First Nations
- Community organizations

### NOTICE OF VIRTUAL PUBLIC INFORMATION CENTRE

#### 2022 TRANSPORTATION MASTER PLAN UPDATE

#### IOIN IIS

The Transportation Master Plan (TMP) is the long-term vision for transportation in York Region and will be shared at a virtual Public information Centre on Thursday, April 21, 2022. The presentation will include community feedback received to date and the following five focus areas in the draft TMP:

- · Safety for all travellers
- · Reduce car travel, especially during rush hours
- Transportation equity and inclusion
- Fiscal and environmental sustainability
- Role and function of Regional corridors

You're invited to attend the third virtual Public Information Centre

Date: Thursday, April 21, 2022 Time: 7:30 p.m. to 8:30 p.m.

Format: Zoom meeting

#### REGISTER TODAY

To register, join the meeting or for more information, visit york.ca/TMP
The Regional Municipality of York is updating its Transportation
Master Plan through Approach #1 of the Municipal Class
Environmental Assessment master planning process.

An accessible version of this notice is available upon request. This notice was issued on Thursday, April 14, 2022.

Wayne Emmerson

York Region Chairman and CEO

Personal information submitted (name, address and phone number) is collected, maintained and disclosed under the authority of the Environmental Assessa Act and the Manicipal Freedom of Information and Protection of Privacy Act for transparency and consultation purposes. The personal information you submiscence part of a public record that is available to the general public, fueless ow present your personal information requires confidential.

#### transparency and consustation purposes, time personal information you sucrets will York Region York Region

#### TMP communications












Social media

### WE LISTENED AND WE ARE TAKING ACTION

### WHAT WE HEARD THROUGH THE DISCOVER PHASE













### FRAMEWORK FOR THE DRAFT TMP

PURPOSE STATEMENT

GUIDING PRINCIPLES

**OBJECTIVES** 

**FOCUS AREAS** 

**INITIATIVES / ACTIONS** 

#### **Purpose Statement**



Plan, build, operate and maintain a connected transportation network for all travellers that is safe, reliable, future ready, sustainable and balances the needs of the unique communities we serve.

### FRAMEWORK FOR THE DRAFT TMP

### **Guiding Principles**

- Safety
- Inclusive and equitable
- Protect the environment
- Affordable today and tomorrow
- Balance the needs of communities/ commuters
- Future-ready

### **Objectives**

- Make the best use of infrastructure and services
- Encourage all types of travel
- Provide a resilient and adaptable transportation network
- Enhance partnerships
- Actively engage and share information
- Align project costs



### WHAT WE HEARD THROUGH THE EXPLORE PHASE



Provide travel options







Enhance active transportation







### FINANCIAL CONSIDERATIONS

- The draft 2022 TMP aligns with the Region's Fiscal Strategy
- The estimated costs of networks and programs recommended in the update are:
  - \$12.5 billion for transit
  - \$6.8 billion for roads
  - \$500 million for exclusive active transportation projects
- The TMP informs the new Development Charge Bylaw that funds new growth projects
- Additional projects would be funded through property taxes, grants, subsidies and cost-sharing opportunities with third parties



### TRANSPORTATION NETWORKS AND FOCUS AREAS



york.ca/TMP | transportation@york.ca

# QUESTION AND ANSWER SESSION

### WHAT'S NEXT?




- Draft TMP and materials from tonight's public information centre on york.ca/TMP
- Interactive Mapping Tool open until April 29, 2022
- Report to Regional Council for approval in June 2022
- All updates posted to TMP webpage

transportation@york.ca york.ca/TMP

### **CLOSING REMARKS**

- Building on what we've heard from our partners, stakeholders and the public
- Designed to meet the needs of all travellers
- Draft TMP, including maps and focus areas, has been shared
- Thank you for your feedback on PIC #3



## THANK YOU FOR YOUR PARTICIPATION!

