# APPENDIX 2

#### YORK REGION MAJOR TRANSIT STATION AREAS (MTSAs)

PMTSA: PROTECTED MAJOR TRANSIT STATION AREAS

| MTSA ID  | STATION NAME                  | MUNICIPALITY     | PROPOSED MINIMUM DENSITY TARGET |
|----------|-------------------------------|------------------|---------------------------------|
| PMTSA 1  | Aurora GO Station             | Aurora           | 150 PEOPLE and JOBS/HA          |
| PMTSA 2  | East Gwillimbury GO Station   | East Gwillimbury | 200 PEOPLE and JOBS/HA          |
| PMTSA 3  | Green Lane BRT Station        | East Gwillimbury | 160 PEOPLE and JOBS/HA          |
| PMTSA 4  | King City GO Station          | King             | 80 PEOPLE and JOBS/HA           |
| PMTSA 5  | Allstate Parkway BRT Station  | Markham          | 160 PEOPLE and JOBS/HA          |
| PMTSA 6  | Andre De Grasse BRT Station   | Markham          | 300 PEOPLE and JOBS/HA          |
| PMTSA 7  | Cedarland BRT Station         | Markham          | 300 PEOPLE and JOBS/HA          |
| PMTSA 8  | Chalmers BRT Station          | Markham          | 200 PEOPLE and JOBS/HA          |
| PMTSA 9  | Clark Subway Station          | Markham          | 250 PEOPLE and JOBS/HA          |
| PMTSA 10 | Cornell BRT Station           | Markham          | 200 PEOPLE and JOBS/HA          |
| PMTSA 11 | East Beaver Creek BRT Station | Markham          | 200 PEOPLE and JOBS/HA          |
| PMTSA 12 | Enterprise BRT Station        | Markham          | 250 PEOPLE and JOBS/HA          |
| PMTSA 13 | Langstaff GO-Bridge Station   | Markham          | 400 PEOPLE and JOBS/HA          |
| PMTSA 14 | Leslie-Highway 7 BRT Station  | Markham          | 200 PEOPLE and JOBS/HA          |
| PMTSA 15 | McCowan BRT Station           | Markham          | 200 PEOPLE and JOBS/HA          |
| PMTSA 16 | Milliken GO Station           | Markham          | 250 PEOPLE and JOBS/HA          |
| PMTSA 17 | Montgomery BRT Station        | Markham          | 200 PEOPLE and JOBS/HA          |
| PMTSA 18 | Mount Joy GO Station          | Markham          | 200 PEOPLE and JOBS/HA          |
| PMTSA 19 | Royal Orchard Subway Station  | Markham          | 250 PEOPLE and JOBS/HA          |
| PMTSA 20 | Steeles Subway Station        | Markham          | 300 PEOPLE and JOBS/HA          |
| PMTSA 21 | Town Centre BRT Station       | Markham          | 200 PEOPLE and JOBS/HA          |
| PMTSA 22 | Unionville GO Station         | Markham          | 300 PEOPLE and JOBS/HA          |
| PMTSA 23 | Valleymede BRT Station        | Markham          | 250 PEOPLE and JOBS/HA          |
| PMTSA 24 | Warden BRT Station            | Markham          | 300 PEOPLE and JOBS/HA          |
| PMTSA 25 | West Beaver Creek BRT Station | Markham          | 250 PEOPLE and JOBS/HA          |
| PMTSA 26 | Woodbine BRT Station          | Markham          | 160 PEOPLE and JOBS/HA          |
| PMTSA 27 | Bonshaw BRT Station           | Newmarket        | 160 PEOPLE and JOBS/HA          |
| PMTSA 28 | Eagle BRT Station             | Newmarket        | 200 PEOPLE and JOBS/HA          |
| PMTSA 29 | Highway 404 BRT Station       | Newmarket        | 160 PEOPLE and JOBS/HA          |
| PTMSA 30 | Huron Heights BRT Station     | Newmarket        | 160 PEOPLE and JOBS/HA          |



# APPENDIX 2

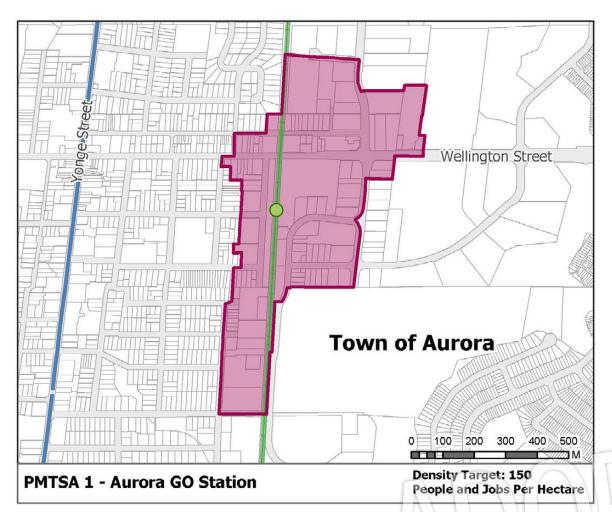
| PMTSA 31 | Leslie-Davis BRT Station            | Newmarket     | 160 PEOPLE and JOBS/HA |
|----------|-------------------------------------|---------------|------------------------|
| PMTSA 32 | Longford BRT Station                | Newmarket     | 200 PEOPLE and JOBS/HA |
| PMTSA 33 | Main BRT Station                    | Newmarket     | 160 PEOPLE and JOBS/HA |
| PMTSA 34 | Mulock BRT Station                  | Newmarket     | 160 PEOPLE and JOBS/HA |
| MTSA 35  | Mulock GO Station†                  | Newmarket     | 150 PEOPLE and JOBS/HA |
| PMTSA 36 | Savage-Sawmill BRT Station          | Newmarket     | 160 PEOPLE and JOBS/HA |
| PMTSA 37 | Southlake BRT Station               | Newmarket     | 200 PEOPLE and JOBS/HA |
| PMTSA 38 | Yonge-Davis BRT Station             | Newmarket     | 250 PEOPLE and JOBS/HA |
| PMTSA 39 | 16th-Carrville BRT Station          | Richmond Hill | 300 PEOPLE and JOBS/HA |
| PMTSA 40 | 19th-Gamble BRT Station             | Richmond Hill | 160 PEOPLE and JOBS/HA |
| PMTSA 41 | Bantry-Scott BRT Station            | Richmond Hill | 200 PEOPLE and JOBS/HA |
| PTMSA 42 | Bathurst-Highway 7 BRT Station      | Richmond Hill | 160 PEOPLE and JOBS/HA |
| PMTSA 43 | Bayview BRT Station                 | Richmond Hill | 160 PEOPLE and JOBS/HA |
| PMTSA 44 | Bernard BRT Station                 | Richmond Hill | 200 PEOPLE and JOBS/HA |
| PMTSA 8  | Chalmers BRT Station                | Richmond Hill | 200 PEOPLE and JOBS/HA |
| PMTSA 45 | Crosby BRT Station                  | Richmond Hill | 160 PEOPLE and JOBS/HA |
| PMTSA 11 | East Beaver Creek BRT Station       | Richmond Hill | 200 PEOPLE and JOBS/HA |
| PMTSA 46 | Elgin Mills BRT Station             | Richmond Hill | 160 PEOPLE and JOBS/HA |
| MTSA 47  | Gormley GO Station†                 | Richmond Hill | 50 PEOPLE and JOBS/HA  |
| PMTSA 14 | Leslie-Highway 7 BRT Station        | Richmond Hill | 200 PEOPLE and JOBS/HA |
| PMTSA 48 | Major Mackenzie BRT Station         | Richmond Hill | 160 PEOPLE and JOBS/HA |
| PMTSA 49 | Richmond Hill Centre Subway Station | Richmond Hill | 400 PEOPLE and JOBS/HA |
| PMTSA 50 | Richmond Hill GO Station            | Richmond Hill | 150 PEOPLE and JOBS/HA |
| PMTSA 23 | Valleymede BRT Station              | Richmond Hill | 250 PEOPLE and JOBS/HA |
| PMTSA 51 | Weldrick BRT Station                | Richmond Hill | 200 PEOPLE and JOBS/HA |
| PMTSA 25 | West Beaver Creek BRT Station       | Richmond Hill | 160 PEOPLE and JOBS/HA |
| PMTSA 52 | Anslsey Grove BRT Station           | Vaughan       | 200 PEOPLE and JOBS/HA |
| PMTSA 53 | Atkinson BRT Station                | Vaughan       | 160 PEOPLE and JOBS/HA |
| PMTSA 9  | Clark Subway Station                | Vaughan       | 250 PEOPLE and JOBS/HA |
| PMTSA 54 | Commerce BRT Station                | Vaughan       | 350 PEOPLE and JOBS/HA |
| PMTSA 55 | Concord Station BRT Station         | Vaughan       | 160 PEOPLE and JOBS/HA |
| PMTSA 56 | Creditstone BRT Station             | Vaughan       | 300 PEOPLE and JOBS/HA |
| PMTSA 57 | Disera-Promenade BRT Station        | Vaughan       | 200 PEOPLE and JOBS/HA |
| PMTSA 58 | Dufferin BRT Station                | Vaughan       | 160 PEOPLE and JOBS/HA |
| PMTSA 59 | Highway 407 Subway Station          | Vaughan       | 0 PEOPLE and JOBS/HA   |
| PMTSA 60 | Keele BRT Station                   | Vaughan       | 160 PEOPLE and JOBS/HA |
|          |                                     |               |                        |

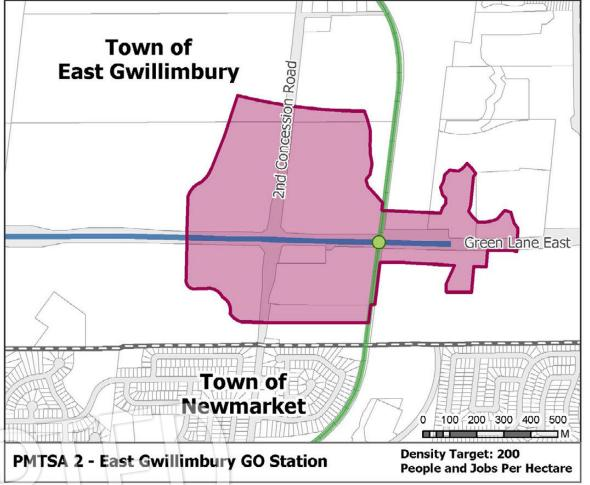
## **APPENDIX 2**

| MTSA 61  | Kirby GO Station†                          | Vaughan                | 150 PEOPLE and JOBS/HA |
|----------|--|------------------------|------------------------|
| PMTSA 62 | Maple GO Station                           | Vaughan                | 150 PEOPLE and JOBS/HA |
| PMTSA 63 | Pine Valley BRT Station                    | Vaughan                | 160 PEOPLE and JOBS/HA |
| PMTSA 64 | Pioneer Village Subway Station             | Vaughan                | 200 PEOPLE and JOBS/HA |
| PMTSA 19 | Royal Orchard Subway Station               | Vaughan                | 200 PEOPLE and JOBS/HA |
| PMTSA 65 | Rutherford GO Station                      | Vaughan                | 100 PEOPLE and JOBS/HA |
| PMTSA 20 | Steeles Subway Station                     | Vaughan                | 300 PEOPLE and JOBS/HA |
| PMTSA 66 | Taiga BRT Station                          | Vaughan                | 160 PEOPLE and JOBS/HA |
| PMTSA 67 | Vaughan Metropolitan Centre Subway Station | Vaughan                | 400 PEOPLE and JOBS/HA |
| PMTSA 68 | Weston BRT Station                         | Vaughan                | 250 PEOPLE and JOBS/HA |
| PMTSA 69 | Wigwoss-Helen BRT Station                  | Vaughan                | 160 PEOPLE and JOBS/HA |
| PMTSA 70 | Old Elm GO Station                         | Whitchurch-Stouffville | 150 PEOPLE and JOBS/HA |
| PMTSA 71 | Stouffville GO Station                     | Whitchurch-Stouffville | 150 PEOPLE and JOBS/HA |
| MTSA 72  | Langstaff BRT Station*†                    | Vaughan                | TBD PEOPLE and JOBS/HA |
| MTSA 73  | Major Mackenzie BRT Station*†              | Vaughan                | TBD PEOPLE and JOBS/HA |
| MTSA 74  | Norwood BRT Station*†                      | Vaughan                | TBD PEOPLE and JOBS/HA |
| MTSA 75  | Pennsylvania BRT Station*†                 | Vaughan                | TBD PEOPLE and JOBS/HA |
| MTSA 76  | Springside BRT Station*†                   | Vaughan                | TBD PEOPLE and JOBS/HA |
| MTSA 77  | Vaughan Mills BRT Station*†                | Vaughan                | TBD PEOPLE and JOBS/HA |
|          |  |                        |                        |

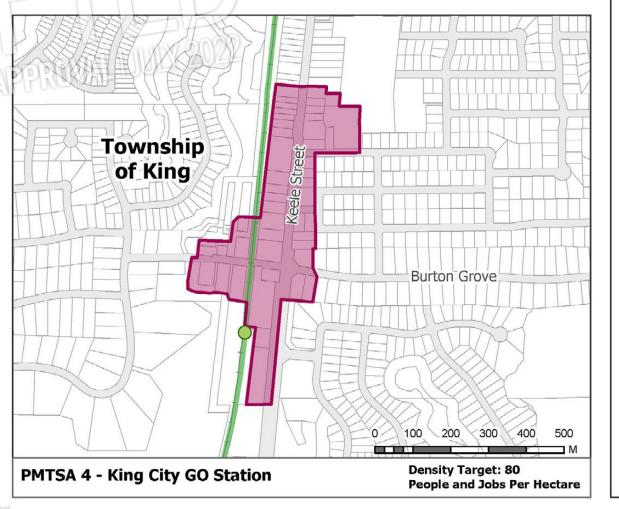
<sup>\*</sup> Jane Street MTSAs in Vaughan are preliminary delineations with minimum density targets to be determined.

<sup>†</sup> MTSAs are not protected per the *Planning Act* as locations and boundaries require finalization, further approvals and protection.





# Town of **East Gwillimbury** Green Lane West Green Lane East Town of Newmarket<sup>2</sup> 100 200 300 400 500 Density Target: 160 **PMTSA 3 - Green Lane BRT Station People and Jobs Per Hectare**



## **York Region Major Transit Station Areas**

PMTSA 1 - 4



Major Transit Station Area



Adjacent Major Transit Station Area

**Parcels** 

#### **Transit Station**



GO Rail **Bus Rapid Transit** 

GO Rail

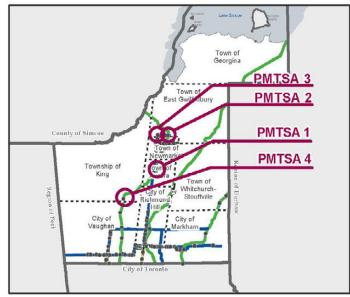
#### **Transit Corridor**



**Bus Rapid Transit** 

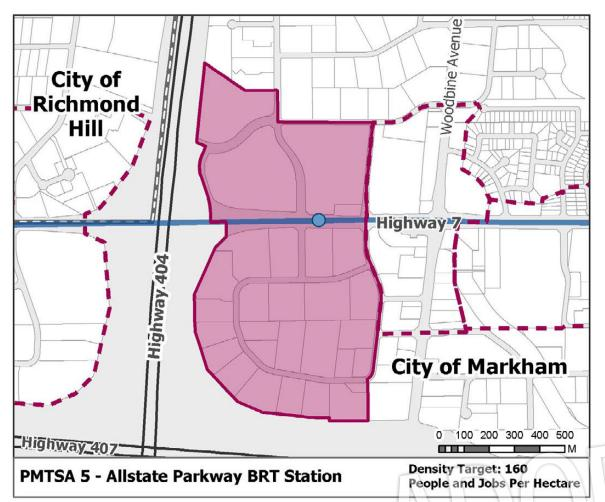
#### **Municipal Boundaries**

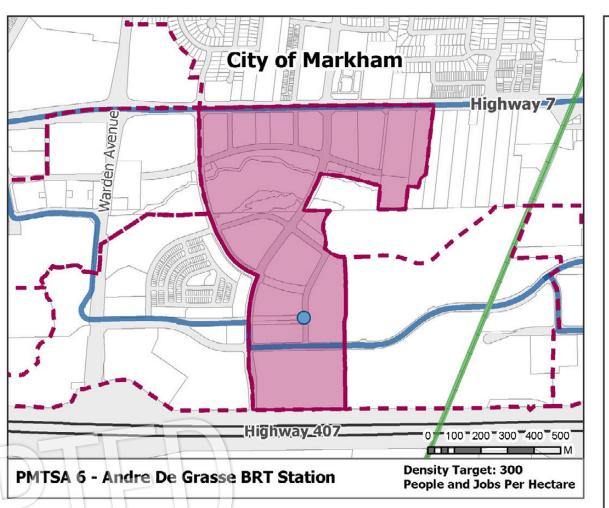
Local Municipal Boundary

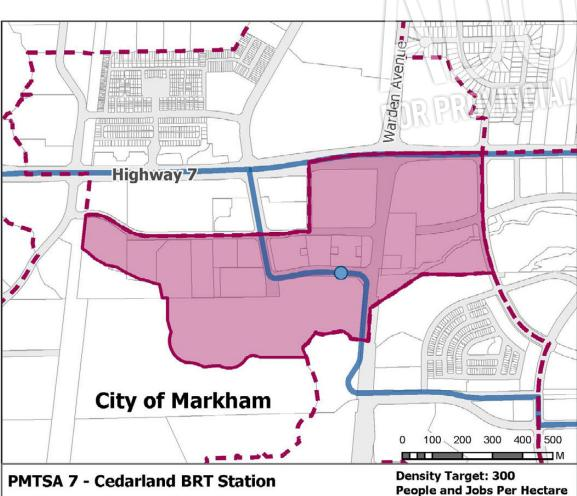


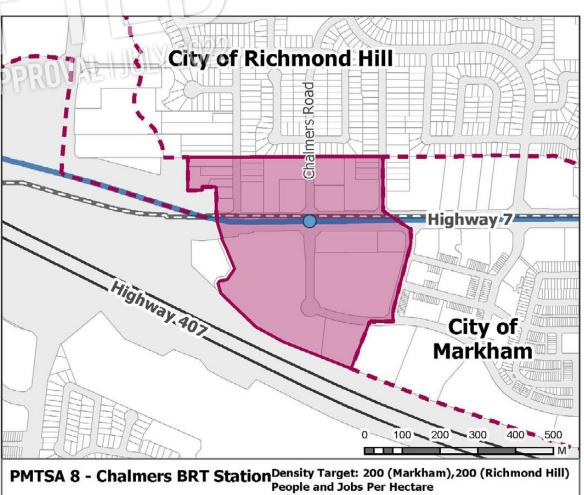












**PMTSA 5 - 8** 



Major Transit Station Area



Adjacent Major Transit Station Area



**Transit Station** 



**Bus Rapid Transit** 

#### **Transit Corridor**



GO Rail **Bus Rapid Transit** 

#### **Provincial Highways**

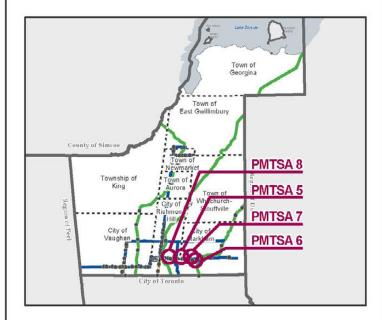


Existing

#### **Municipal Boundaries**

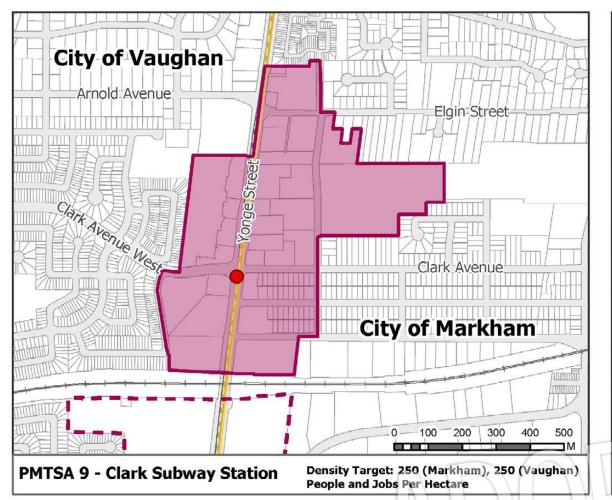


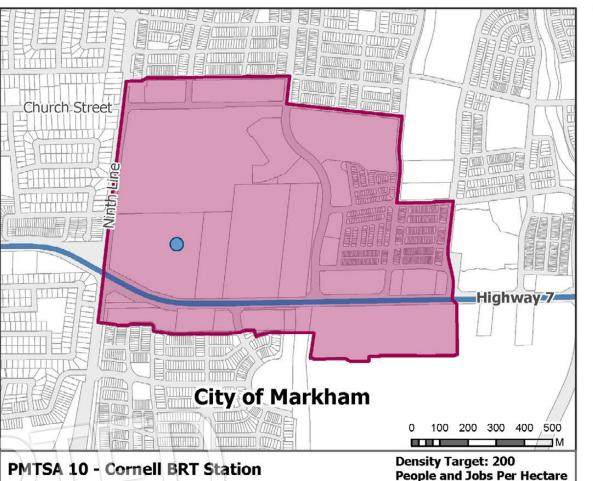
Local Municipal Boundary



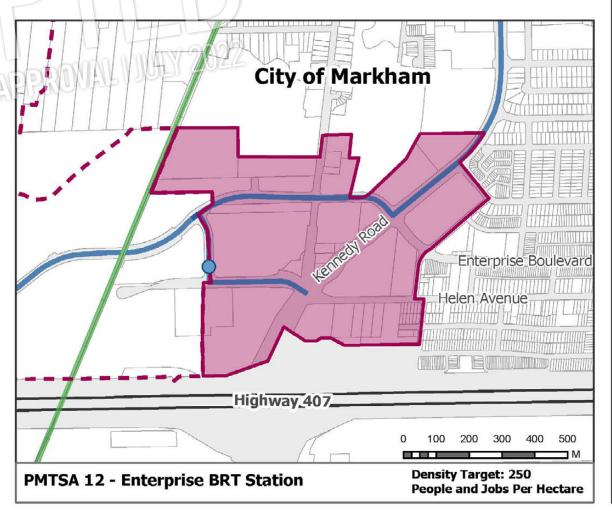








# City of Richmond Hill Highway 7 City of Markham Highway 407 PMTSA 11 - East Beaver Creek Density Target: 200 (Markham), 200 (Richmond Hill) **BRT Station** People and Jobs Per Hectare



## **York Region Major Transit Station Areas**

PMTSA 9 - 12



Major Transit Station Area



Adjacent Major Transit Station Area **Parcels** 

**Transit Station** 



Subway Station **Bus Rapid Transit** 

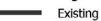
#### **Transit Corridor**



Subway GO Rail

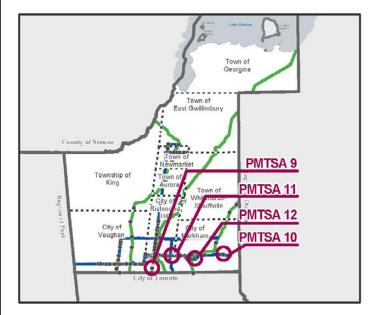
**Bus Rapid Transit** 

#### **Provincial Highways**



#### **Municipal Boundaries**

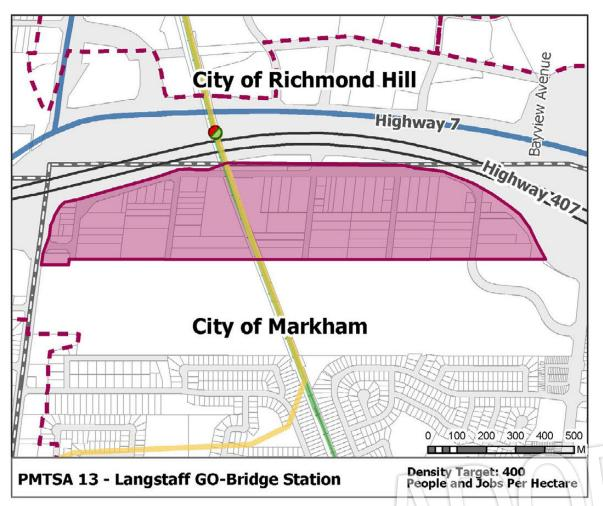
Local Municipal Boundary

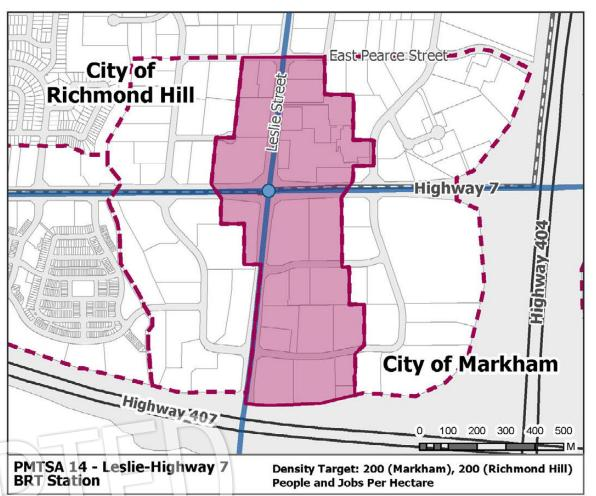


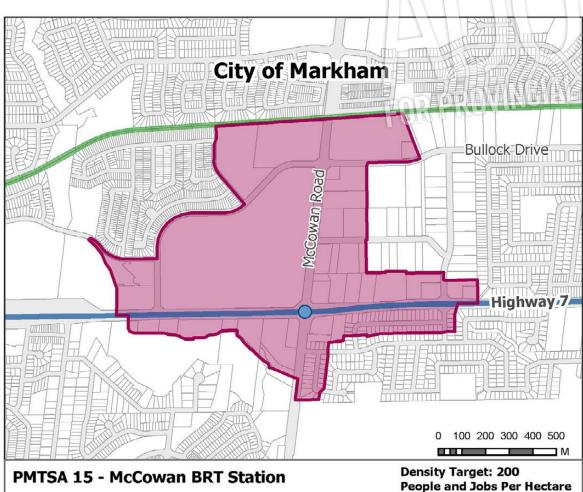


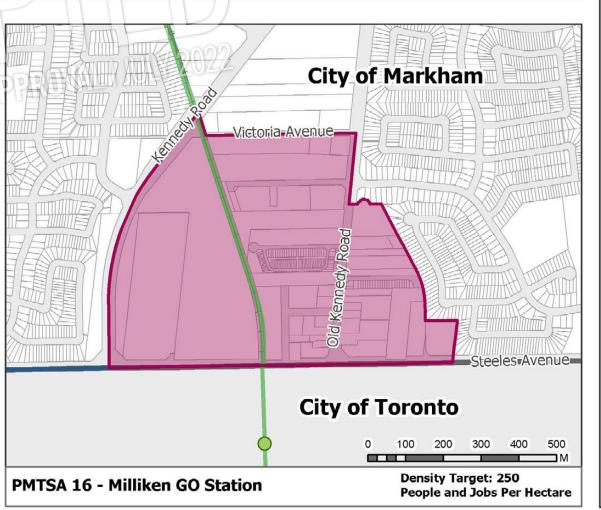


Produced by: The Regional Municipality of York
Planning and Economic Development Branch, Corporate Services Department, 2022
Data: The Regional Municipality of York, The Regional Municipalities of Durham and Peel, County of Simcoe, City of Toronto Queen's Printer for Ontario 2003-2022









PMTSA 13 - 16

Major Transit Station Area

**Parcels** 

Adjacent Major Transit Station Area

**Transit Station** 

Subway Station / GO Rail

GO Rail

Subway

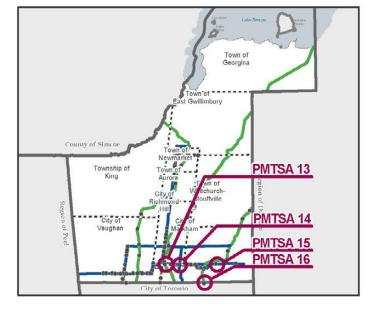
**Bus Rapid Transit** 

**Transit Corridor** 

**Bus Rapid Transit** 

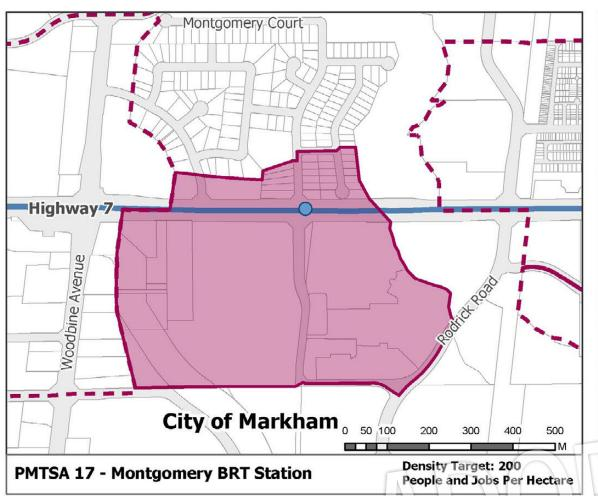
**Municipal Boundaries** 

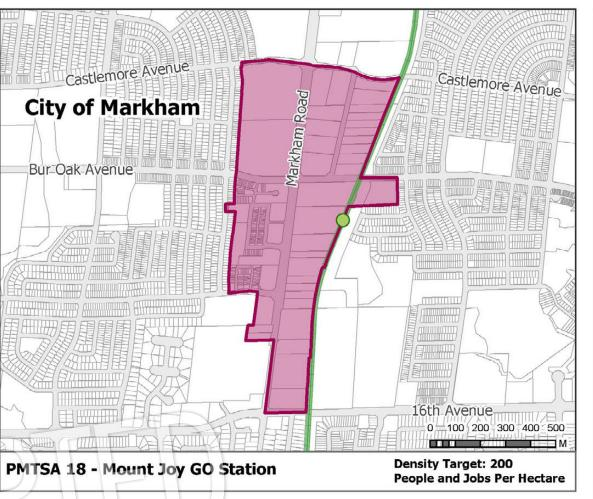
Regional Municipal Boundary Local Municipal Boundary

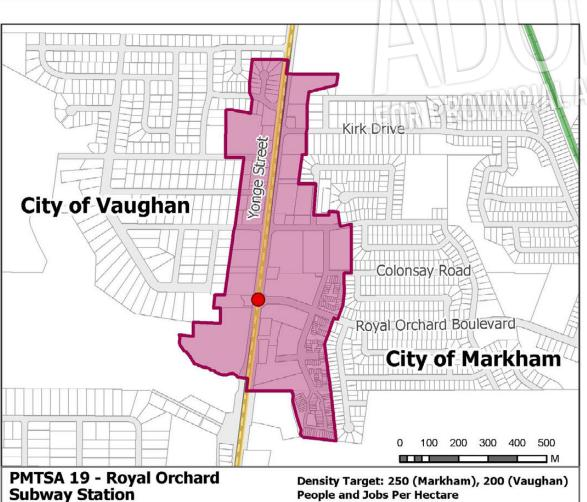


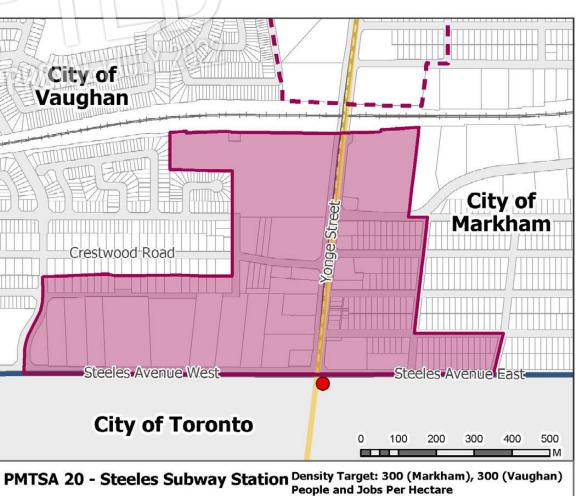












PMTSA 17 - 20



Major Transit Station Area



Adjacent Major Transit Station Area



#### **Transit Station**



Subway Station GO Rail



**Bus Rapid Transit** 

#### **Transit Corridor**



Subway GO Rail

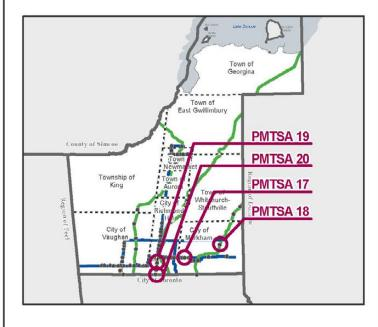
**Bus Rapid Transit** 

#### **Municipal Boundaries**



Regional Municipal Boundary

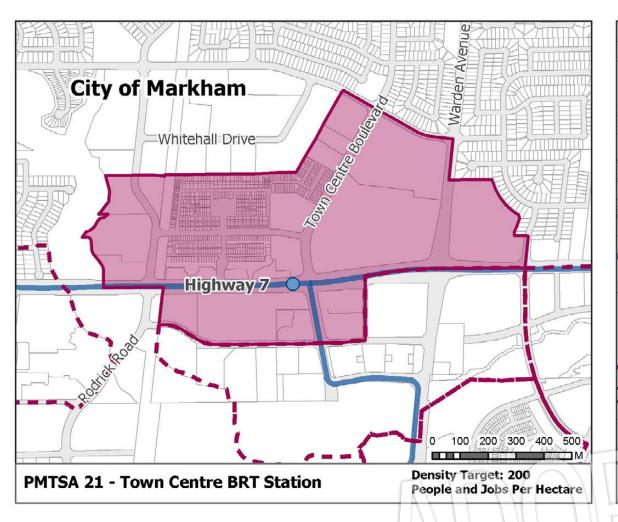


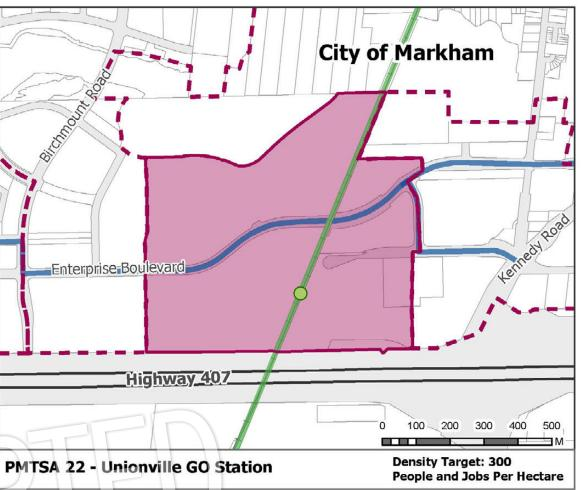




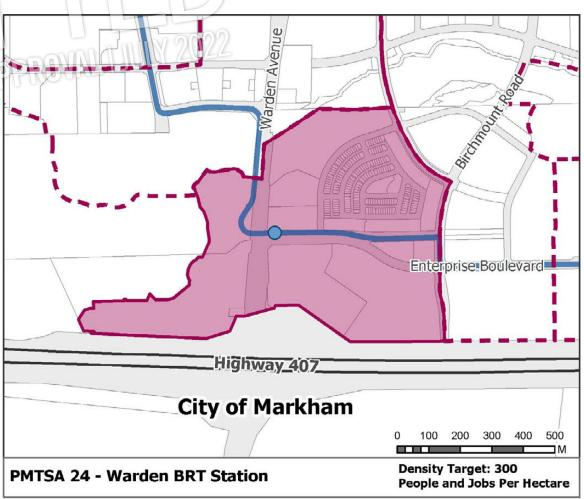


Produced by: The Regional Municipality of York
Planning and Economic Development Branch, Corporate Services Department, 2022
Data: The Regional Municipality of York, The Regional Municipalities of Durham and Peel,
County of Simcoe, City of Toronto Queen's Printer for Ontario 2003-2022





# **City of Richmond Hill** Highway 7 **City of Markham** 100 - 200 300 - 400 PMTSA 23 - Valleymede BRT Station Density Target: 250 (Markham), 250 (Richmond Hill) People and Jobs Per Hectare



## **York Region Major Transit Station Areas**

PMTSA 21 - 24



Major Transit Station Area



Adjacent Major Transit Station Area



#### **Transit Station**



GO Rail **Bus Rapid Transit** 


**Parcels** 

#### **Transit Corridor**

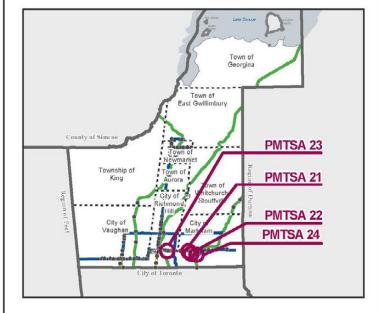


GO Rail **Bus Rapid Transit** 

#### **Municipal Boundaries**



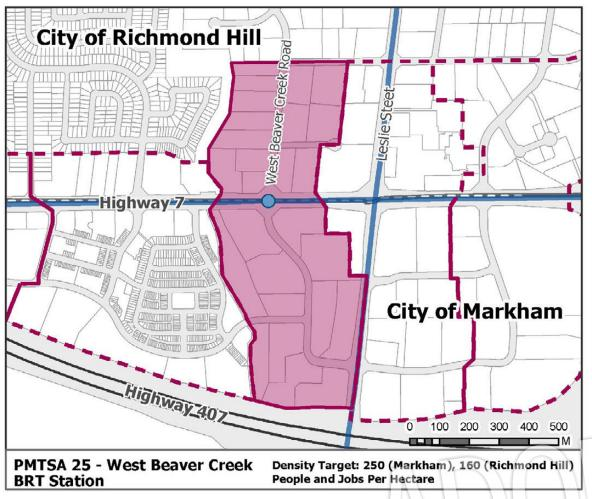
Regional Municipal Boundary

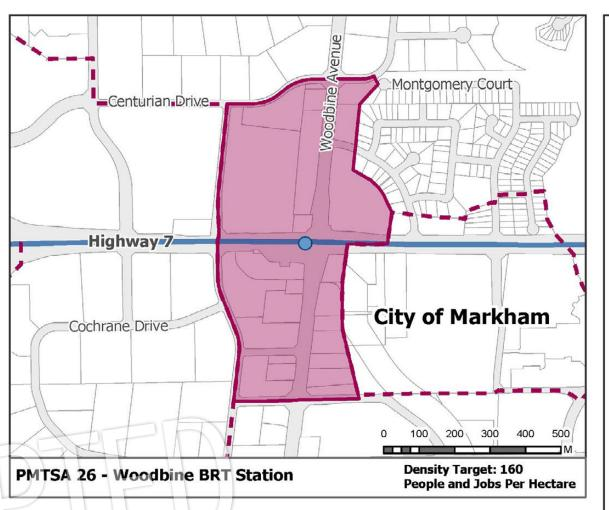




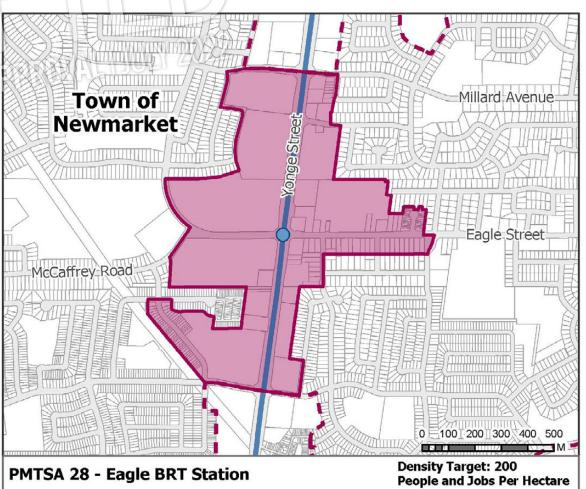


Produced by: The Regional Municipality of York
Planning and Economic Development Branch, Corporate Services Department, 2022
Data: The Regional Municipality of York, The Regional Municipalities of Durham and Peel,
County of Simcoe, City of Toronto Queen's Printer for Ontario 2003-2022





# Town of East Gwillimbury Town of Bonshaw Avenue Newmarket London Road 0 100 200 300 400 500 **Density Target: 160** PMTSA 27 - Bonshaw BRT Station **People and Jobs Per Hectare**



## **York Region Major Transit Station Areas**

PMTSA 25 - 28



Major Transit Station Area



Adjacent Major Transit Station Area Parcels

**Transit Station** 



**Bus Rapid Transit** 

#### **Transit Corridor**

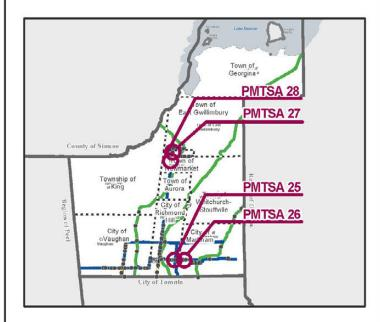
Bus Rapid Transit

#### **Provincial Highways**

Existing

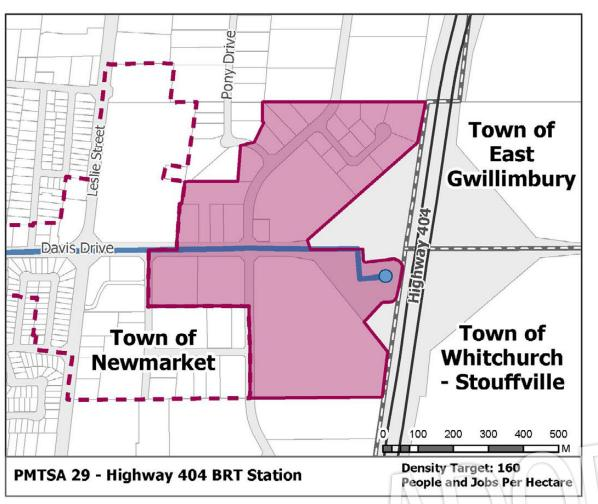
#### **Municipal Boundaries**

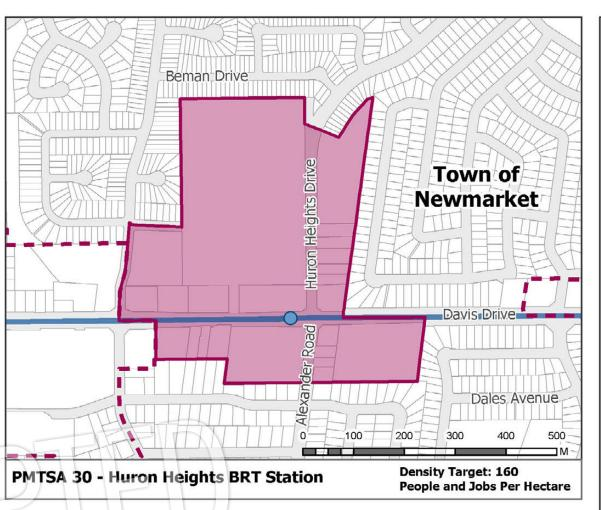
Local Municipal Boundary



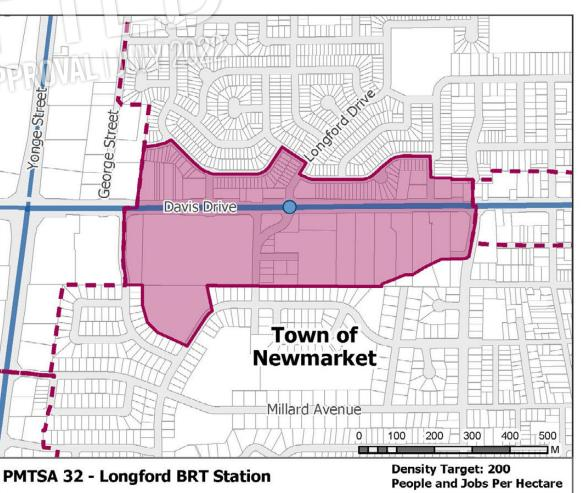








# Wayne Drive Town of Newmarket 100 200 300 400 **Density Target: 160** PMTSA 31 - Leslie-Davis BRT Station **People and Jobs Per Hectare**



## **York Region Major Transit Station Areas**

PMTSA 29 - 32



Major Transit Station Area



Adjacent Major Transit Station Area **Parcels** 



**Transit Station** 



**Bus Rapid Transit** 

#### **Transit Corridor**



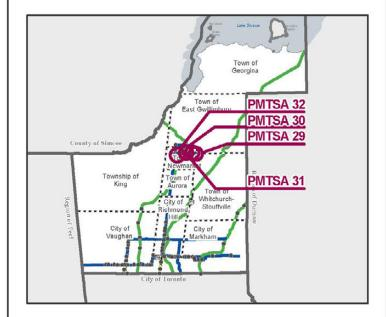
**Bus Rapid Transit** 

#### **Provincial Highways**

Existing

#### **Municipal Boundaries**

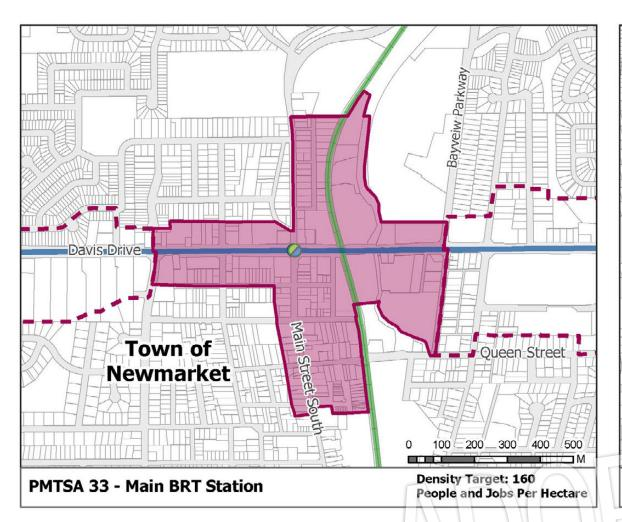
Local Municipal Boundary

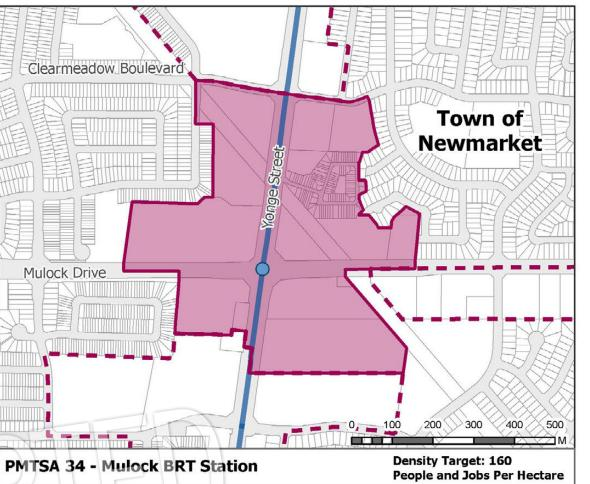


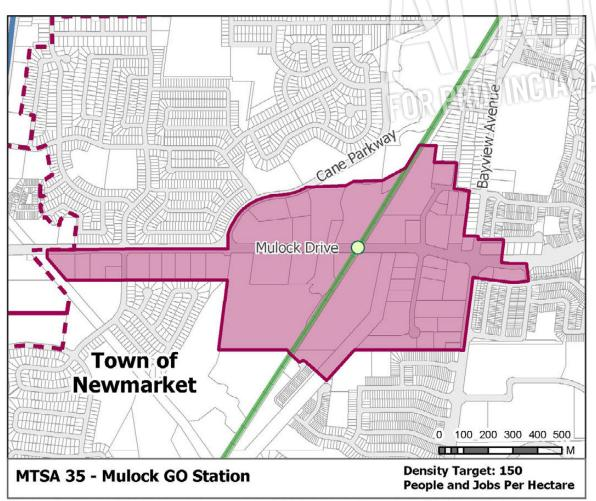


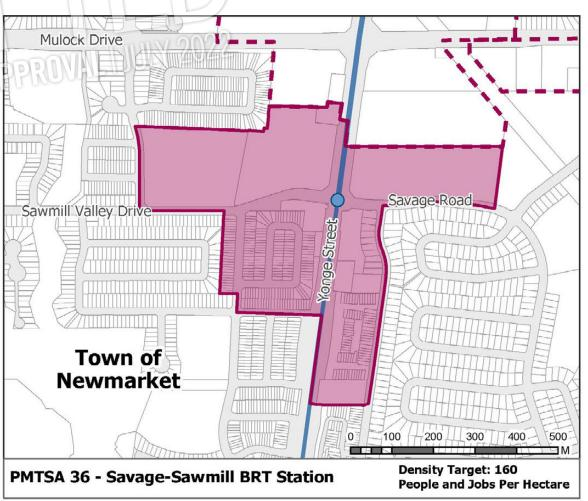


Produced by: The Regional Municipality of York
Planning and Economic Development Branch, Corporate Services Department, 2022
Data: The Regional Municipality of York, The Regional Municipalities of Durham and Peel,
County of Simcoe, City of Toronto Queen's Printer for Ontario 2003-2022









PMTSA 33, 34, 36 and MTSA 35

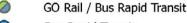


Major Transit Station Area

Adjacent Major Transit Station Area Parcels

#### Transit Station

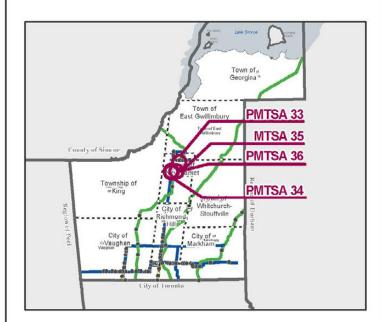
GO Rail Station subject to further study



Bus Rapid Transit

#### **Transit Corridor**

**Bus Rapid Transit** 



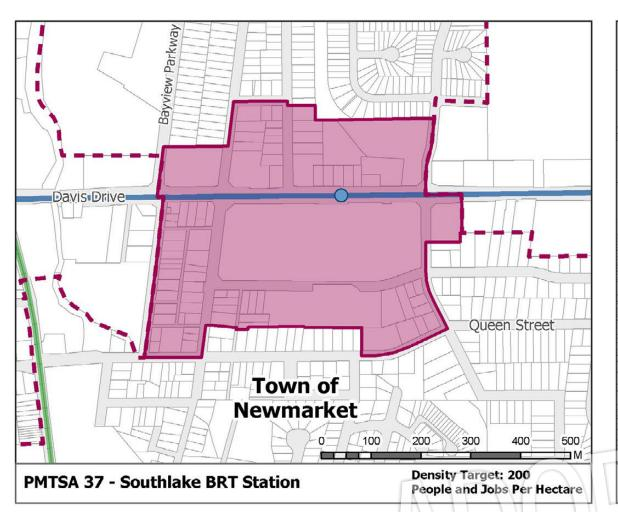


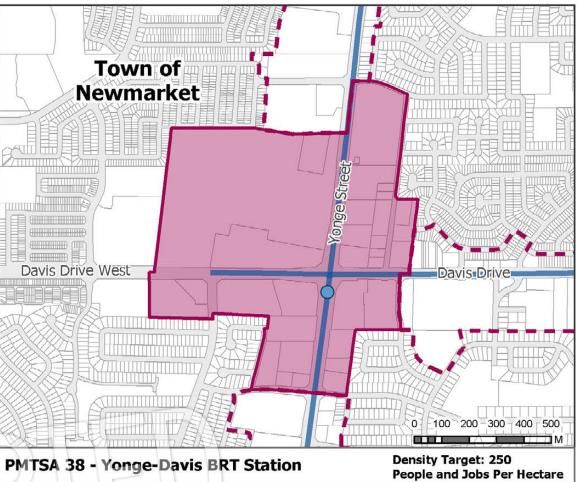


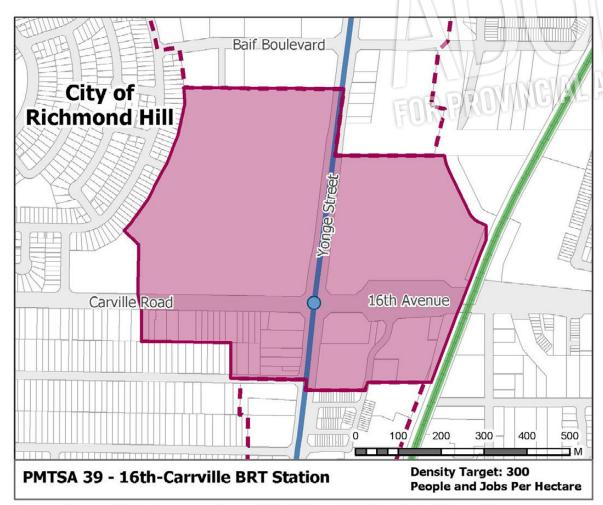
Produced by: The Regional Municipality of York
Planning and Economic Development Branch, Corporate Services Department, 2022
Data: The Regional Municipality of York, The Regional Municipalities of Durham and Peel,
County of Simcoe, City of Toronto
Queen's Printer for Ontario 2003-2022

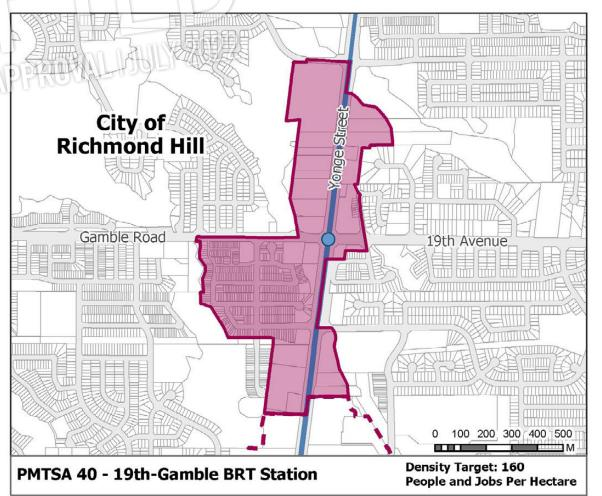
Queen's Printer for Ontario 2003-2022

Based on best available data and may contain minor errors or omissions.









PMTSA 37 - 40



Major Transit Station Area



Adjacent Major Transit Station Area Parcels



**Transit Station** 



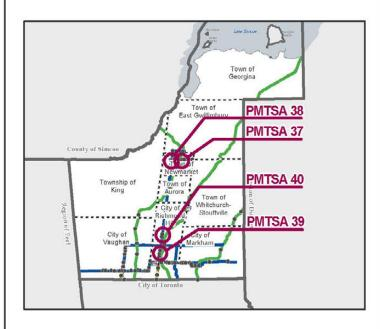
**Bus Rapid Transit** 

#### **Transit Corridor**





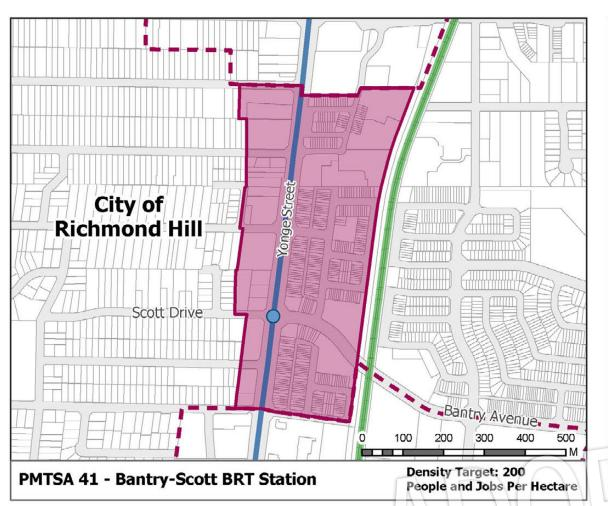
**Bus Rapid Transit** 

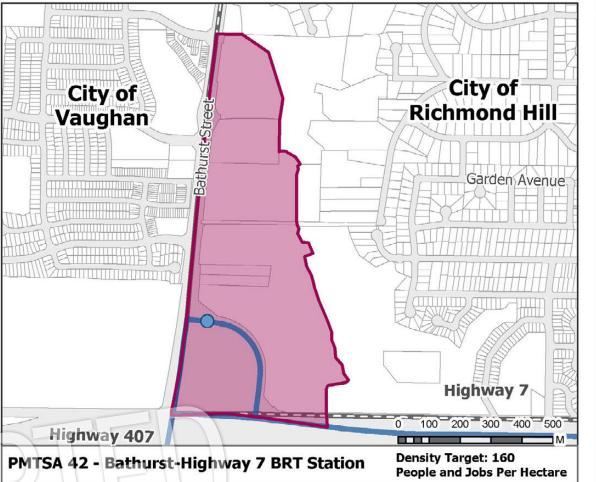




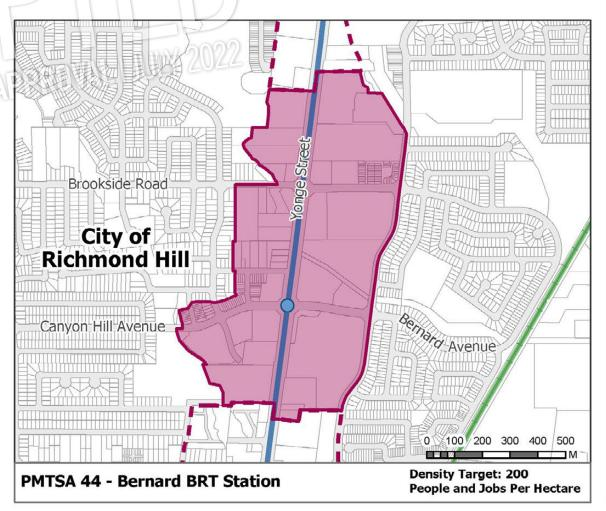


Produced by: The Regional Municipality of York
Planning and Economic Development Branch, Corporate Services Department, 2022
Data: The Regional Municipality of York, The Regional Municipalities of Durham and Peel,
County of Simcoe, City of Toronto
Queen's Printer for Ontario 2003-2022





# City of Richmond Hill Highway 7 City of **Markham** Density Target: 160 PMTSA 43 - Bayview BRT Station **People and Jobs Per Hectare**



## **York Region Major Transit Station Areas**

PMTSA 41 - 44



Major Transit Station Area



Adjacent Major Transit Station Area



#### **Transit Station**



**Bus Rapid Transit** 

#### **Transit Corridor**



**Bus Rapid Transit** 

#### Provincial Highways

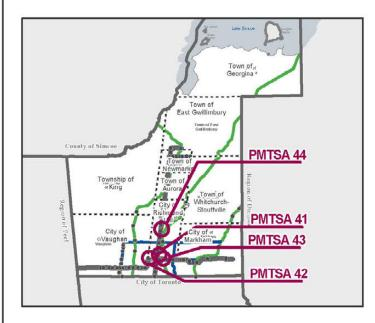


Existing

#### **Municipal Boundaries**



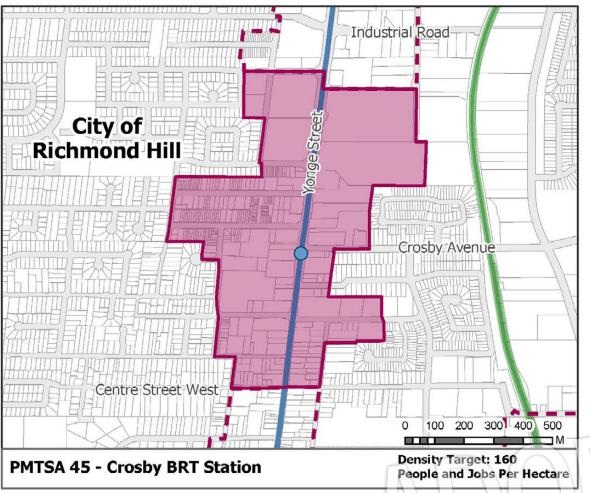
Local Municipal Boundary

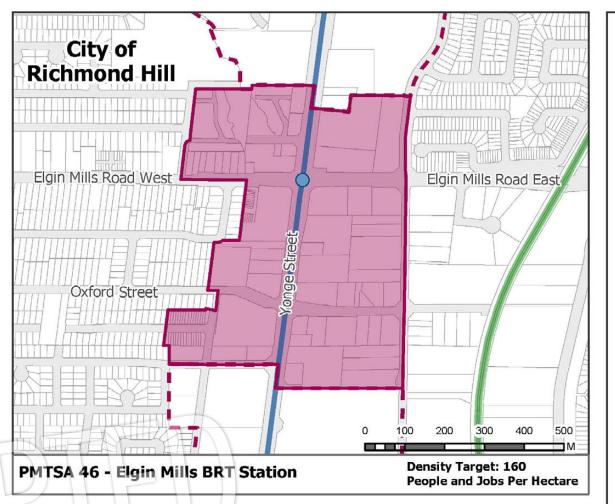




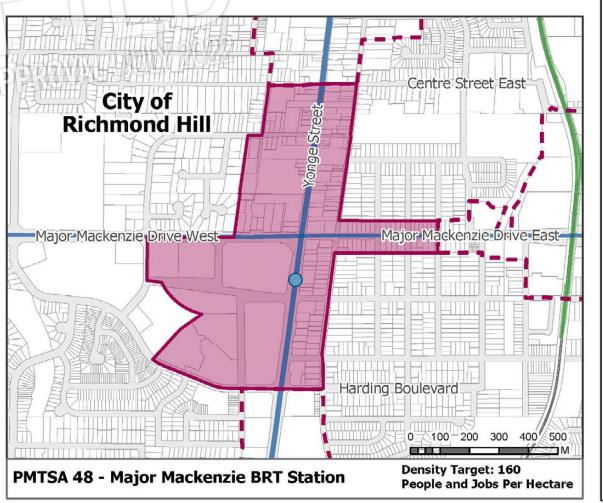


Produced by: The Regional Municipality of York
Planning and Economic Development Branch, Corporate Services Department, 2022
Data: The Regional Municipality of York, The Regional Municipalities of Durham and Peel,
County of Simcoe, City of Toronto Queen's Printer for Ontario 2003-2022





# Stouffville, Road Town of City of Whitchurch-**Richmond Hill** Stouffville 100 200 300 400 500 **Density Target: 50** MTSA 47 - Gormley GO Station **People and Jobs Per Hectare**



## **York Region Major Transit Station Areas**

PMTSA 45, 46, 48 and MTSA 47



Major Transit Station Area



Adjacent Major Transit Station Area

#### **Transit Station**



GO Rail **Bus Rapid Transit** 

**Parcels** 

#### **Transit Corridor**



GO Rail

**Bus Rapid Transit** 

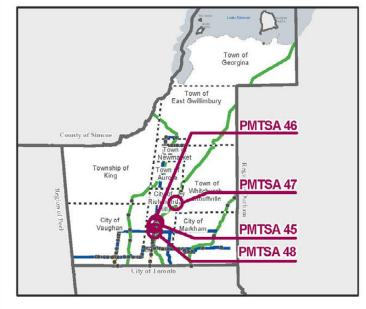
#### **Provincial Highways**

**Municipal Boundaries** 



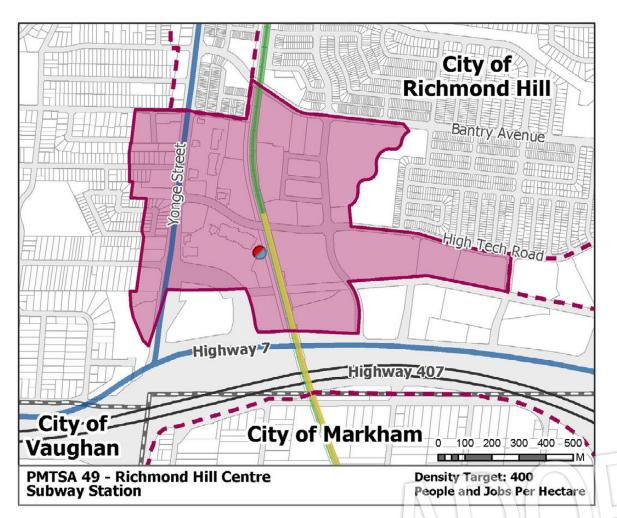
Existing

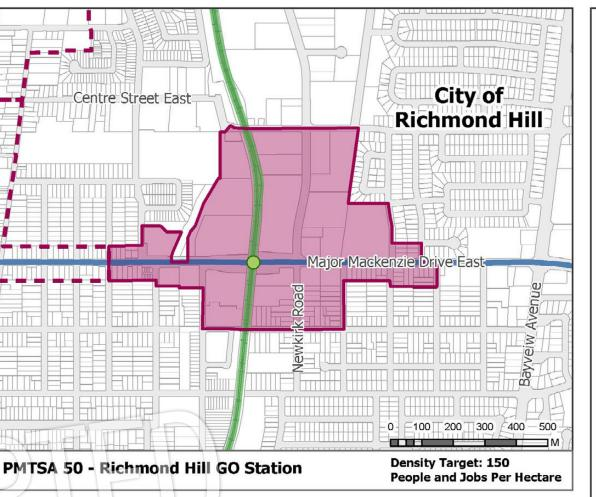
Local Municipal Boundary



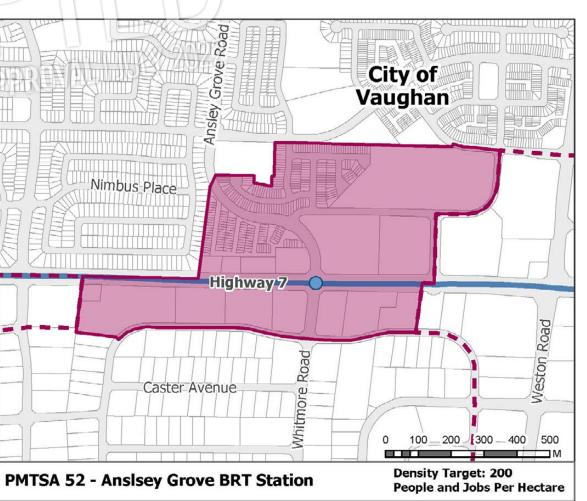








# May Avenue Weldrick Road East City of **Richmond Hill** Weldrick Road West 100 200 300 400 500 **Density Target: 200 PMTSA 51 - Weldrick BRT Station People and Jobs Per Hectare**



## **York Region Major Transit Station Areas**

PMTSA 49 - 52



Major Transit Station Area



Adjacent Major Transit Station Area



#### **Transit Station**



Subway Station / Bus Rapid Transit



GO Rail

Parcels

**Bus Rapid Transit** 

#### **Transit Corridor**



Subway

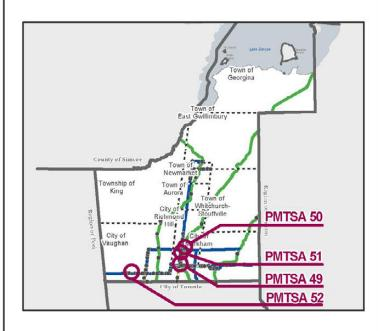
GO Rail

**Bus Rapid Transit** 

#### **Municipal Boundaries**



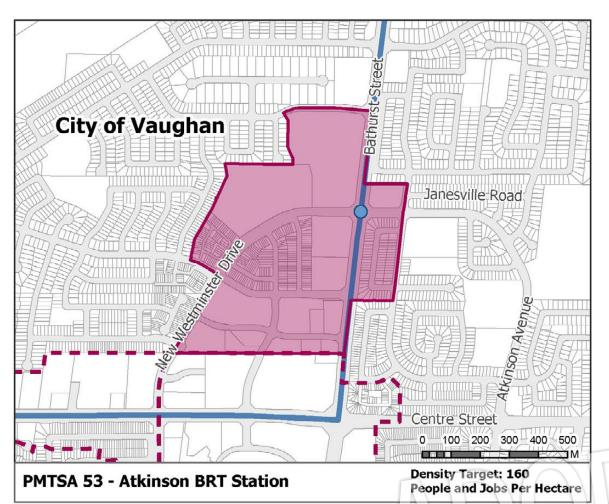
Local Municipal Boundary

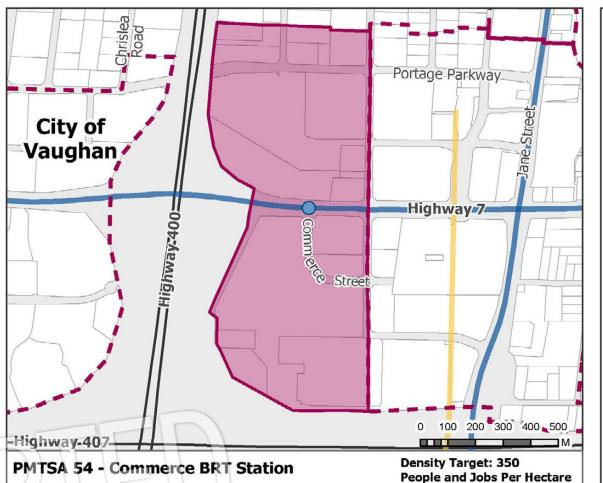




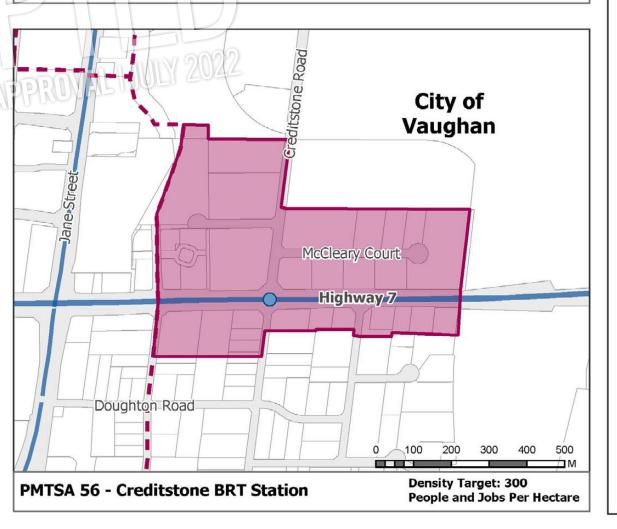


Produced by: The Regional Municipality of York
Planning and Economic Development Branch, Corporate Services Department, 2022
Data: The Regional Municipality of York, The Regional Municipalities of Durham and Peel,
County of Simcoe, City of Toronto Queen's Printer for Ontario 2003-2022





# City of Vaughan Highway 7 Rockview Gardens 0 100 200 300 400 500 **Density Target: 160 PMTSA 55 - Concord Station BRT Station People and Jobs Per Hectare**



## **York Region Major Transit Station Areas**

PMTSA 53 - 56

Major Transit Station Area



Adjacent Major Transit Station Area

**Parcels** 

#### **Transit Station**



GO Rail subject to further study / Bus Rapid Transit

**Bus Rapid Transit** 

#### **Transit Corridor**

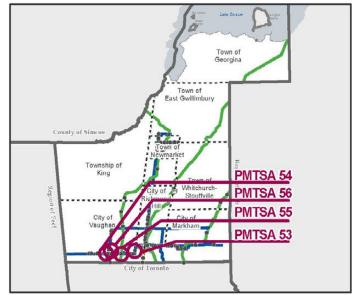


Subway GO Rail

**Bus Rapid Transit** 

#### **Provincial Highways**

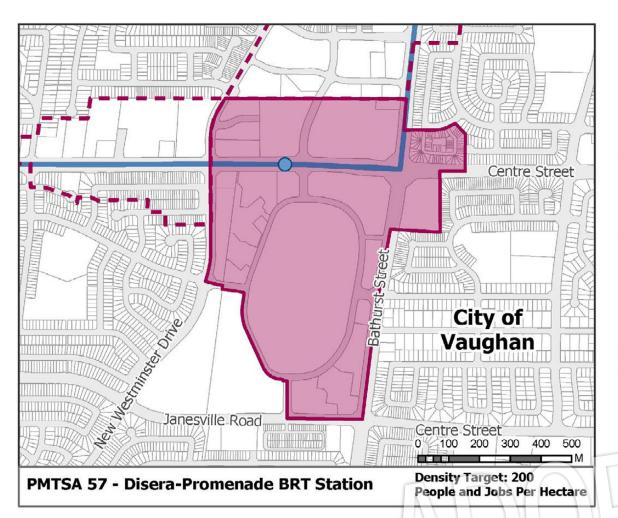


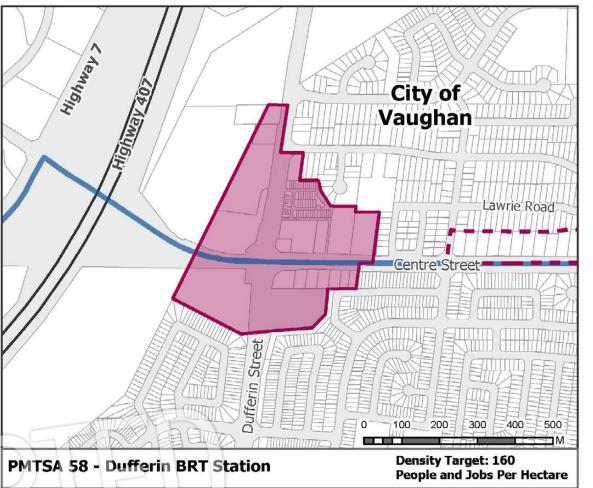




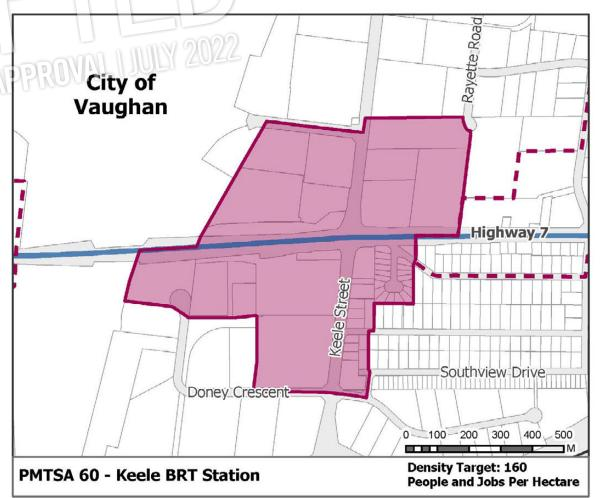


Produced by: The Regional Municipality of York
Planning and Economic Development Branch, Corporate Services Department, 2022
Data: The Regional Municipality of York, The Regional Municipalities of Durham and Peel,
County of Simcoe, City of Toronto Queen's Printer for Ontario 2003-2022





# Highway 407 -Highway 400 City of Vaughan 100 200 300 400 500 **Density Target: 0** PMTSA 59 - Highway 407 Subway Station **People and Jobs Per Hectare**



## **York Region Major Transit Station Areas**

PMTSA 57 - 60



Major Transit Station Area



Adjacent Major Transit Station Area **Parcels** 





Subway Station

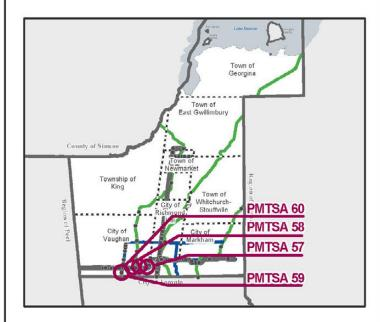


**Bus Rapid Transit Transit Corridor** 

Subway

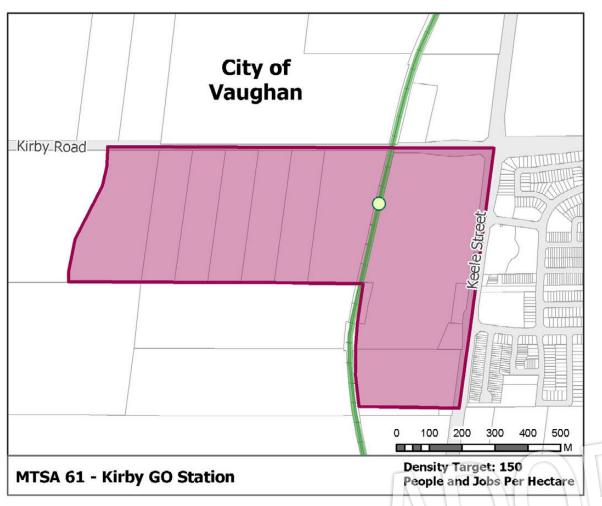


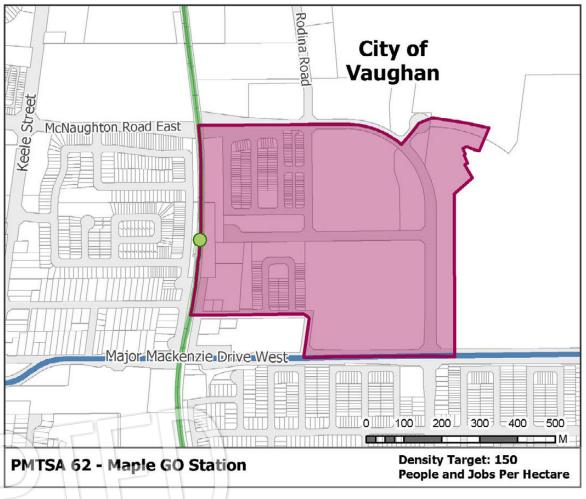
**Bus Rapid Transit** 

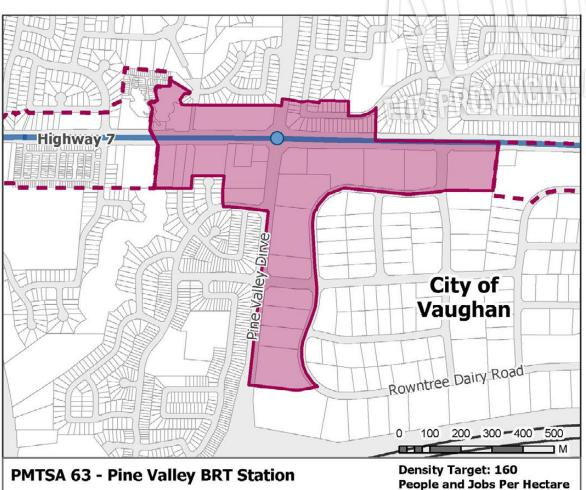


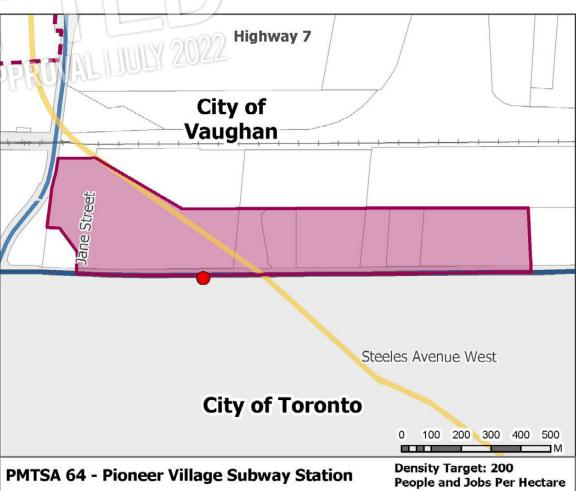












MTSA 61 and PTMSA 62, 63, 64



Major Transit Station Area

Adjacent Major Transit Station Area

Parcels

#### **Transit Station**

Subway Station

GO Rail Station subject to futher study

GO Rail

**Bus Rapid Transit** 

Subway

#### **Transit Corridor**



GO Rail

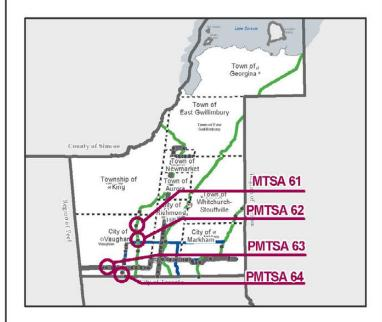
**Bus Rapid Transit** 

#### **Provincial Highways**



**Municipal Boundaries** 

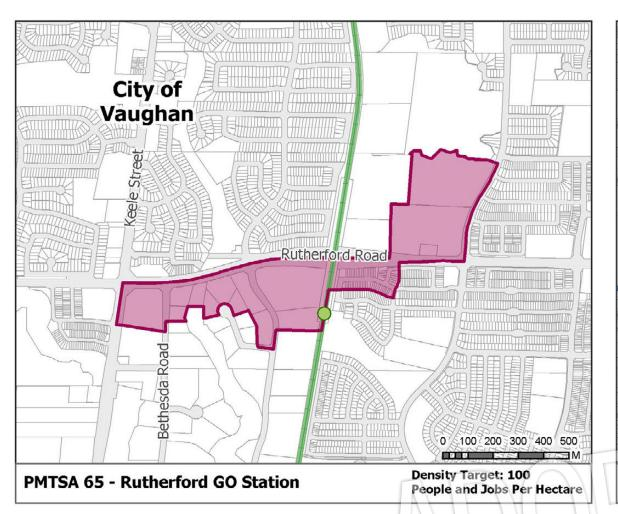
Regional Municipal Boundary

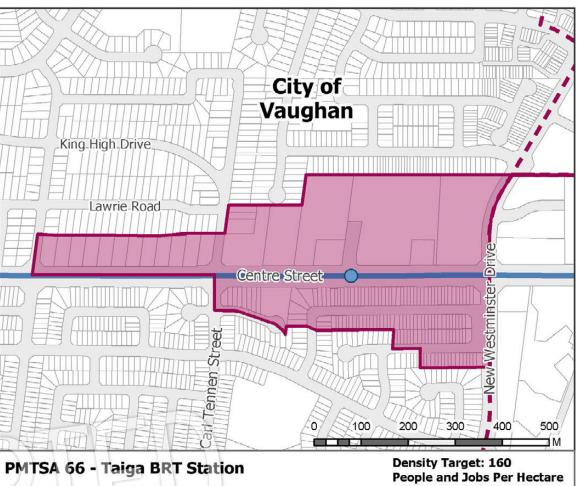




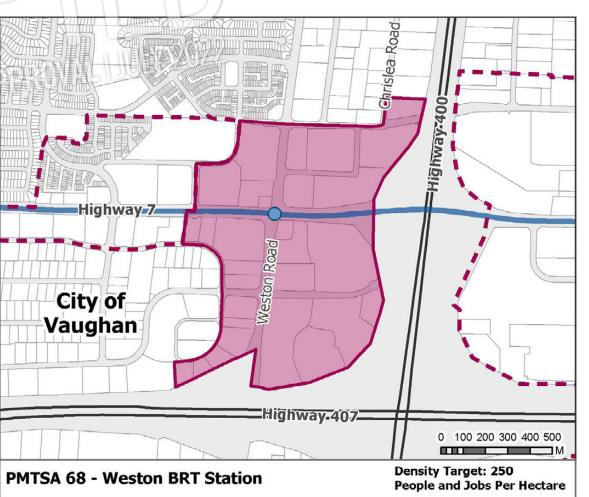


Produced by: The Regional Municipality of York
Planning and Economic Development Branch, Corporate Services Department, 2022
Data: The Regional Municipality of York, The Regional Municipalities of Durham and Peel,
County of Simcoe, City of Toronto Queen's Printer for Ontario 2003-2022





## =Highway:400= Highway-7-City of Vaughan Highway 407 0 - 100 200 300 400 500 M PMTSA 67 - Vaughan Metropolitan Centre **Density Target: 400 People and Jobs Per Hectare Subway Station**



## **York Region Major Transit Station Areas**

PMTSA 65 - 68

Major Transit Station Area

Adjacent Major Transit Station Area

**Transit Station** 

**Parcels** 



Subway Station / Bus Rapid Transit

GO Rail



**Bus Rapid Transit** 

#### **Transit Corridor**

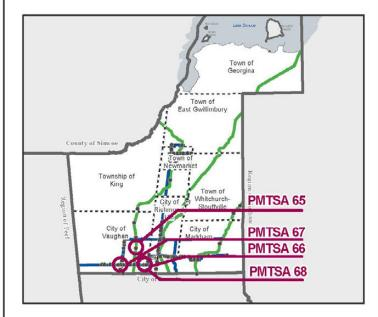
GO Rail **Bus Rapid Transit** 

Subway

#### **Provincial Highways**

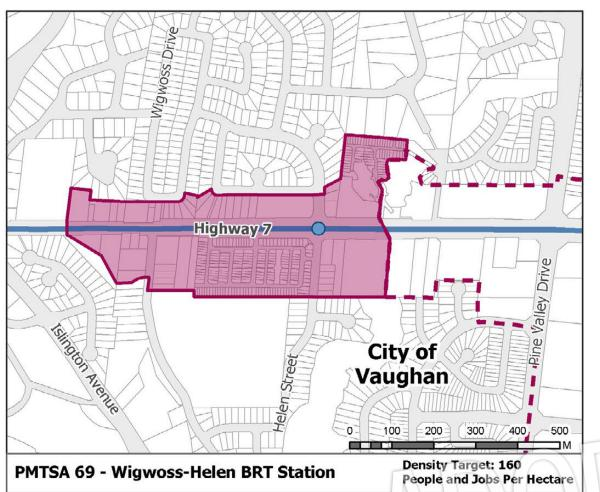
Existing

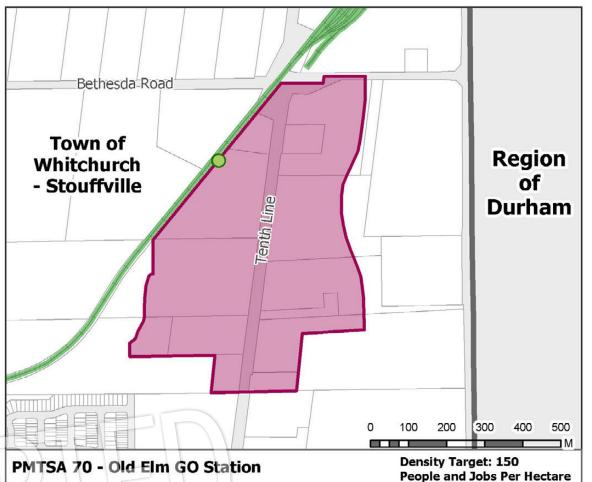




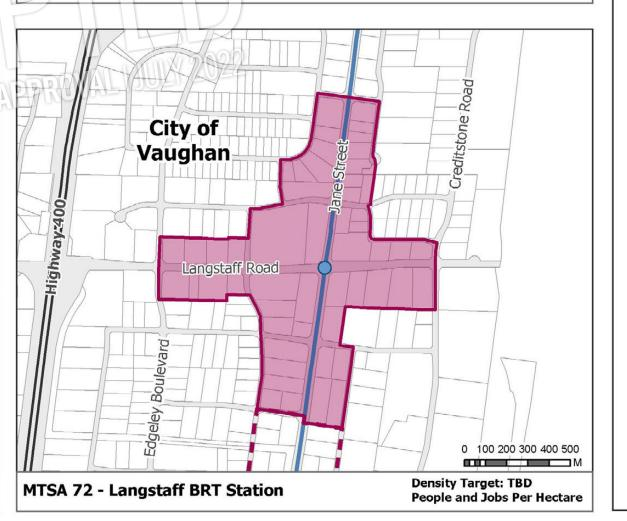








# Town of Whitchurch - Stouffville Main Street Density Target: 150 People and Jobs Per Hectare



## York Region Major Transit Station Areas

PMTSA 69, 70, 71 and MTSA 72

M A

Major Transit Station Area

Adjacent Major Transit Station Area

Parcels

#### **Transit Station**

0

Bus Rapid Transit

#### **Transit Corridor**

# ·

GO Rail

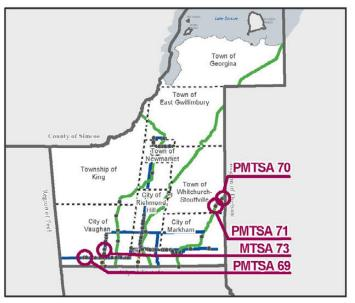
**Bus Rapid Transit** 

#### **Provincial Highways**

Existing

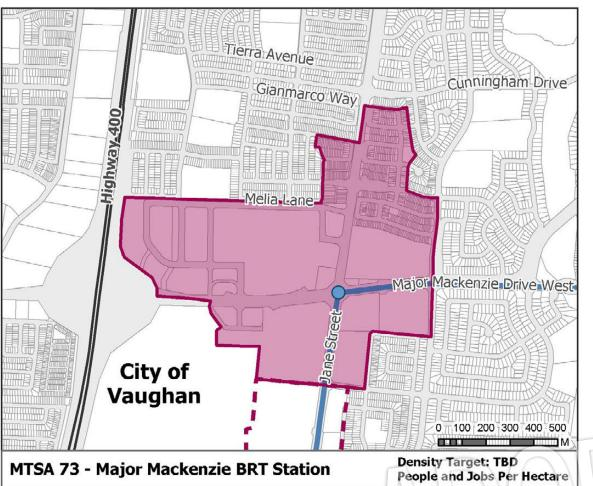
#### **Municipal Boundaries**

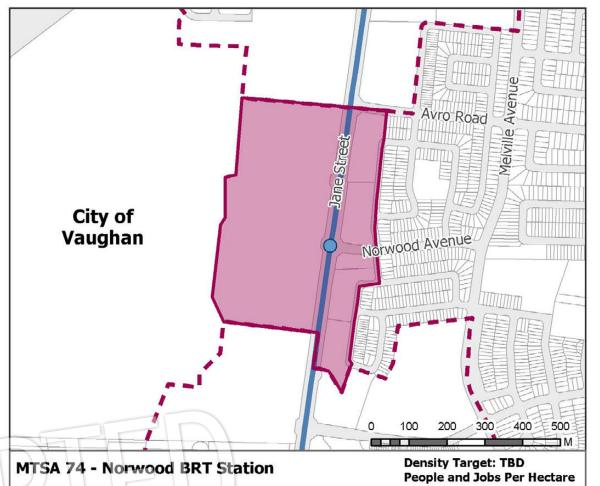
Regional Municipal Boundary



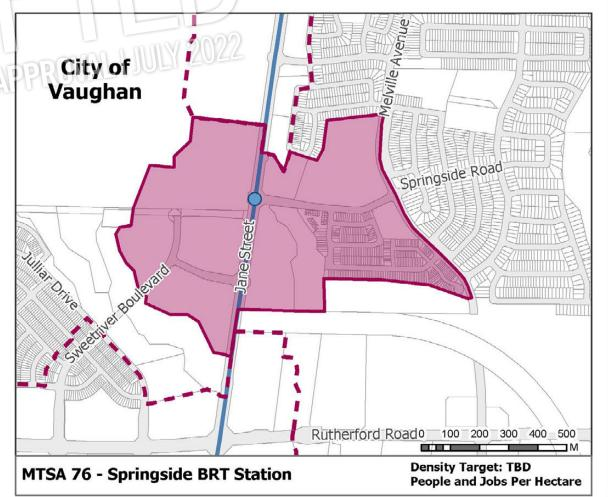








# Cidermill Avenue Pennsylvania Avenue Pennsylvania Avenue Pennsylvania BRT Station Cidermill Avenue Pennsylvania Avenue Density Target: TBD People and Jobs Per Hectare



## York Region Major Transit Station Areas

MTSA 73 - 76

Major Transit Station Area

\_\_\_

Adjacent Major Transit Station Area

Parcels

**Transit Station** 



**Bus Rapid Transit** 

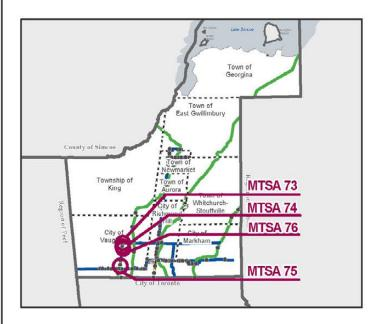
**Transit Corridor** 

**Bus Rapid Transit** 

**Provincial Highways** 

Existing

Subway



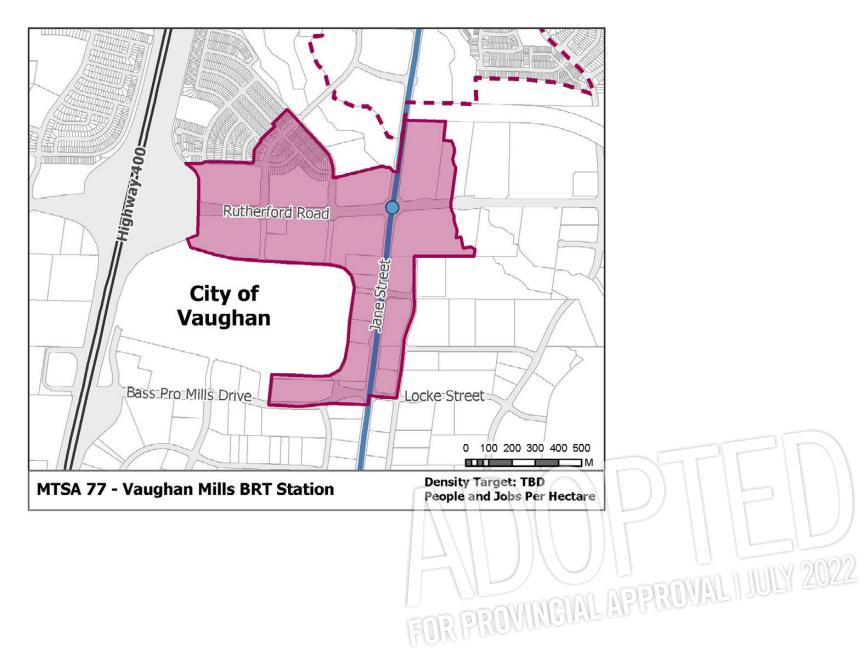




Produced by: The Regional Municipality of York
Planning and Economic Development Branch, Corporate Services Department, 2022
Data: The Regional Municipality of York, The Regional Municipalities of Durham and Peel,
County of Simcoe, City of Toronto
Queen's Printer for Ontario 2003-2022
Based on best available data and may contain minor errors or omissions.

A particular istrativas automatics 

■ Interest interest in the state of the interest interest in the state of the state of the state of the interest interest in the state of the interest interest in the state of the interest interest in the state of the interest interest interest in the state of the interest in the state of the interest in the state of the interest interest in the state of the interest in the st



MTSA 77



Major Transit Station Area



Adjacent Major Transit Station Area



**Transit Station** 



**Bus Rapid Transit** 

#### **Transit Corridor**



**Bus Rapid Transit** 

#### **Provincial Highways**



Existing

