

Clause 15 in Report No. 11 of Committee of the Whole was adopted, without amendment, by the Council of The Regional Municipality of York at its meeting held on June 23, 2016.

15

2016 Nobleton Community Development Charge Bylaw Update and Draft Background Study Township of King

Committee of the Whole recommends:

- Receipt of the communication from Bill Hughes, Commissioner of Finance, attaching a copy of the Nobleton Area-Specific Wastewater Draft Background Study.
- 2. Adoption of the following recommendations contained in the report dated May 31, 2016 from the Commissioner of Finance:
 - Regional Council approve the adoption of a Development Charge Bylaw incorporating the policies and rates set out in the DC Background Study, as revised in this report, with an effective date of September 21, 2016.
 - 2. The proposed Nobleton Area-Specific Wastewater Development Charge Bylaw, including any rate adjustments as a result of input received at the public meeting, be brought forward to Regional Council on June 23, 2016 for enactment on September 21, 2016.
 - 3. That Regional Council waive its right to hold a subsequent public meeting, pursuant to section 12(3) of the Development Charges Act, 1997.
 - 4. Notice of the adoption of this bylaw be given as required under the Development Charges Act, 1997.
 - 5. The Regional Solicitor be directed to prepare the necessary Bylaw for adoption at the June 23, 2016 Council meeting.
 - 6. Regional staff be authorized to attend the Ontario Municipal Board or the courts, as appropriate, to defend the Region's position if the Development Charge Bylaw is appealed to either of those adjudicative bodies.
 - 7. Regional Council authorize the execution of Minutes of Settlement by the Regional Chair and the Regional Solicitor, to resolve any appeals to the Development Charge Bylaw.
 - 8. The Regional Clerk circulate this report to the Township of King.

Report dated May 31, 2016 from the Commissioner of Finance now follows:

1. Recommendations

It is recommended that:

- Regional Council approve the adoption of a Development Charge Bylaw incorporating the policies and rates set out in the DC Background Study, as revised in this report, with an effective date of September 21, 2016.
- 2. The proposed Nobleton Area-Specific Wastewater Development Charge Bylaw, including any rate adjustments as a result of input received at the public meeting, be brought forward to Regional Council on June 23, 2016 for enactment on September 21, 2016.
- 3. That Regional Council waive its right to hold a subsequent public meeting, pursuant to section 12(3) of the Development Charges Act, 1997.
- 4. Notice of the adoption of this bylaw be given as required under the Development Charges Act, 1997.
- 5. The Regional Solicitor be directed to prepare the necessary Bylaw for adoption at the June 23, 2016 Council meeting.
- 6. Regional staff be authorized to attend the Ontario Municipal Board or the courts, as appropriate, to defend the Region's position if the Development Charge Bylaw is appealed to either of those adjudicative bodies.
- 7. Regional Council authorize the execution of Minutes of Settlement by the Regional Chair and the Regional Solicitor, to resolve any appeals to the Development Charge Bylaw.
- 8. The Regional Clerk circulate this report to the Township of King.

2. Purpose

This report tables the draft Nobleton Area-specific Wastewater Development Charge Background Study and Bylaw and seeks Council approval of the proposed updated wastewater rates and timetable for enactment.

3. Background

The Nobleton Area has been subject to area-specific wastewater rates since 2006

On June 10, 2006, Council approved an Area-Specific Bylaw for Nobleton wastewater services (Nobleton Water Resource Recovery Facility). This bylaw became effective on September 21, 2006, for a period of five years. On September 21, 2011, the Bylaw was updated, with an expiry date of September 20, 2016. A new Bylaw must be enacted on or before September 21, 2016 for the Region to continue to levy wastewater development charges in the Nobleton community. The new Bylaw is for a five year period.

The 2016 Nobleton Development Charge Background Study has been completed

Watson and Associates have completed a new draft Background Study, including proposed water resource recovery facility development charge rates for the Nobleton community (*Attachment 1*). The proposed rates are based on the growth-related capital costs for the portion of the wastewater system that is within the Region's jurisdiction. Because growth-related wastewater infrastructure costs are recovered through the Nobleton Area-Specific Bylaw, these costs are not included in the Region-wide Bylaw. The Region-wide charges for all other components (water, roads, transit, general services, GO Transit) will continue to apply in the Nobleton community.

The proposed expansion to the Nobleton wastewater plant was not included

A new proposed expansion to the Nobleton plant has not been included in the background study. The plans for expansion are currently at a preliminary stage, with an environmental assessment yet to be completed. The Region can consider including the expansion in subsequent bylaws.

A public meeting was held on May 19, 2016 to solicit input and consider feedback on the Nobleton Area-Specific Wastewater Development Charge Bylaw and Background Study

Pursuant to the *Development Charges Act, 1997*, Regional Council held a public meeting to consider a new area-specific bylaw for the imposition of wastewater development charges on lands in the Village of Nobleton.

No one appeared in favour of or in opposition to the proposed development charge rates.

4. Analysis and Options

A Nobleton developer group advanced 100 per cent of the cost of the wastewater project and is entitled to recover the growth portion

On September 26, 2006, York Region and the Nobleton developers group (Hamleys) entered into a Pre-paid Development Charge Credit Agreement for the advancement of infrastructure for Nobleton's wastewater services.

In accordance with the agreement, Hamleys (the developer) advanced 100 per cent of the cost. The growth-related share of the costs is to be credited and reimbursed as growth takes place within the Nobleton community plan area. The non-growth portion of the costs is not recoverable and has been absorbed by the developer.

The updated Background Study includes \$22.91 million in gross capital costs for Nobleton wastewater services

In 2011, the estimated total project cost for the Nobleton wastewater services was \$23.1 million. As of 2014, the costs have been updated to \$22.91 million. The \$200,000 reduction is the result of a limited need for wastewater haulage.

The capital costs included in the 2016 Background Study consist of the following components:

- Forcemain and Trunk Sewer;
- Sewage Pumping Station;
- Water Resource Recovery Facility;
- Outfall and Wetland;
- Phosphorous offset and wastewater haulage costs during initial plant operation;
- Engineering and project management; and
- Additional mitigating works.

Of the \$22.91 million in project costs, 58.4 per cent, or \$13.38 million is attributable to growth. To date, \$8.99 million in credits and reimbursements have been provided to the developer, \$8.72 million of which was attributable to residential development and \$0.26 million to non-residential development.

With indexing to September 2015, the amount remaining to be credited and reimbursed is \$4.53 million. Approximately \$1.46 million will be recovered from

future residential developments, and \$3.07 million will be recovered from future non-residential developments.

Link to key Council-approved plans

Insofar as it might affect development in the Nobleton area of the Township of King, an area-specific development charge is consistent with the 2015 to 2019 Strategic Plan's priority areas of "Strengthening the Region's Economy and "Providing Responsive and Efficient Public Service".

It would also support a number of Regional Official Plan policy areas, including "Economic Vitality" and "Growth Management".

5. Financial Implications

Nobleton area-specific wastewater development charge rates will see a modest decrease

The Nobleton area-specific wastewater development charge rates decreased as a result of an approximate \$200,000 reduction in cost from 2011 due to a limited need for wastewater haulage. Table 1 shows the proposed residential and non-residential wastewater development charge rates for the Nobleton community.

Table 1
Wastewater Development Charge Rates

Residential Type	Rates Currently in Effect (indexed as of September 21, 2015)	Proposed 2016 Rate		
Single and Semi-Detached	\$9,998	\$9,798		
Multiple Unit Dwelling	\$8,963	\$8,419		
Apartments >=650 square feet	\$6,271	\$5,919		
Apartments < 650 square feet	\$4,319	\$4,310		
Non-Residential (per square foot)				
Industrial/Office/Institutional	\$5.79	\$5.38		
Retail	\$5.79	\$5.38		

6. Local Municipal Impact

Development charges provide a major source of funding for the Nobleton wastewater services, pumping station, forcemain and trunk sewer, which will facilitate the build-out of the plans of subdivisions within the Nobleton community.

7. Conclusion

The current Nobleton Area-Specific Bylaw will expire on September 20, 2016. The attached 2016 Nobleton Area-Specific Bylaw, if approved, will allow the Region to continue to levy and collect area-specific development charges.

No public deputations were made at the public meeting on May 19, 2016.

For more information on this report, please contact Edward Hankins, Director, Treasury Office, at ext. 71644.

The Senior Management Group has reviewed this report.

May 31, 2016

Attachments (1)

6790640

Accessible formats or communication supports are available upon request

THE REGIONAL MUNICIPALITY OF YORK

В	YL	AW	NO.	2016-	
_			110.	2010	

A bylaw for the imposition of wastewater works development charges against land in the Nobleton Community of the Township of King

WHEREAS the *Development Charges Act* (the "Act") provides that the council of a municipality may by law impose development charges against land to pay for growth-related capital costs required because of increased needs for services;

AND WHEREAS a development charge background study has been completed in support of the imposition of development charges;

AND WHEREAS the Council of The Regional Municipality of York has given notice and held a public meeting on the 19th day of May, 2016 in accordance with the Act;

AND WHEREAS the Council of The Regional Municipality of York has determined that a further public meeting is not necessary pursuant to Section 12(3) of the Act;

NOW THEREFORE, the Council of The Regional Municipality of York hereby enacts as follows:

1. **DEFINITIONS**

1.1. In this bylaw,

"accessory use" means that the building or structure is naturally and normally incidental to or subordinate in purpose or both, and exclusively devoted to a principal use, building or structure;

"agricultural use" means lands, buildings or structures, excluding any portion thereof used as a dwelling unit, used or designed or intended for use for the purpose of a *bona fide* farming operation including, but not limited to, animal husbandry, dairying, livestock, fallow, field crops, removal of sod, forestry, fruit

farming, horticulture, market gardening, pasturage, poultry keeping, equestrian facilities and any other activities customarily carried on in the field of agriculture;

"apartment building" means a residential building or the residential portion of a mixed use building, other than a townhouse or a stacked townhouse, consisting of more than 3 dwelling units, which dwelling units have a common entrance to grade;

"area municipality" means a city, town or township in the Region;

"banquet hall" means a building or part of a building used primarily for the purpose of catering to banquets, weddings, receptions or similar social functions for which food and beverages are served;

"building permit" means a permit issued under the *Building Code Act, 1992*, which permits the construction of a building or structure or, which permits the construction of the foundation of a building or structure; ●

"community use" means a facility traditionally provided by a municipality which serves a municipal purpose and shall include a community centre, library/research facility, recreation facility and a shelter;

"convention centre" means a building with a gross floor area greater than 40,000 square feet which is designed and used primarily to accommodate the following:

- a. the assembly of large gatherings of persons for trade, business or educational purposes, or any combination thereof;
- the display of products or services;
- accessory uses which may include administrative offices, display areas, show-rooms, training facilities and banquet facilities, but do not include a banquet hall;

"development" includes redevelopment;

"development charges" means charges in regard to wastewater works services imposed pursuant to this bylaw and adjusted in accordance with section 5;

"duplex" means a building comprising, by horizontal division, two dwelling units, each of which has a separate entrance to grade;

"dwelling unit" means a room or suite of rooms used, or designed or intended for use by one person or persons living together, in which culinary and sanitary facilities are provided for the exclusive use of such person or persons;

"funeral home" means a building with facilities for the preparation of dead persons for burial or cremation, for the viewing of the body and for funeral services;

"gross floor area" means, in the case of a non-residential building or structure or the non-residential portion of a mixed-use building or structure, the aggregate of the areas of each floor, whether above or below grade, measured between the exterior faces of the exterior walls of the building or structure or from the centre line of a common wall separating a non-residential and a residential use, excluding, in the case of a building or structure containing an atrium, the sum of the areas of the atrium at the level of each floor surrounding the atrium above the floor level of the atrium, and excluding, in the case of a building containing parking spaces, the sum of the areas of each floor used, or designed or intended for use for the parking of motor vehicles unless the building or structure is a parking structure, and, for the purposes of this definition, notwithstanding any other section of this bylaw, the non-residential portion of a mixed-use building is deemed to include one-half of any area common to the residential and non-residential portions of such mixed-use building or structure. Notwithstanding any other section of this bylaw, gross floor area shall not include the surface area of swimming pools or the playing surfaces of indoor sports fields including hockey arenas, and basketball courts;

"group home" means a residential building or the residential portion of a mixeduse building containing a single housekeeping unit supervised on a 24 hour a day basis on site by agency staff on a shift rotation basis, funded wholly or in part by any government and licensed, approved or supervised by the Province of Ontario under any general or special Act, for the accommodation of not less than 3 and not more than 8 residents, exclusive of staff;

"hard services" means wastewater services;

"heritage property" means a building or structure which, in the opinion of the local architectural conservation advisory committee, is of historic or architectural value or interest, or which has been so designated under the *Ontario Heritage Act*;

"high rise residential" means an apartment building that is 4 or more storeys above grade, consisting of four or more dwelling units and shall not include a townhouse or a stacked townhouse:

"hotel" means a commercial establishment offering lodging to travelers and sometimes to permanent residents, and may include other services such as restaurants, meeting rooms and stores, that are available to the general public;

"industrial" means lands, buildings or structures used or designed or intended for use for manufacturing, processing, fabricating or assembly of raw goods, warehousing or bulk storage of goods, and includes office uses and the sale of commodities to the general public where such uses are accessory to an industrial use, but does not include the sale of commodities to the general public through a warehouse club;

"institutional" means lands, buildings or structures used or designed or intended for use by an organized body, society or religious group for promoting a public or non-profit purpose and shall include, but without limiting the generality of the foregoing, places of worship, medical clinics and special care facilities;

"industrial/office/institutional" means lands, buildings or structures used or designed or intended for use for any of an industrial use, office use or institutional use and shall include a convention centre and any other non-residential use which is not a retail use;

"large apartment" means a dwelling unit in an apartment building or plex that is 650 square feet or larger in size;

"live-work unit" means a unit intended for both residential and non-residential uses concurrently;

"local board" means a local board as defined in the Act;

mixed-use" means lands, buildings or structures used, or designed or intended for use, for a combination of non-residential and residential uses;

"mobile home" means any dwelling that is designed to be made mobile, and constructed or manufactured to provide a permanent residence for one or more persons, but does not include a travel trailer or tent trailer;

"multiple unit dwellings" includes townhouses, stacked and back-to-back townhouses, mobile homes, group homes and all other residential uses that are not included in the definition of "apartment building", "small apartment", "large apartment", "single detached dwelling" or "semi-detached dwelling";

"non-profit" means a corporation without share capital that has objects of a charitable nature:

non-residential use" means lands, buildings or structures or portions thereof used, or designed or intended for use for other than residential use;

"office" means lands, buildings or structures used or designed or intended for use for the practice of a profession, the carrying on of a business or occupation or the conduct of a non-profit organization and shall include but not be limited to the office of a physician, lawyer, dentist, architect, engineer, accountant, real

estate or insurance agency, veterinarian, surveyor, appraiser, financial institution, contractor, builder or land developer;

"parking structure" means a building or structure principally used for the parking of motor vehicles and shall include a building or structure, or any part thereof, where motor vehicles are stored prior to being sold or rented to the general public;

"place of worship" means a building or structure that is used primarily for worship;

"plex" means a duplex, a semi-detached duplex, a triplex or a semi-detached triplex;

"private school" means an educational institution operated on a non-profit basis, excluding any dormitory or residence accessory to such private school, that is used primarily for the instruction of students in courses of study approved or authorized by the Minister of Education and Training;

"Region" means The Regional Municipality of York;

"Regional Council" means the Council of The Regional Municipality of York;

"residential use" means lands, buildings or structures used, or designed or intended for use as a residence for one or more individuals, and shall include, but is not limited to, a single detached dwelling, a semi-detached dwelling, a townhouse, a stacked townhouse, a plex, an apartment building, a group home, a mobile home and a residential dwelling unit accessory to a non-residential use but shall not include a lodging house licensed by a municipality;

"residential in-fill use" means ground related residential use, such as a singledetached dwelling, semi-detached dwelling, townhouse or stacked townhouse, comprising three lots or less; "retail" means lands, buildings or structures used or designed or intended for use for the sale or rental or offer for sale or rental of goods or services to the general public for consumption or use and shall include, but not be limited to, a banquet hall, a funeral home, , but shall exclude offices;

"self storage building" means a building or part of a building consisting of individual storage units, which are accessible by the users, that are used to provide storage space to the public;

"semi-detached duplex" means one of a pair of attached duplexes, each duplex divided vertically from the other by a party wall;

"semi-detached dwelling" means a building divided vertically into and comprising 2 dwelling units;

"semi-detached triplex" means one of a pair of triplexes divided vertically one from the other by a party wall;

"**serviced**" for the purposes of sections 3.6, 3.7 and 3.8 means the particular service is connected to or available to be connected to the lands, buildings or structures, or, as a result of the development, will be connected to or will be available to be connected to the lands, buildings or structures;

"services" means the service designated in section 2.1 of this bylaw;

"shelter" means a building in which supervised short-term emergency shelter and associated support services are provided to individuals who are fleeing situations of physical, financial, emotional or psychological abuse;

"single detached dwelling" and "single detached" means a residential building consisting of one dwelling unit that is not attached to another structure above grade. For greater certainty, a residential building consisting of one dwelling unit that is attached to another structure by footings only shall be considered a single family dwelling for purposes of this bylaw;

"small apartment" means a dwelling in an apartment building or a plex that is less than 650 square feet in size;

"special care facilities" means lands, buildings or structures used or designed or intended for use for the purpose of providing residential accommodation, supervision, nursing care or medical treatment, which do not comprise dwelling units, that are licensed, approved or supervised under any special or general Act.

"stacked townhouse" means a building, other than a plex, townhouse or apartment building, containing at least 3 dwelling units, each dwelling unit being separated from the other vertically and/or horizontally and each dwelling unit having an entrance to grade shared with no more than 3 other units;

"townhouse" means a building, other than a plex, stacked townhouse or apartment building, containing at least 3 dwelling units, each dwelling unit separated vertically from the other by a party wall and each dwelling unit having a separate entrance to grade; and

"triplex" means a building comprising 3 dwelling units, each of which has a separate entrance to grade.

2. DESIGNATION OF SERVICES

- 2.1. The category of service for which development charges are imposed under this bylaw is wastewater works.
- 2.2. The components of the service designated in subsection 2.1 are described on Schedule A.

3. APPLICATION OF BYLAW - RULES

- 3.1. Development charges shall be payable in the amounts set out in subsections 3.6,3.7, and 3.8.
 - a. the lands are located in the area described in subsection 3.2; and

b. the development of the lands requires any of the approvals set out in subsection 3.4(a).

Area to Which Bylaw Applies

- 3.2. Subject to subsection 3.3, this bylaw applies to all lands within the urban boundary, shown on Schedule B.
- 3.3. This bylaw shall not apply to lands that are owned by and used for the purposes of:
 - a. the Region or a local board thereof;
 - b. a board as defined in section 1(1) of the Education Act; or
 - c. an area municipality or a local board thereof.

Approvals for Development

- a. Development charges shall be imposed on all lands, buildings or structures that are developed for residential or non-residential uses if the development requires,
 - i. the passing of a zoning bylaw or of an amendment to a zoning bylaw under section 34 of the *Planning Act*;
 - ii. the approval of a minor variance under section 45 of the Planning Act,
 - iii. a conveyance of land to which a bylaw passed under subsection 50(7) of the *Planning Act* applies;
 - iv. the approval of a plan of subdivision under section 51 of the *Planning Act*;
 - v. a consent under section 53 of the *Planning Act*,
 - vi. the approval of a description under section 50 of the *Condominium Act*; or
 - vii. the issuing of a permit under the *Building Code Act*, 1992 in relation to a building or structure.
 - b. No more than one development charge for the service designated in subsection 2.1 shall be imposed upon any lands, buildings or structures to which this bylaw applies even though two or more of the actions described in

subsection 3.4(a) are required before the lands, buildings or structures can be developed.

c. Despite subsection 3.4(b), if two or more of the actions described in subsection 3.4(a) occur at different times, additional development charges shall be imposed if the subsequent action has the effect of increasing the need for services.

Exemptions

- 3.5. Notwithstanding the provisions of this bylaw, but subject to subsection 3.5.1, development charges shall not be imposed with respect to:
 - a. the relocation of a heritage house;
 - b. a building or structure used for a community use owned by a non-profit corporation;
 - c. land owned by and used for the purposes of a private school that is exempt from taxation under the *Assessment Act*;
 - d. lands, buildings or structures used or to be used for the purposes of a cemetery or burial ground exempt from taxation under the Assessment Act;
 - e. non-residential uses permitted pursuant to section 39 of the *Planning Act*,
 - f. the issuance of a building permit not resulting in the creation of additional non-residential gross floor area;
 - g. agricultural uses;
 - h. development creating or adding an accessory use or structure not exceeding
 100 square metres of gross floor area; or
 - i. a public hospital receiving aid under the *Public Hospitals Act*.

3.5.1 The provisions of subsection 3.5 shall only apply to exempt a development described in paragraph a., b. or c. thereof from the payment of development charges if the Township of King does not collect development charges with respect to that type of development.

Amount of Charge

Residential

3.6 The development charges described in Schedule C to this bylaw shall be imposed on residential uses of lands, buildings or structures, including a dwelling unit accessory to a non-residential use and, in the case of a mixed use building or structure, on the residential uses in the mixed use building or structure, and calculated according to the type of residential unit, where the lands, buildings or structures are serviced by regional wastewater works services.

Non-Residential

Industrial/Office/Institutional Uses

3.7 The development charges described in Schedule D to this bylaw shall be imposed on industrial/office/institutional uses of lands, buildings or structures, and, in the case of a mixed use building or structure, on the industrial/office/institutional uses in the mixed use industrial/office/institutional use, where the lands, buildings or structures are serviced by regional wastewater works services.

Retail Uses

3.8 The development charges described in Schedule D to this bylaw shall be imposed on retail uses of lands, buildings or structures, and, in the case of a mixed use building or structure, on the retail uses in the mixed use building or structure, and calculated according to the gross floor area of the retail use, where

the lands, buildings or structures are serviced by regional wastewater works services.

Multiple Industrial/Office/Institutional and Retail Uses

- 3.9 In the case of lands, buildings or structures used or designed or intended for use for both industrial/office/institutional uses and retail uses, the development charges otherwise applicable to such development under both subsections 3.7 and 3.8 shall be determined on the following basis:
 - a. as between the industrial/office/institutional uses and the retail uses, the principal use of the development shall be that use which has the greater gross floor area; and
 - b. the development charges under either subsection 3.7 or 3.8 applicable to such principal use as determined under paragraph (a) shall be applied to the total non-residential gross floor area of the development.

Place of Worship

3.10 Despite subsection 3.7, development charges shall not be imposed in respect of the gross floor area of a place of worship to a maximum of 5,000 square feet (or 464.5 square metres) or in respect of that portion of the gross floor area of a place of worship which is used as an area for worship, whichever is greater.

Reduction of Development Charges Where Redevelopment

3.11 Despite any other provision of this bylaw, where, as a result of the redevelopment of land, a building or structure existing on the land within 48 months prior to the date of payment of development charges in regard to such redevelopment was, or is to be demolished, in whole or in part, or converted from

one principal use to another, in order to facilitate the redevelopment, the development charges otherwise payable with respect to such redevelopment shall be reduced by the following amounts:

- a. in the case of a residential building or structure, or in the case of a mixed-use building or structure, the residential uses in the mixed-use building or structure, an amount calculated by multiplying the applicable development charge under subsection 3.6 of this bylaw by the number, according to type, of dwelling units that have been or will be demolished or converted to another principal use; and
- b. in the case of a non-residential building or structure or, in the case of mixed-use building or structure, the non-residential uses in the mixed-use building or structure, an amount calculated by multiplying the applicable development charges under subsection 3.7, 3.8 or 3.9 of this bylaw by the gross floor area that has been or will be demolished or converted to another principal use;
- c. provided that such amounts shall not exceed, in total, the amount of the development charges otherwise payable with respect to the redevelopment.

Reduction of Development Charges Where Gross Floor Area is Increased

- 3.12 Despite any other provisions of this bylaw, if a development includes the enlargement of the gross floor area of an industrial, office or institutional building, the amount of the development charge that is payable in respect of the enlargement shall be calculated as follows:
 - a. If the gross floor area is enlarged by fifty percent or less, the amount of the development charge in respect of the enlargement is zero;

- b. If the gross floor area is enlarged by more than fifty percent the amount of the development charge in respect of the enlargement is the amount of the development charge that would otherwise be payable multiplied by the fraction determined as follows:
 - i. determine the amount by which the enlargement exceeds fifty percent of the gross floor area before the enlargement; and
 - ii. divide the amount determined under paragraph (i) by the amount of the enlargement.

Time of Payment of Development Charges

- 3.13 Development charges imposed under this section are payable on the date on which a building permit is issued with respect to each dwelling unit, building or structure.
- 3.14 Despite subsection 3.13, development charges imposed under subsection 3.6 with respect to an approval of a residential plan of subdivision under section 51 of the *Planning Act*, are payable immediately upon the owner entering into the subdivision agreement respecting such plan of subdivision, on the basis of the following:
 - a. the proposed number and type of dwelling units in the final plan of subdivision; and
 - b. with respect to blocks in the plan of subdivision intended for future development, the maximum number and type of dwelling units permitted under the zoning in effect at the time of payment.
 - c. despite section 3.14(b), development charges payable with respect to blocks intended for future development may be deferred until the issuance of a building permits for such blocks if the number and type of units on such

blocks are not specified prior to the issuance of the Region's clearance of the plan of subdivision.

- 3.15 For the purposes of paragraph (b) of subsection 3.14, where the use or uses to which a block in a plan of subdivision may be put pursuant to a zoning bylaw passed under section 34 of the *Planning Act* are affected by the use of a holding symbol in the zoning bylaw as authorized by section 36 of the *Planning Act*, the maximum number and type of dwelling units shall be determined by reference to the uses in the zoning bylaw without regard to the holding symbol.
- 3.16 For the purposes of subsections 3.14 and 3.15, where a subdivision agreement identifies the number and type of dwelling units proposed for the residential plan of subdivision, the number and type of dwelling units so identified shall be used to calculate the development charges payable under subsection 3.14.
- 3.17 Despite subsections 3.13 and 3.14, Regional Council, from time to time, and at any time, may enter into agreements providing for all or any part of a development charge to be paid before or after it would otherwise be payable.
- 3.18 a. If, at the time of issuance of a building permit or permits in regard to a lot or block on a plan of subdivision for which payments have been made pursuant to subsection 3.14, the type of dwelling unit for which building permits are being issued is different from that used for the calculation and payment under subsection 3.14, and there has been no change in the zoning affecting such lot or block, and the development charges for the type of dwelling unit for which building permits are being issued were greater at the time that payments were made pursuant to subsection 3.14 than for the type of dwelling unit used to calculate the payment under subsection 3.14, an additional payment to the Region is required, which payment, in regard to such different unit types, shall be the difference

between the development charges in respect to the type of dwelling unit for which building permits are being issued, calculated as at the date of issuance of the building permit or permits, and the development charges previously collected in regard thereto, adjusted in accordance with subsection 5.1 of this bylaw.

- b. If, at the time of issuance of a building permit or permits in regard to a lot or block on a plan of subdivision for which payments have been made pursuant to subsection 3.14, the total number of dwelling units of a particular type for which building permits have been or are being issued is greater, on a cumulative basis, than that used for the calculation and payment under subsection 3.14, and there has been no change in the zoning affecting such lot or block, an additional payment to the Region is required, which payment shall be calculated on the basis of the number of additional dwelling units at the rate prevailing as at the date of issuance of the building permit or permits for such dwelling units.
- c. If, at the time of issuance of a building permit or permits in regard to a lot or block on a plan of subdivision for which payments have been made pursuant to subsection 3.14, the type of dwelling unit for which building permits are being issued is different from that used for the calculation and payment under subsection 3.14, and there has been no change in the zoning affecting such lot or block, and the development charges for the type of dwelling unit for which building permits are being issued were less at the time that payments were made pursuant to subsection 3.14 than for the type of dwelling unit used to calculate the payment under subsection 3.14, a refund in regard to such different unit types shall be paid by the Region, which refund shall be the difference between the development charges previously collected, adjusted in accordance with subsection 5.1 of this bylaw to the date of issuance of the building permit or permits, and the development charges in respect to the type of dwelling unit for which

building permits are being issued, calculated as at the date of issuance of the building permit or permits.

- d. If, at the time of issuance of a building permit or permits in regard to a lot or block on a plan of subdivision for which payments have been made pursuant to subsection 3.14, the total number of dwelling units of a particular type for which building permits have been or are being issued is less, on a cumulative basis, than that used for the calculation and payment under subsection 3.14, and there has been no change in the zoning affecting such lot or block, a refund shall be paid by the Region, which refund shall be calculated on the basis of the number of fewer dwelling units at the rate prevailing as at the date of issuance of the building permit or permits.
- 3.19 Despite subsections 3.18(c) and (d), a refund shall not exceed the amount of the development charges paid under subsection 3.14.

4. PAYMENT BY SERVICES

4.1 Despite the payments required under subsections 3.13 and 3.14, Regional Council may, by agreement, give a credit towards a development charge in exchange for work that relates to a service for which a development charge is imposed under this bylaw.

5. INDEXING

5.1 Development charges imposed pursuant to this bylaw shall be adjusted annually, without amendment to this bylaw, commencing on the first anniversary date of this bylaw and each anniversary date thereafter, in accordance with the Statistics Canada Quarterly Construction Price Statistics.

6.	C	\sim L	16	\mathbf{D}	ш	ES
υ.	J	UГ	16	טע	ᆫ	⊏೦

- 6.1 The following schedules to this bylaw form an integral part thereof:
 - Schedule A Components of Service Designated in Subsection 2.1
 - Schedule B Lands Subject to this Bylaw
 - Schedule C Residential Development Charges
 - Schedule D Non-Residential Development Charges

7. DATE BYLAW IN FORCE

7.1 This bylaw shall come into force on the 21st day of September, 2016.

8. DATE BYLAW EXPIRES

8.1 This bylaw will expire on the 20th day of September 2021, unless it is repealed at an earlier date.

For PASSAGE on June 23, 2016 and for ENACTMENT on September 21, 2016

Regional Clerk

Regional Chair

Authorized by Clause • Report of the Committee of the Whole, adopted by Regional Council at its meeting on •.

SCHEDULE A

THE REGIONAL MUNICIPALITY OF YORK COMPONENTS OF SERVICE DESIGNATED IN SUBSECTION 2.1

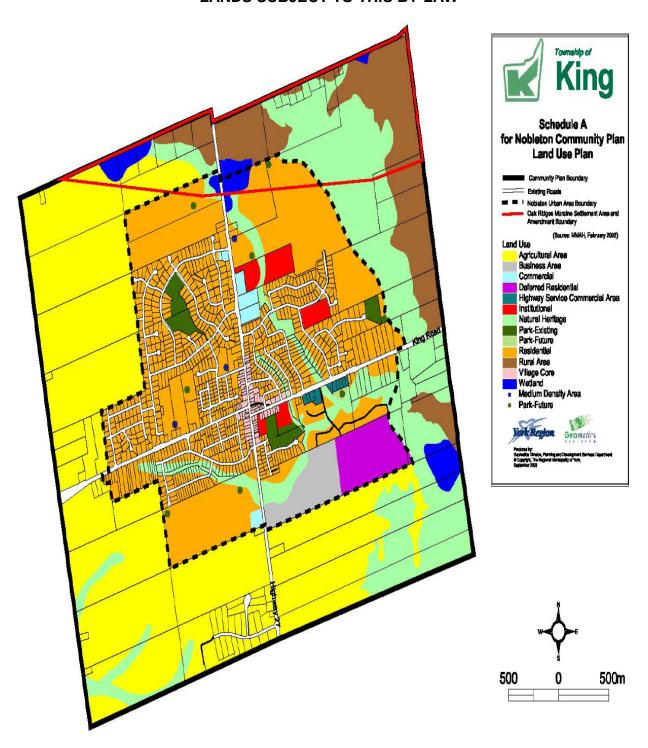
Services:

Wastewater works

Service Components

- Forcemain and Trunk sewers
- Sewage Pumping Stations
- Water Pollution Control Plant
- Outfall and Wetland
- Engineering

SCHEDULE B THE REGIONAL MUNICIPALITY OF YORK LANDS SUBJECT TO THIS BY-LAW



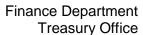
SCHEDULE C

THE REGIONAL MUNICIPALITY OF YORK SCHEDULE OF PER UNIT RESIDENTIAL DEVELOPMENT CHARGES FOR THE NOBLETON URBAN AREA

Residential	Single and Semi- Detached	Multiple Unit Dwelling	Apartments – 650sq.ft or more	Apartments – Less than 650 sq.ft
Wastewater Works	\$9,798	\$8,419	\$5,919	\$4,310

SCHEDULE D THE REGIONAL MUNICIPALITY OF YORK SCHEDULE OF NON-RESIDENTIAL DEVELOPMENT CHARGES FOR THE NOBLETON URBAN AREA

Non-Residential	Per Square Foot of Gross Floor Area		Per Square Metre of Gross Floor Area	
	Industrial / Office / Institutional	Retail	Industrial / Office / Institutional	Retail
Wastewater Works	\$5.38	\$5.38	\$58.02	\$58.02





Memorandum

TO: Committee of the Whole

FROM: Bill Hughes, Commissioner of Finance

DATE: June 16, 2016

RE: 2016 Nobleton Community Development Charge Bylaw Update and

Draft Background Study

On April 21, 2016, the 2016 Nobleton Area-Specific Wastewater Development Charge Bylaw Update and Draft Background Study were tabled at Council. On May 19, 2016, a public meeting was held where no deputations were made.

The Nobleton Area-Specific Wastewater Draft Background Study accompanying this memorandum is identical to that which was previously tabled and reviewed by Council. It is being provided so that Committee members have a copy of the Background Study available when considering Report E.2.5, "2016 Nobleton Community Development Charge Bylaw and Draft Background Study-Township of King."

Bill Hughes,
Commissioner of Finance

BH/dc

Attachment (1)

#6788977

Region of York 2016 Nobleton Area-Specific Development Charge Background Study

As Released April 21, 2016





Plaza Three 101–2000 Argentia Rd. Mississauga, Ontario Canada L5N 1V9

Phone: (905) 272-3600 Fax: (905) 272-3602 e-mail: info@watson-econ.ca www.watson-econ.ca



Contents

Executive Summary (i) 1. Introduction 1-1 2. Current Development Charge Policy 2-1 2.1 Bylaw and Schedule of Charges 2-1 2.2 Services Covered 2-1 2.3 Payment in any Particular Case 2-2 2.4 Timing of Development Charge Calculation and Payment 2-2 2.5 Indexing 2-3 2.6 Redevelopment Credit 2-3 2.7 Non-Statutory Exemptions 2-3 2.8 Phasing in of the Rates 2-5 2.9 Other Region of York Development Charge Bylaws Applicable in Nobleton 3-1 3.1 Description of the Area 3-1 3.2 Anticipated Development 3-1 3.2.1 Residential Development in Nobleton 3-1 3.2.2 Non-Residential Development 3-1 3.2.2 Non-Residential Development 3-1 4. Development-related Servicing Requirements 4-1 5. Calculation of the Development Charge 5-1 5.1 Review of the 2011 Calculation 5-1 5.2 The 2016 Calculation 5-2
2. Current Development Charge Policy 2-1 2.1 Bylaw and Schedule of Charges 2-1 2.2 Services Covered 2-1 2.3 Payment in any Particular Case 2-2 2.4 Timing of Development Charge Calculation and Payment 2-2 2.5 Indexing 2-3 2.6 Redevelopment Credit 2-3 2.7 Non-Statutory Exemptions 2-3 2.8 Phasing in of the Rates 2-5 2.9 Other Region of York Development Charge Bylaws Applicable in Nobleton 2-5 3. Anticipated Development 3-1 3.1 Description of the Area 3-1 3.2 Anticipated Development in Nobleton 3-1 3.2.1 Residential Development 3-1 3.2.2 Non-Residential Development 3-2 4. Development-related Servicing Requirements 4-1 5. Calculation of the Development Charge 5-1 5.1 Review of the 2011 Calculation 5-1 5.2 The 2016 Calculation 5-2
2.1 Bylaw and Schedule of Charges 2-1 2.2 Services Covered 2-1 2.3 Payment in any Particular Case 2-2 2.4 Timing of Development Charge Calculation and Payment 2-2 2.5 Indexing 2-3 2.6 Redevelopment Credit 2-3 2.7 Non-Statutory Exemptions 2-3 2.8 Phasing in of the Rates 2-5 2.9 Other Region of York Development Charge Bylaws Applicable in Nobleton 3-1 3.1 Description of the Area 3-1 3.2 Anticipated Development in Nobleton 3-1 3.2.1 Residential Development 3-1 3.2.2 Non-Residential Development 3-2 4. Development-related Servicing Requirements 4-1 5. Calculation of the Development Charge 5-1 5.1 Review of the 2011 Calculation 5-1 5.2 The 2016 Calculation 5-2
3.1 Description of the Area
5. Calculation of the Development Charge
5.1 Review of the 2011 Calculation
6. Bylaw Policy Considerations6-1
7. Bylaw Approval Process7-1
Appendix A – Long Term Capital and Operating Examination and Asset Management Plan

Executive Summary

- 1. This Background Study has been prepared pursuant to section 10 of the Development Charges Act, 1997 and in accordance with the changes from Bill 73, as amended. Together with the proposed bylaw, the study will be made available to the public more than two weeks prior to the public meeting, which is to be held on May 19, 2016. Further, the background study will be posted to the Region of York website at least sixty days prior to the passage of the development charge bylaw and remain there until the bylaw expires or is repealed.
- 2. The report provided herein represents the Regional Municipality of York's development charge background study for wastewater service in the Nobleton Community. The contents include the following:
 - Chapter 1 Introduction and background;
 - Chapter 2 Review of current Nobleton development charge bylaw;
 - Chapter 3 Anticipated development for the Nobleton Community;
 - Chapter 4 Development-Related Servicing Requirements;
 - Chapter 5 Calculation of the development charge;
 - Chapter 6 Bylaw policy considerations; and
 - Chapter 7 Bylaw approval process.
- 3. The purpose of this study is to support a development charge calculation to recover the growth-related costs for the portion of the wastewater servicing in Nobleton which is under the Region's jurisdiction. The Region provides for wastewater treatment whereas the Township of King is responsible for the wastewater collection system. The Region has imposed area-specific development charges since 2006. The current development charge bylaw expires on September 20, 2016 and must be replaced to allow the Region to continue to recover the growth-related costs from new development.
- 4. A secondary plan (Township Official Plan Amendment #57) prepared for the community of Nobleton provided for population growth to 6,500 persons and also provided for employment opportunities. In order to accommodate this growth, a standalone wastewater treatment plant and forcemain was recommended to service both existing and future growth. The total cost of this work was advanced by a Nobleton developer group. The Region entered into a Development Charge

- credit agreement with developer group. The share of costs benefiting new development was to be recovered from all benefiting landowners.
- 5. In 2006, an assessment of the existing and future population and employment (based upon a population equivalent) was prepared by Totten Sims Hubicki Ltd. and used to determine the growth and non-growth shares of the capital works as follows:

Population and Land Use

1 optiation and Land 030				
ltem	Population			
ROM	Equivalent			
Non-Growth				
Residential Lots	1,001			
Residential Population	3,085			
Non-Residential Population Equivalent	311			
Total Non-Growth Population Equivalents	3,396			
Growth				
Residential Lots	1,200			
Residential Population	3,445			
Non-Residential Population Equivalent	1,127			
Total Growth Population Equivalents	4,572			
Total				
Residential Lots	2,201			
Residential Population	6,530			
Non-Residential Population Equivalent	1,438			
Total Population Equivalents	7,968			

- 6. As of 2014, the total capital cost of the works was \$22.9 million, of which \$13.4 million (58.4%) was determined to benefit new growth. To date, \$9 million in credits/reimbursements have been provided to the Nobleton developer group as a result of the development that has occurred over the past five years. With indexing to September 2015, the amount remaining to be credited/reimbursed is \$4.5 million. This outstanding amount is to be recovered from the remaining development potential in the benefitting area.
- 7. The proposed rates for inclusion in the 2016 Nobleton area-specific development charge bylaw are shown below. The rates currently in effect are also noted.

	Rates Currently in Effect (indexed as of September 21, 2015)	2016 Calculation Rates
Residential (per unit)		
Single and Semi-detached	\$9,998	\$9,798
Multiple Unit Dwelling	\$8,963	\$8,419
Apartments - 650 square feet or larger	\$6,271	\$5,919
Apartments - Less than 650 square feet	\$4,319	\$4,310
Non-Residential (per square foot of gross floor		
Industrial/Office/Institutional	\$5.79	\$5.38
Retail	\$5.79	\$5.38

Note: The 2011 bylaw imposes apartment charges on the basis of number of bedrooms. For 2016, it is proposed that the charges for apartment units be calculated based on floor area, consistent with the Region-wide bylaw.

H:\York Region\Nobleton Area Specific\2016\[DC Calc.xlsx]Calc

1. Introduction

Since 2006, the Region of York has imposed area-specific development charges in the Nobleton Community to recover the growth-related costs for the portion of the wastewater servicing which is under the Region's jurisdiction. The Community of Nobleton is located in the Township of King at Highway 27 and King Sideroad. The population of the community in 2006 was approximately 3,100 persons. Wastewater servicing within the community at that time was provided by on-site sewage systems, generally septic tanks and tile fields.

A secondary plan (Township Official Plan Amendment #57) prepared for the Community of Nobleton provided for an increase in the population of the Nobleton Study Area to 6,500. The secondary plan also provided for full municipal servicing of both existing and new development within Nobleton. In 2002, a Class Environmental Assessment was undertaken by Totten Sims Hubicki on behalf of the Region for wastewater servicing of the Nobleton Community. The selected wastewater system from that process provides a wastewater treatment plant and a treated effluent outlet pipe discharging into the Humber River (Main Branch). The money to fund this work was advanced by the Nobleton landowner group. The growth portion of the costs are to be recovered from all benefiting landowners through a development charge. The first areaspecific development charge bylaw was passed in 2006.

The current development charge bylaw expires on September 20, 2016. In order to continue to recover the growth-related works from benefiting development, the Region must pass a new development charge bylaw. The Development Charges Act, 1997 as amended requires that a development charge background study be completed by Council before passing a development charge bylaw. Further details regarding the proposed process are provided in Chapter 7.

2. Current Development Charge Policy

2.1 Bylaw and Schedule of Charges

The Region of York first imposed area-specific development charges for wastewater works in the Nobleton Community on September 21, 2006 when Council enacted Bylaw No. DC-0006-2006-090. The Background Study supporting the bylaw calculated uniform development charges to be imposed on development within the Nobleton urban area over the buildout forecast horizon. The capital costs to be recovered were estimated to be \$19.1 million (2006 \$)

The 2006 bylaw was replaced on June 23, 2011 with By-Law No. 2011-36 which came into effect on September 21, 2011 and which, pursuant to subsection 8.1 of the bylaw, will expire no later than September 20, 2016. An updated development charge calculation was prepared for the 2011 bylaw based on revised cost estimates. The table below provides the rates at the time of bylaw passage and those in effect at the present time:

		Rates Currently In
	Rates in Effect as of	Effect (indexed as of
	Bylaw Passage	September 21, 2015)
Residential (per unit)		
Single and Semi-detached	\$9,438	\$9,998
Multiple Unit Dwelling	\$8,461	\$8,963
Apartments - 2 Bedroom or more	\$5,920	\$6,271
Apartments - Less than 2 Bedroom	\$4,077	\$4,319
Non-Residential (per square foot of gross floor area)		
Industrial/Office/Institutional	\$5.47	\$5.79
Retail	\$5.47	\$5.79

H:\York Region\Nobleton Area Specific\2016\[DC Calc.xlsx]current rates

The following sections set out the key policies of the current bylaw.

2.2 Services Covered

Section 2.1 of the bylaw states that the service for which the development charges are imposed is sewer works. Schedule A to the bylaw sets out the components of the service which are: forcemain and trunk sewers; sewage pumping stations; water pollution control plant; outfall and wetland; and engineering.

2.3 Payment in any Particular Case

In accordance with the Development Charges Act, 1997, section 2(2), a development charge is to be calculated, payable and collected where the development requires one or more of the following:

- "a) the passing of a zoning by-law or of an amendment to a zoning by-law under section 34 of the Planning Act;
- b) the approval of a minor variance under Section 45 of the Planning Act;
- c) a conveyance of land to which a by-law passed under section 50(7) of the Planning Act applies;
- d) the approval of a plan of subdivision under Section 51 of the Planning Act;
- e) a consent under Section 53 of the Planning Act;
- f) the approval of a description under section 50 of the Condominium Act; or
- g) the issuing of a building permit under the Building Code Act, 1992 in relation to a building or structure."

2.4 Timing of Development Charge Calculation and Payment

Sections 3.13 and 3.14 of the bylaw set out the rules with respect to timing of payment.

- "3.13 Development charges imposed under this section are payable on the date on which a building permit is issued with respect to each dwelling unit, building or structure.
- 3.14 Despite subsection 3.13, development charges imposed under subsection 3.6 with respect to an approval of a residential plan of subdivision under section 51 of the *Planning Act*, are payable immediately upon the owner entering into the subdivision agreement respecting such plan of subdivision, on the basis of the following:
- the proposed number and type of dwelling units in the final plan of subdivision; and
- (b) with respect to blocks in the plan of subdivision intended for future development, the maximum number and type of dwelling units permitted under the zoning in effect at the time of payment."

2.5 Indexing

Section 5.1 of the bylaw provides for the mandatory annual indexing of the charges on the anniversary date of the bylaw in accordance with changes in the Statistics Canada Quarterly Construction Price Statistics.

2.6 Redevelopment Credit

Credit provisions for the demolition or conversion of existing buildings are set out in section 3.11 of the bylaw.

- "3.11 Despite any other provision of this bylaw, where, as a result of the redevelopment of land, a building or structure existing on the land within 48 months prior to the date of payment of development charges in regard to such redevelopment was, or is to be demolished, in whole or in part, or converted from one principal use to another, in order to facilitate the redevelopment, the development charges otherwise payable with respect to such redevelopment shall be reduced by the following amounts:
- (a) in the case of a residential building or structure, or in the case of a mixed-use building or structure, the residential uses in the mixeduse building or structure, an amount calculated by multiplying the applicable development charge under subsection 3.6 of this bylaw by the number, according to type, of dwelling units that have been or will be demolished or converted to another principal use; and
- (b) in the case of a non-residential building or structure or, in the case of mixed-use building or structure, the non-residential uses in the mixed-use building or structure, an amount calculated by multiplying the applicable development charges under subsection 3.7, 3.8 or 3.9 of this bylaw by the gross floor area that has been or will be demolished or converted to another principal use;

provided that such amounts shall not exceed, in total, the amount of the development charges otherwise payable with respect to the redevelopment".

2.7 Non-Statutory Exemptions

Subsection 3.5.1 of Development Charge Bylaw No. 2011-36 sets out a number of discretionary exemptions as follows:

- "(a) the relocation of a heritage house;
- (b) a building or structure used for a community use owned by a non-profit corporation;

- (c) land owned by and used for the purposes of a private school that is exempt from taxation under the Assessment Act;
- (d) lands, buildings or structures used or to be used for the purposes of a cemetery or burial ground exempt from taxation under the Assessment Act:
- (e) non-residential uses permitted pursuant to section 39 of the *Planning Act*;
- (f) the issuance of a building permit not resulting in the creation of additional non-residential gross floor area;
- (g) agricultural uses;
- (h) development creating or adding an accessory use or structure not exceeding 100 square metres of gross floor area; or
- (i) a public hospital receiving aid under the *Public Hospitals Act*.

Further, as per Section 3.5.2:

"The provisions of subsection 3.5.1 shall only apply to exempt a development described in paragraph (a), (b) or (c) thereof from the payment of development charges if the Township of King does not collect development charges with respect to that type of development".

Additional exemption provisions are included in Sections 3.10 and 3.12 as follows:

- "3.10 Despite subsection 3.7, development charges shall not be imposed in respect of the gross floor area of a place of worship to a maximum of 5,000 square feet (or 464.5 square metres) or in respect of that portion of the gross floor area of a place of worship which is used as an area for worship, whichever is greater".
- "3.12 Despite any other provisions of this bylaw, if a development includes the enlargement of the gross floor area of an industrial, office or institutional building, the amount of the development charge that is payable in respect of the enlargement shall be calculated as follows:
- If the gross floor area is enlarged by fifty percent or less, the amount of the development charge in respect of the enlargement is zero;
- (b) If the gross floor area is enlarged by more than fifty percent the amount of the development charge in respect of the enlargement is the amount of the development charge that would otherwise be payable multiplied by the fraction determined as follows:

- determine the amount by which the enlargement exceeds fifty percent of the gross floor area before the enlargement; and
- (ii) divide the amount determined under paragraph (i) by the amount of the enlargement".

2.8 Phasing in of the Rates

Bylaw No. 2011-36 did not provide for the phase-in of the schedule of development charges.

2.9 Other Region of York Development Charge Bylaws Applicable in Nobleton

In addition to charges under Bylaw No. 2011-36, development in Nobleton is also subject to the Region-wide development charge bylaw (Bylaw No. 2012-36) for services such as roads, water, regional transit, and police as well as the Region-wide GO Transit bylaw (Bylaw No. DC-0004-2001-097).

The combined development charges applicable for fully serviced development in the Nobleton community under the three bylaws are as follows:

- Single-detached residential \$31,577 per unit;
- Industrial, office and institutional \$17.22 per square foot of gross floor area;
 and,
- Retail \$34.24 per square foot of gross floor area.

3. Anticipated Development

3.1 Description of the Area

Map 3-1 illustrates the location of the urban service boundary within the Community of Nobleton, hereafter referred to as the Nobleton Serviced Area. For the purposes of the development charge, an assessment of the amount of existing residential and non-residential development within this area, as well as potential population and employment growth was considered.

3.2 Anticipated Development in Nobleton

Table 3-1 provides a summary of the anticipated residential development for the Nobleton Serviced Area. Table 3-6 provides a summary of the non-residential development for the Nobleton Serviced Area. A more detailed description of the growth forecast and background assumptions used is set out in sections 3.2.1 and 3.2.2.

3.2.1 Residential Development

Tables 3-1 and 3-2 summarize existing households and population as of mid-2016 for the Nobleton Serviced Area, based on 2011 Census data plus recent development activity during the 2011 to 2016 period. Total 2016 households are estimated at 1,819, which generates a population of 5,511.

Table 3-3 presents a summary of future residential housing supply for the Nobleton Serviced Area, as obtained from the Township of King Planning Department, as of 2015. Based on this information, the total residential housing supply for the area is approximately 1,075 residential units, consisting of 87% low-density dwellings (i.e. single and semi-detached), 9% medium-density units (i.e. townhomes) and 4% high-density dwellings (i.e. apartments).¹

Table 3-4 provides a detailed analysis of the existing housing occupancy for the Township of King using custom Statistics Canada housing occupancy data by dwelling

¹ It is important to note that the future housing supply potential for the Nobleton Serviced Area represents a base case scenario. The Township of King has identified higher alternative housing supply scenarios for the Nobleton Serviced Area based on increased residential densities for specific vacant residentially designated greenfield areas (where appropriate). It is further noted that the supply inventory summarized in Table 3-3 excludes the deferred residential area.

age and structure type. Due to limitations in data, data for the Township of King was used for low-density dwelling occupancy levels. 2011 Census data for York Region was used to derive medium- and high-density dwelling occupancy levels. The larger sample size provides a more accurate representation of the housing occupancy trends within the Nobleton Serviced Area. York Region applies a different charge related to the occupancy levels on apartments based on their size.

Density Type	Persons Per Unit	Unit Mix	Weighted Persons Per Unit
Low Density	3.41	85%	2.90
Medium Density	2.93	10%	0.29
High Density	1.86	5%	0.09
Total Weighted Persons Per Unit			3.28

Table 3-2 summarizes the historical population and housing increase for the Nobleton Serviced Area over the 2016 to buildout period. Applying a weighted housing occupancy assumption of 3.28 persons per dwelling unit, the anticipated net population growth (including existing population decline) for the area is 1,079 persons from mid-2016 to buildout. This provides a total buildout population for the Nobleton Serviced Area of 6,590.

3.2.2 Non-Residential Development

Table 3-5 presents a summary of total non-residential land supply for the Nobleton Serviced Area, as obtained from the York Region Planning Department, as of early 2016. Based on this information, the total employment supply (i.e. buildout capacity) for the area is approximately 14 net acres of industrial lands and 3 net acres of commercial lands. Based on an employment density of 25 employees/net acre for industrial lands and 75 employees/net acres for commercial lands, this yields a total of 259 employment lands and 355 commercial employees. Of the total jobs forecast on employment lands, approximately 260 (75%) are anticipated to be in the industrial sector. Growth in institutional employment was calculated at 132 employees, assuming an institutional employment activity rate ratio of jobs to population of 5.5% at buildout.

Table 3-9 summarizes existing (2016) employment and forecast employment growth for the Nobleton Serviced Area in accordance with the identified supply of non-residential lands. As of mid-2016, existing employment within the Nobleton Serviced Area was estimated as follows:

Primary	0
Work at Home	255
Industrial	177
Commercial/Population-Related	394
Institutional	229
Total ¹	1,055

Over the mid-2016 to buildout forecast period, employment within the Nobleton Serviced Area is forecast to increase by 881 employees. Based on an existing (mid-2016) employment estimate of 1,055, this provides a total employment forecast of 1,936 at buildout. Total gross floor area requirements were generated based on the following square feet per employee density assumptions:

Industrial² - 1,300 square feet/employee
 Commercial - 400 square feet/employee
 Institutional - 700 square feet/employee

Based on the above employment density assumptions, total non-residential gross floor area is anticipated to increase for the Nobleton Serviced Area by 570,500 square feet, of which 59% is comprised of industrial development, 25% commercial/population-related development and 16% institutional-related development.

Watson & Associates Economists Ltd.

¹ As estimated by Watson & Associates Economists Ltd. in conjunction with Region of York Department. of Planning and Development Services, 2016.

² Average number of square feet per employee for the industrial sector has been increased from 1,000 square feet/employee to 1,300 square feet/employee based on a review of recent industrial development activity across York Region.

Map 3-1

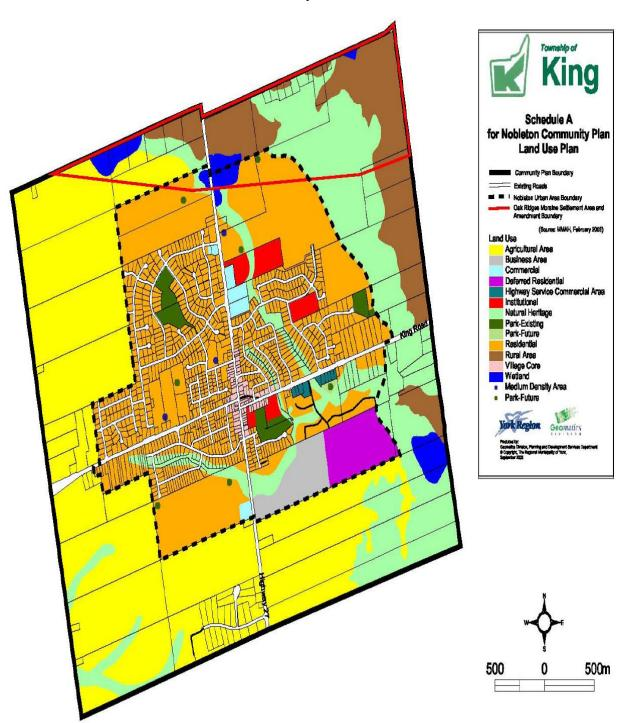


Table 3-1 Nobleton Serviced Area Population Forecast Summary, Mid-2016 to Buildout

Year	Population ¹	Low-density ²	Medium- density ³	High-density ⁴	Total	Persons Per Unit							
2016 ⁵	5,511	1,701	68	50	1,819	3.03							
Buildout ⁶	6,590	2,018	105	69	2,192	3.01							
	Incremental Growth												
2016-Buildout	1,079	317	37	19	373								

Sources:

- 1. Excludes net Census undercount of approximately 4%
- 2. Includes single and semi-detached homes.
- 3. Includes townhomes.
- 4. Includes apartments.
- 5. 2016 population and housing base derived by Watson & Associates Economists Ltd. in consultation with the Township of King.
- 6. Buildout population for Nobleton Serviced Area based on Nobleton Community Plan, Township of King Office Consolidation February, 2005. Amendment No. 57 to the Official Plan for the Township of King Planning Area. An additional 90 persons is anticipated through plant optimization as authorized by the Region of York.

Table 3-2 Nobleton Serviced Area Mid-2016 to Buildout Growth Forecast

			POPULATION			
Urban Population to Mid-2016 (1)			5,511			
Occupants of New Urban Housing Units Mid-2016 to Buildout	Units (2) multiplied by persons per unit (3) gross population increase	373 3.28 1,225	1,225			
Decline in Urban Housing Unit Occupancy, Mid-2016 to Buildout	Unit Occupancy, multiplied by persons per unit decline -0.0805					
Urban Population Estimate to Buildou		6,590				
Net Urban Population Increase, Mid-	2016 to Buildout		1,079			

^{(1) 2016} population and housing base derived by Watson & Associates Economists Ltd. in consultation with the Township of King.

⁽³⁾ Average number of persons per unit is assumed to be:

	Persons	% Distribution	Weighted Persons	
Structural Type	Per Unit ¹	of Estimated Units ²	Per Unit Average	
Singles and Semi-detached	3.41	85%	2.90	
Multiples (6)	2.93	10%	0.29	
Apartments (7)	1.86	5%	0.09	
Apartments less than 650 square feet	1.50			
Apartments greater than 650 square feet	2.06			
Total		100%	3.28	

¹Based on 2011 Census custom database.

- (5) Includes townhomes.
- (6) Includes apartments.

⁽²⁾ Based upon building permits, assuming a six-month lag between construction and occupancy.

² Based on building permit activity.

⁽⁴⁾ Decline occurs due to aging of the population and family lifecycle changes, lower fertility rates and changing economic conditions.

Table 3-3 Nobleton Serviced Area Housing Supply

Ctore of Development		Intensifi	cation ¹	
Stage of Development	Low-density ³	Medium-density ⁴	High-density ⁵	Total
Under Construction/Approved	3	28	6	37
Registered	0	0	0	0
Proposed	125	32	0	157
Designated	96	0	40	136
Total	224	60	46	330
% Mix by Density Type	68%	18%	14%	100%
Stage of Dovolonment		Green	ifield ²	
Stage of Development	Low-density ³	Medium-density ⁴	High-density ⁵	Total
Under Construction/Approved	150	38	0	188
Registered	207	0	0	207
Proposed	27	0	0	27
Designated	323	0	0	323
Total	707	38	0	745
% Mix by Density Type	95%	5%	0%	100%
0		To	tal	
Stage of Development	Low-density ³	Medium-density ⁴	High-density ⁵	Total
Under Construction/Approved	153	66	6	225
Registered	207	0	0	207
Proposed	152	32	0	184
Designated	419	0	40	459
Total	931	98	46	1075
% Mix by Density Type	87%	9%	4%	100%

Source: Prepared by Township of King Planning Department as of May 2015.

- 1. Located within delineated Built Boundary as determined by the Minister of Public Infrastructure.
- 2. Located within the Urban Area Boundary but outside of the delineated Built Boundary.
- 3. Includes single and semi-detached homes.
- 4. Includes townhomes.
- 5. Includes apartments.

Table 3-4 Nobleton Serviced Area Residential Occupancy Data by Dwelling Type and Age, 2011

Age of		S	Singles and S	emi-detached	4		Adjusted Persons	15 year Average
Dwelling	< 1 BR	1 BR	2 BR	3/4 BR	5+ BR	Total	Per Unit ¹	15-year Average
1-5	-	-	-	2.960	-	2.960	2.96	
6-10	-	-	2.625	3.515	4.000	3.542	3.54	
11-15	-	-	-	3.558	4.500	3.736	3.74	3.41
16-20	-	-	4.833	2.979	-	3.182	3.18	
20-25	-	-	-	3.406	4.211	3.533	3.53	
25-35	-	-	3.000	3.297	4.333	3.381	3.38	
35+	-	1.500	2.046	2.778	3.888	2.791	2.79	
Total	-	1.500	2.324	3.002	4.028	3.044		

Age of			Multip	oles ^{2, 5}			Adjusted Persons	15-year Average	
Dwelling	< 1 BR	1 BR	2 BR	3/4 BR	5+ BR	Total	Per Unit ¹	15-year Average	
1-5	-	1.986	2.358	2.906	2.800	2.793	2.77		
6-10	-	2.727	2.382	3.084	4.480	3.020	3.01		
11-15	-	2.410	2.249	3.097	4.409	3.027	3.02	2.93	
16-20	-	2.055	2.222	3.136	4.167	2.976	2.97		
20-25	-	2.015	2.388	3.229	4.033	3.161	3.16		
25-35	-	1.429	2.529	3.265	5.087	3.183	3.18		
35+	-	1.442	2.117	2.858	3.519	2.680	2.68		
Total	-	1.878	2.302	3.051	4.123	2.952			

Age of			Apartm	nents ^{3,5}			Adjusted Persons	15-year Average	
Dwelling	< 1 BR	1 BR	2 BR	3/4 BR	5+ BR	Total	Per Unit ¹	15-year Average	
1-5	-	1.552	2.038	2.571		1.814	1.81		
6-10	-	1.519	2.034	2.800	-	1.910	1.91		
11-15	-	1.538	1.871	3.000	-	1.859	1.86	1.86	
16-20	-	1.317	1.897	3.071	-	1.815	1.82		
20-25	-	1.453	1.894	2.803	_	1.878	1.88		
25-35	-	1.414	2.034	2.744	-	1.949	1.95		
35+	-	1.305	2.012	2.579	3.000	1.851	1.85		
Total	-	1.437	1.972	2.705	3.000	1.859			

Age of	All Density Types												
Dwelling	< 1 BR	1 BR	2 BR	3/4 BR	5+ BR	Total							
1-5	-	1.612	2.215	3.366	4.340	3.135							
6-10	-	1.794	2.297	3.540	4.454	3.429							
11-15	- 1.828 2.255		3.462	4.505	3.408								
16-20	-	1.607	2.057	3.520	4.189	3.296							
20-25	-	1.745	2.041	3.404	4.188	3.310							
25-35	-	1.598	2.329	3.271	4.239	3.242							
35+	-	1.438	2.104	2.104 2.873		2.713							
Total	-	1.605	2.168	3.315	4.211	3.177							

^{1.} The Census persons per unit has been adjusted to account for the downward persons per unit trend which has been recently experienced in both new and older units, largely due to the aging of the population.

- 2. Includes townhomes and apartments in duplexes.
- 3. Includes bachelor, 1 bedroom and 2 bedroom+ apartments.
- 4. Derived from Township of King 2011 Custom Statistics Canada dataset.
- 5. Derived form York Region 2011 Custom Statistics Canada dataset.

Note: Does not include Statistics Canada data classified as "Other."

Persons per unit not calculated for samples less than or equal to 50 dwelling units, and does not include institutional population.

Table 3-5
Nobleton Serviced Area
Industrial and Commercial Employment Lands Capacity

Non-Residential Land Area Capacity	Gross Acres	Net Acres 80% of Gross	Employment Density (Employee/	Total Employment	Employment Share			
		0070 01 01000	Net Acre)	Forecast	Industrial	Commercial	Institutional	
Employment Land	17.24	13.792	25	344.8	259	72	14	
Commercial Land	3.875	3.1	75	233	0	233	0	
Village Core and Highway								
Commercial Expansions			75	50	0	50	0	
Total Employment		259	355	14				

Source: Watson & Associates Economists Ltd. in conjunction with York Region Planning Department.

Table 3-6 Nobleton Serviced Area Employment Forecast Mid-2016 to Buildout

Year/Forecast		Activity Rate						Employment						Square Feet (Estimate) ³			
Period	Population	Primary	Work at Home	Industrial	Commercial/ Population Related	Institutional	Total	Primary	Work at Home	Industrial	Commercial/ Population Related	Institutional	Total	Industrial	Commercial/ Population Related	Institutional	Total
2016 ¹	5,511	0.000	0.046	0.032	0.072	0.041	0.191	0	255	177	394	229	1,055				
Buildout ²	6,590	0.000	0.059	0.066	0.114	0.055	0.294	0	390	436	749	361	1,936				
								Increment	al Change								
2016-Buildout	1,079	0.000	0.013	0.034	0.042	0.013	0.102	0	135	259	355	132	881	336,200	141,900	92,400	570,500

Sources:

- 1. 2016 employment derived by Watson & Associates Economists Ltd. from 2015 York Region Employment Survey.
- 2. Buildout employment derived by Watson & Associates Economists Ltd. in consultation with York Region.
- **3. Square Foot Per Employee Assumption**Industrial 1,300
 Commercial/Population Related 400

Institutional 700

4. Development-related Servicing Requirements

As noted in Chapter 1, a Class Environmental Assessment was undertaken in 2002 by Totten Sims Hubicki on behalf of the Region for the provision of wastewater service for the Nobleton Community. The recommendations arising from that process was for wastewater treatment facilities to be built with a treated effluent outlet pipe discharging into the Humber River (Main Branch).

This background studies incorporates the works within the Region of York jurisdiction, primarily, waste water treatment. The Township of King's costs related to the collection system were considered within a Township-lead process.

Table 4-1 summarizes the final costing associated with the treatment facility, the forcemain and pumping station, and costs for associated easements, road reinstatement works, etc. The 2011 cost estimates are provided for comparison purposes. In 2011, the estimated total project cost for the Nobleton wastewater services was \$23.1 million and as of 2014, the costs have been updated to \$22.9 million. The approximate \$200,000 reduction is a combination of the net effect of project scope changes and the deletion of the wastewater haulage component of the project.

Table 4-1
Final Development Charge Eligible Project Costs

		2011 Cost	Final Cost	
Category	Description	Estimate	(2014)	Difference
<u>Construction</u>				
Discrete Works	Water Pollution Control Plant	\$13,514,628	1	
	Sewage Pumping Station	\$2,500,000	\$15,123,164	
	Outfall and Wetland	\$900,000	J	
	Development Charge Eligible Additional Work		\$1,332,934	
	Subtotal	\$16,914,628	\$16,456,098	-\$458,530
Linear Works	Forcemain Development Charge Eligible adjustments made		\$1,666,959	
	during construction		\$169,553	
	Sewermain		\$998,054	
	Subtotal	\$3,365,109	\$2,834,566	-\$530,543
Non-Construction	Engineering and Project Management Property Phosophorous Offset	\$2,823,317	\$2,960,367 \$459,200 \$203,628	
	Subtotal	\$2,823,317	\$3,623,195	\$799,878
	Total	\$23,103,054	\$22,913,859	-\$189,195

H:\York Region\Nobleton Area Specific\2016\[DC Calc.xlsx]Calc

5. Calculation of the Development Charge

5.1 Review of the 2011 Calculation

According to the 2011 report "Nobleton Area-Specific Development Charge Background Study", the total of the Region's costs related specifically to servicing Nobleton total were \$23,103,054. The development charge recoverable amount was generally allocated between new residential and non-residential development based on number of population equivalents whereby the non-residential development was converted to population equivalents.

The non-growth and growth development represented on a population equivalent basis is presented below:

Table 5-1
Nobleton Wastewater Service Area
Population and Land Use

ltem	Population Equivalents	%
Existing		
Residential Lots	1,001	
Residential Population	3,085	
Non-Residential Population Equivalent	311	
Total Existing Population Equivalents	3,396	42.6%
Growth		
Residential Lots	1,200	
Residential Population	3,445	
Non-Residential Population Equivalent	1,127	
Total Future Population Equivalents	4,572	57.4%
Total		
Residential Lots	2,201	
Residential Population	6,530	
Non-Residential Population Equivalent	1,438	
Total Population Equivalents	7,968	100.0%

H:\York Region\Nobleton Area Specific\2016\[DC Calc.xlsx]Calc

A growth share of 57.4% was applied to the majority of the works, corresponding to the ratio of existing development to new development. However, based on an analysis by Totten, Sims, Hubicki, several cost components were assigned a different growth percentage reflecting the specific nature of the item. This resulted in an overall growth share of 58.4%. Therefore, 41.6% of the total project cost was attributed to the cost of

providing services to existing development. The remaining 58.4% was to be recovered from new development.

Thus the 2011 development charge recoverable shares were calculated as follows:

Total Capital Cost	\$23,103,054
Less non-growth share (41.6%)	\$9,616,491
Development Charge Recoverable Share (58.4%)	\$13,486,563
Attributable to Residential growth (75.4%)	\$10,163,106
Attributable to Non-residential growth (24.6%)	\$3,323,457

Once the residential and non-residential development charge recoverable shares were determined, a further adjustment was made to the calculation to reflect the development that had paid development charges to date. Development charges are payable at the time of subdivision registration and the landowners who had advanced the funds to finance the capital works registered a total of 698 units (660 singles and 38 multiples) which was equal to \$5,695,488 in development charge payments. Thus, the net development charge recoverable amounts were as follows:

Details	Residential	Non-residential	Total
Agreement Credit Amount	10,163,106	3,323,457	\$13,486,563
Less Development Charge			
Payments made to date	(\$5,695,488)		(\$5,695,488)
Net Recoverable for Growth	\$4,467,618	\$3,323,457	\$7,791,075
Development			

5.2 The 2016 Calculation

For 2016, a similar calculation has been made. The development charge recoverable amount has been updated to reflect the final project costs, indexing and development charge collections since 2011.

As discussed in Chapter 4, the 2014 final cost of the development charge eligible works was \$22.91 million. This updated cost was used in the 2016 calculation. Of this amount, the development charge recoverable share was \$13.38 million (58.4%). To date, \$9.0 million in credits/reimbursements have been provided.

As of the end of December, the amount remaining to be reimbursed/credited is \$4,530,623 (2015 \$) including indexing and the cost of the 2016 development charge

study (i.e. \$25,500). Of this total, the residential share is \$1,462,490 and the non-residential share is \$3,068,133. These amounts are allocated over the potential remaining development within the benefiting area which has been calculated by deducting growth that has occurred since 2011. In the case of residential development, this includes growth that has prepaid development charges since 2011 as shown in Table 5-2.

Table 5-2
Calculation of Gross Population for Residential Units
Which Have Not Paid the Nobleton Development Charges

	Unpaid Growth as of September, 2011		I I I I I I I I I I I I I I I I I I I		Remaining Unpaid Growth				
Unit Type	Residual Units	Persons Per Unit	Gross Population	Prepaid Units	Persons Per Unit	Gross Population	Residual Units	Persons Per Unit	Gross Population
Singles/Semis	420	3.38	1,420	295	3.38	997			
Multiples	22	3.03	67	31	3.03	94			
Apartments	60	1.90	114	-	1.90	-			
Total	502		1,600	326		1,091	176		509

H:\York Region\Nobleton Area Specific\2016\[DC Calc.xlsx]unpaid units

As indicated, in the table above, as of September, 2011, there were 502 residential units remaining for which development charges had not been paid. The estimated gross population in these units was 1,600 persons. Since then, development charges have been paid for a further 326 units with a gross population of 1,091 persons. This leaves a further 176 residential units and a gross population of 509 persons. The outstanding residential development charge recoverable share will be allocated over the remaining 509 persons.

Table 5-3 calculates the proposed uniform development charges to be imposed for the Nobleton urban area. The development charge eligible costs for each service component were provided above after the adjustments for payment of units and indexing adjustments. For the residential calculations, the total cost is divided by the "gross" (new resident) population to determine the per capita amount. Note that for these calculations, the "gross" population relates to those units which have not paid the development charge. Table 5-2 provides for this calculation. The calculation for residential development is generated on a per capita basis, and is imposed by dwelling unit type upon four forms of housing types (Single and Semi-detached; Large Apartments; Small Apartments; and all Other Multiples).

With respect to non-residential development, the total costs allocated to non-residential development have been divided by the anticipated development over the planning

period to calculate a cost per square foot of gross floor area. As such, the non-residential development charge is imposed on a per square foot basis for all types of non-residential development (industrial, commercial and institutional).

Table 5-3 Region of York Development Charge Calculation Nobleton Area Specific (2016 to Buildout)

	Growth Re	Growth Related Costs			
SERVICE	Residential	Non-residential			
Wastewater Services		\$1,462,490	\$3,068,133		
DC ELIGIBLE CAPITAL COST		\$1,462,490	\$3,068,133		
2016 - Build out Gross Population / GFA	509	570,500			
Cost Per Capita / Non-Residential GFA (square feet)	\$2,873.26	\$5.38		
By Residential Unit Type	persons per unit				
Single and Semi-Detached	3.41	\$9,798			
Apartments - 650 square feet or more 2.06		\$5,919			
Apartments - Less than 650 square feet 1.50		\$4,310			
Multiple Unit Dwelling	2.93	\$8,419			

H:\York Region\Nobleton Area Specific\2016\[DC Calc.xlsx]Calc

6. Bylaw Policy Considerations

The current Nobleton area-specific bylaw policies are provided within Bylaw No. 2011-36 and summarized in Chapter 2. The proposed bylaw contained in Appendix B sets out the policies for the 2016 bylaw.

7. Bylaw Approval Process

Figure 7-1 sets out the key anticipated dates in the proposed amendment process for the Region's Nobleton area-specific development charge bylaw.

Figure 7-1
Schedule of Dates for the Region
Area-specific Development Charge Bylaw Process

Draft Background Study Presented to Committee of the Whole	April 14, 2016
Background Study tabled at Council	April 21, 2016
Background study and proposed bylaw available to public and posted on the Region's website	April 21, 2016
4. Public Meeting Notice published in newspaper(s)	April 28, 2016
5. Public meeting of Council	May 19, 2016
Committee of the Whole considers approval of background study and bylaw	June 16, 2016
Council considers adoption of background study and passage of bylaw	June 23, 2016
8. Newspaper notice given of bylaw passage	By 20 days after passage
Last day for bylaw appeal	40 days after passage
10. Bylaw comes into effect	September 21, 2016
11. Region makes available pamphlet (where bylaw not appealed)	by 60 days after in force date

Appendix A – Long Term Capital and Operating Examination and Asset Management Plan

Appendix A – Long Term Capital and Operating Examination and Asset Management Plan

As a requirement of the Development Charges Act, 1997 under subsection 10(2)(c), an analysis must be undertaken to assess the long term capital and operating cost impacts for the capital infrastructure projects identified within the development charge. Further, subsection 10(2)(c)2 states that the background study must now include an Asset Management Plan. The asset management plan must

- deal with all assets that are proposed to be funded (in whole or in part) by development charges; and
- demonstrate that all assets are "financially sustainable" over their useful life.

The capital works that are the subject of this development charge study have already been completed and as such, will have no additional operating cost impacts.

An asset management plan for these works is encompassed in the Region of York report "Asset Management Plan, Nobleton Water and Wastewater System, March 2016." The full document is provided in this appendix.

The report notes that a long term (100-year) expenditure forecast for both water and wastewater assets in York Region has been developed and is updated on an annual basis. In particular, a major update was completed in 2015 to support the 2015 rate study. In terms of funding, the report concludes that rehabilitation and replacement needs of existing infrastructure is to be funded through water and wastewater rates and that the recommended rates:

"will achieve full cost recovery and provide the necessary funding to support long term asset rehabilitation, replacement, condition assessment and operating needs, which is critical to the long-term financial sustainability of water and wastewater services in York Region"



Asset Management Plan Nobleton Water and Wastewater System

ENVIRONMENTAL SERVICES DEPARTMENT

March 2016

Table of Contents

1) Introduction	3
Background	3
The Village of Nobleton	3
Overview of the Water System	3
Overview of the Wastewater System	4
2) State of the Infrastructure	6
Asset Value	6
Infrastructure Upgrade History	7
State of Infrastructure Grading	7
Infrastructure Assessments	7
3) Levels of Service	9
Baseline LOS Commitment - Water System	9
Baseline LOS Commitment - Wastewater System	10
4) Asset Management Strategy	11
Alignment with the Region's 2015 – 2019 Strategic Plan	11
Long Term Renewal Forecasting Framework	11
5) Financing Strategy	
Long Term Renewal Forecast	13
Funding	13
List of Figures	
Figure 1: Nobleton Water Servicing Infrastructure	5 structure History 7 12
List of Tables	
Table 1: York Region Infrastructure in Nobleton	8

1) Introduction

Background

York Region owns and operates approximately \$88 million worth of infrastructure assets to support water and wastewater servicing in the Village of Nobleton. As existing infrastructure ages, an asset management plan is required to ensure that financial resources required to maintain asset in good state of repair considering a full lifecycle approach.

The briefing note has been prepared to summarize the Asset Management Plan that is currently in place in support of the preparation of the Development Charges Background Study. It outlines the characteristics and condition of the infrastructure assets, the planned levels of service, planned actions to ensure the assets continue to provide the required levels of service and long-range financing strategies to implement the planned actions based on the asset lifecycle framework.

The briefing note has been structured as follows:

- 1) Introduction
- 2) State of Infrastructure
- 3) Levels of Service
- 4) Asset Management Strategy
- 5) Financing Strategy

The Village of Nobleton

The Village of Nobleton is located within the Township of King in the Regional Municipality of York. The population of the village is approximately 4700 persons.

Water and wastewater services are provided to Nobleton by York Region and the Township of King, through an integrated two-tier servicing arrangement. The Region is the "wholesaler", supporting supply, treatment, storage, pumping and transmission for drinking water and major pumping, conveyance and treatment in the case of wastewater. The Township is responsible for the distribution of water and collection of wastewater from customers. Jurisdiction for the provision of water and wastewater services in Ontario is defined by Section 11 of the Municipal Act.

Overview of the Water System

The existing Regional water system is composed of three groundwater wells, two storage facilities, one booster pumping station and transmission mains connecting to the Township distribution system. A map of York Region's water servicing infrastructure and the local distribution system is illustrated in Figure 1.

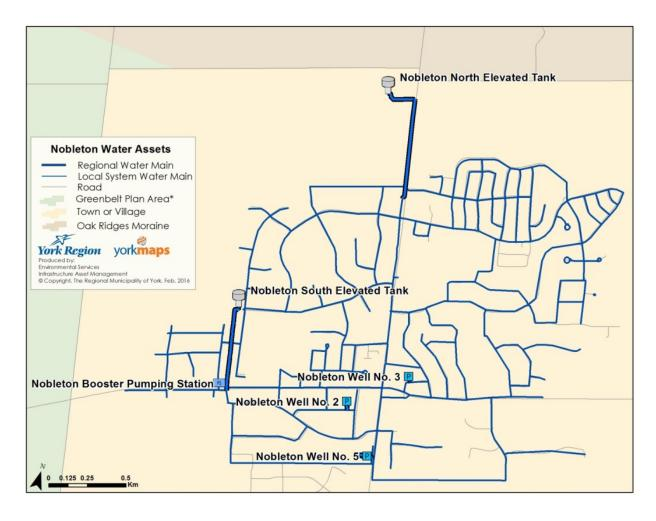


Figure 1: Nobleton Water Servicing Infrastructure

Overview of the Wastewater System

All the wastewater generated in Nobleton flows through the Township of King's local collection system towards the Nobleton Sewage Pumping Station which is owned and operated by the Region. This pumping station conveys wastewater for treatment at Nobleton Water Resource Recovery Facility. A map of York Region's wastewater servicing infrastructure and the local collection system is illustrated in Figure 2.

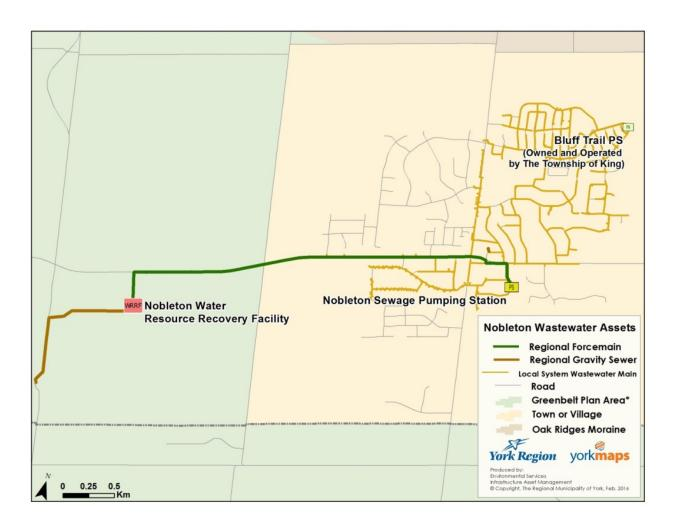


Figure 2: Nobleton Wastewater Servicing Infrastructure

2) State of the Infrastructure

Asset Value

In 2015, an independent review of Water and Wastewater asset replacement values and costing methodology was undertaken to update infrastructure replacement costs and better understand how asset replacement costs change over time. Facilities were broken into components while engineering estimates based on recent projects, current market values, current indexes, and updated facility information were used to determine realistic replacement costs. These updated values have been used to prepare long-term infrastructure needs and to inform the Water & Wastewater Rate Study Update. The total replacement cost of York Region's infrastructure in Nobleton is approximately \$88.2 M, as shown in Table 1 below.

Table 1: York Region Infrastructure in Nobleton

System	Asset	Facility Type	Installation Year	Asset Replacement Cost
Water Supply	Nobleton Well No. 2	Groundwater	1960	
		Production Well		
Water Supply	Nobleton Well No. 3	Groundwater	1960	
		Production Well		
Water Supply	Nobleton Well No. 5	Groundwater	2015	
		Production Well		
Water Supply	Nobleton Booster Pumping	Water Pumping	1977	
	Station	Station		
Water Supply	Transmission Watermains	Watermain	1985-2015	
Water Storage	Nobleton North Elevated Tank Elevated Tank		2013	
Water Storage	Nobleton South Elevated Tank	Elevated Tank	1986	
Water System Subto	tal:			\$24.67 M
Wastewater	Nobleton Sewage Pumping	Sewage Pumping	2008	
Collection	Station	Station		
Wastewater	Nobleton Sewage Pumping	Forcemain	2010	
Collection	Station Forcemain			
Wastewater	Nobleton Water Resource	Water Resource	2010	
Treatment	Recovery Facility	Recovery Facility		
Wastewater	Nobleton Water Resource	Gravity Sewer	2010	
Treatment	Recovery Facility Outfall			
Wastewater System Subtotal:				\$63.52 M
Water and Wastewa	\$88.2 M			

Infrastructure Upgrade History

The Region's water and wastewater infrastructure servicing the village of Nobleton has undergone upgrades in recent years to support growth and maintain a state of good repair. The following timeline illustrates the major infrastructure rehabilitations, additions and upgrades completed on the Nobleton water and wastewater systems.

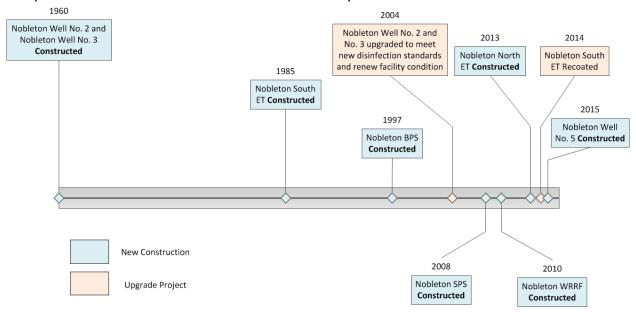


Figure 3: Timeline of Upgrades in Nobleton's Water and Wastewater Infrastructure History

State of Infrastructure Grading

The Region has an established condition assessment program to collect condition, reliability, and capacity data on Regional assets on a regular basis. Every two years, a State of Infrastructure Report is prepared to summarize the state of Regional infrastructure. The most recent State of Infrastructure Report was released in 2014. The next report is planned for fall 2016. The following summarizes the recently completed condition assessment results carried out on the Nobleton Water and Wastewater systems. Results will be combined with other assets and collectively reported in the State of Infrastructure Report.

Infrastructure Assessments

Visual inspections were completed from 2014 to 2015 for the majority of the facilities in Nobleton's water and wastewater system. Table 2 summarizes the results of these recent condition assessments. The findings are based on data gathered by consultants or Region staff and show that the majority of the assets are in very good or good condition. This result reflects the generally young age of the Nobleton water and wastewater system and the recent upgrades that have renewed some of the older assets.

Table 2: Condition and Inspection Summary of Nobleton Facilities

Facility	Year of Last Assessment	General Findings*	Type of Inspection
Nobleton Well No. 2	2014	Facility is in good condition	3rd Party Visual Inspection
Nobleton Well No. 3	2014	Facility is in good condition	3rd Party Visual Inspection
Nobleton Well No. 5	N/A	New facility - very good condition	N/A
Nobleton South Elevated Tank	2014	Facility is in very good condition	3rd Party Visual Inspection
Nobleton North Elevated Tank	2014	Facility is in very good condition	3rd Party Visual Inspection
Nobleton Booster Pumping Station	2015	Facility is in fair condition	Internal Visual Inspection
Nobleton Water Resource Recovery Facility	2015	Facility is in very good condition	3rd Party Visual Inspection
Nobleton Sewage Pumping Station	2015	Facility is in good condition	Internal Visual Inspection

^{*} Grading definitions are provided in Table 3 below

Table 3: Grading Scores and Definitions

Grade	Name	Description
1	Very Good	The infrastructure is generally in very good condition, typically new or
		recently rehabilitated.
2	Good	The infrastructure is in good condition; some elements show general
		signs of deterioration that require attention. A few elements exhibit
		minor deficiencies.
3	Fair	The infrastructure is in fair condition; it shows general signs of
		deterioration and requires attention. Some elements exhibit
		moderate deficiencies.
4	Poor	The infrastructure is in poor condition and mostly below standard,
		with many elements approaching the end of their service life. A large
		portion of the facility exhibits significant deterioration.
5	Very Poor	The infrastructure is in unacceptable condition with widespread signs
		of advanced deterioration. Many components in the facility exhibit
		signs of imminent failure, which is affecting service.

More comprehensive condition assessments and performance testing are scheduled for 2017 and 2018 to build upon our existing assessment information and enable better asset management decisions.

3) Levels of Service

Delivery of water and wastewater services in York Region is governed by a variety of federal and provincial Acts, Regulations, guidelines, and policies. The following provincial Laws and Guidelines impact water and wastewater servicing in Nobleton:

- Clean Water Act
- Safeguarding and Sustaining Ontario's Water Act
- Environmental Protection Act
- Ontario Water Resources Act
- Ontario Ministry of the Environment Guideline F-5
- Environmental Assessment Act
- Safe Drinking Water Act and Drinking Water Systems Regulation (O. Reg. 170/03)

Baseline LOS Commitment - Water System

The Nobleton water system was designed based on a per capita demand of 310 Lpcd.

York Region's water is monitored to ensure it is in compliance with the Ontario Drinking Water Standards (ODWS), which identify more than 100 criteria for safe consumption limits, proven on the basis of medical research. York Region conducts a comprehensive sampling program that exceeds regulatory requirements. Additional information is provided in the 2015 Nobleton Drinking Water System Annual Report available online at www.york.ca/drinkingwater.

The Nobleton Water System is restricted to the limits provided in the Permit to Take Water 0550-9PPRJ9 and the Drinking Water Works Permit 013-205. In 2015, Nobleton's production wells operated within the permitted daily and annual withdrawal limits. Additional information is provided in the *York Region 2015 Drinking Water System Summary Report*.

The Region's water treatment systems are complex and continuously monitored with advanced computer systems. There are approximately 180 critical control points under the Drinking Water Quality Management Standard (DWQMS) which are closely monitored with a series of alarms and controls to ensure high quality water is delivered to our customers. York Region's water operators are certified and highly trained on operation of treatment systems to be able to respond to potential issues that may occur and to meet regulatory requirements.

York Region is committed to continuously improving its drinking water systems by maintaining ISO 9001 certification and operating a Drinking Water Quality Management Standard. The Region uses its Integrated Management System to ensure compliance with these standards and drive continuous improvement in the system.

Baseline LOS Commitment - Wastewater System

The Nobleton wastewater system was designed based on a per capita wastewater generation rate of 446 Lpcd.

York Region has an Environmental Compliance Approval (ECA No. 5287-9GGMVA) from the Ministry of the Environment and Climate Change (MOECC) for Nobleton Water Resource Recovery Facility and Sewage Pumping Station. The ECA outlines the rated capacity of the system as well as final effluent objectives and limits. Additional information is provided in the Nobleton Water Pollution Control Plant Environmental Compliance Approval (ECA) Annual Wastewater Performance Report – 2015.

Effluent quality assurance or control measures currently in place include an extensive sampling program and controls required by the ISO 14001 Environmental Management Standard, captured by the IMS. As part of the IMS, effluent quality and system performance is monitored and reported to Management on a monthly basis.

Levels of Service Review

Through the Water and

Wastewater Asset Management Plan, York Region will be expanding its use of levels of service as a tool to support infrastructure investment decisions. In addition, a risk-based asset condition assessment strategy will be developed to inform a cost effective and prioritized condition assessment program that enhance asset investment decision making process and, in turn, level of service.

4) Asset Management Strategy

The asset management strategy is a systematic process to manage the lifecycle of assets with the objective of optimizing the cost of asset ownership while delivering expected levels of service with acceptable levels of risk. This is achieved through integration of asset management processes and principles with business and financial planning to make empirically based, transparent, repeatable and proactive decisions.

Development of Water & Wastewater Asset Management Plans is underway with completion planned in early 2017. As part of these plans, key initiatives will be defined and further developed including:

- Developing costing methodologies for non-capital OMI (operations, maintenance and inspection) asset-related lifecycle costs
- Determining risk-based frequency of asset condition assessments and identifying appropriate technology and analysis options
- Improving assessment of long term financial needs through establishment of a continuous improvement framework that incorporating better costing tool, risk analysis, and levels of service Identifying lifecycle needs and lifecycle management principles for each major asset type
- Documenting and improving decision making frameworks including identification and management of supporting data

Alignment with the Region's 2015 - 2019 Strategic Plan

Development of an asset management strategy aligns with the Region's 2015 – 2019 Strategic Plan objective of Stewardship of the Region's Assets. Asset management planning will support key components of infrastructure asset management including the development of decision making frameworks and a strategy to ensure long term sustainable delivery of water and wastewater services.

Long Term Renewal Forecasting Framework

York Region's long term asset management strategy relates the renewal of assets to when they reach the end of their useful life. The remaining useful life of each asset is tied to the asset's lifecycle category, age, and condition assessment results. Figure 4 summarizes the process involved in producing the Long Term Renewal Plan.

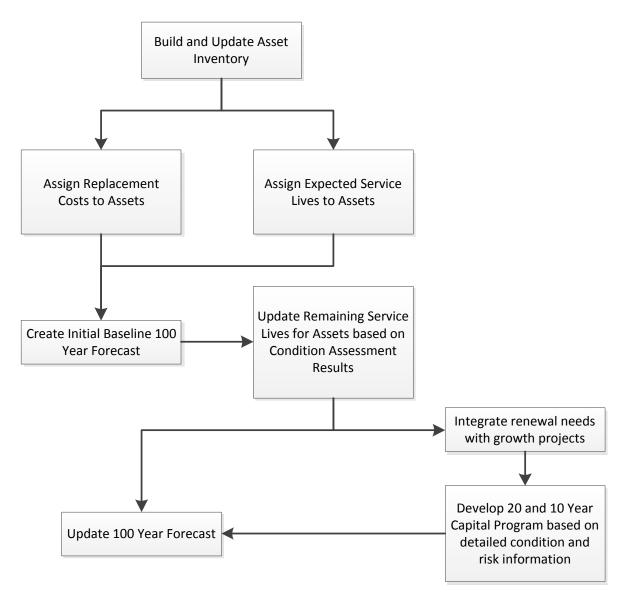


Figure 4: Long Term Forecasting Process Diagram

5) Financing Strategy

Long Term Renewal Forecast

A long term (100-year) expenditure forecast for both water and wastewater assets has been developed and is updated on an annual basis as part of the budget process. In 2015, a major update is completed through incorporating the results of the asset replacement value review, and has been used to support the 2015 rate study.

Figure 5 illustrates Nobleton's 100 year expenditure forecast. As illustrated in the forecast below, wastewater assets in the village contribute to the majority of the long term costs. The peaks near 2040, 2070, and 2110 correspond to major renewal works projected associated with the Nobleton wastewater system.

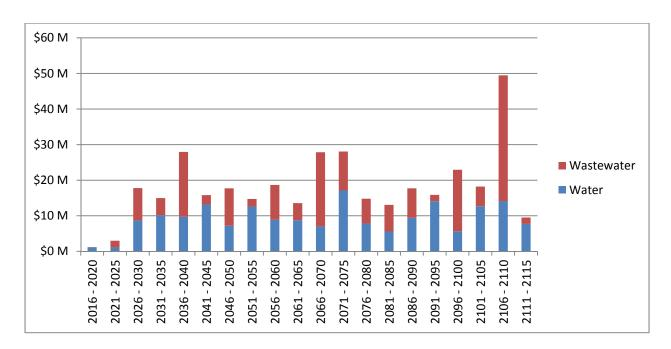


Figure 5: Nobleton System Long Term Expenditure Forecast

Funding

Rehabilitation and replacement needs of existing infrastructure are funded through water and wastewater water rates. The 2016 to 2021 water and wastewater rates were approved by Council in October 2015. The recommended rates will achieve full cost recovery and provide the necessary funding to support long term asset rehabilitation, replacement, condition assessment and operating needs, which is critical to the long-term financial sustainability of water and wastewater services in York Region.