



Your community, your say.

## Agenda Transportation Master Plan Advisory Task Force

November 26, 2015
1:00 p.m.
Committee Room A
York Region Administrative Centre
17250 Yonge Street
Newmarket, Ontario
Quorum: 5

Page No.

- A. Disclosures of Interest
- B. Meeting Objectives and Overview 1:00 p.m.

Daniel Kostopoulos, Commissioner of Transportation Services

C. Context Setting – 1:10 p.m.

Mary-Frances Turner, President of York Region Rapid Transit Corporation

- D. Keynote Presentation 1:25 p.m.
  - D.1 How do we change travel behaviour?

Professor Dilip Soman, University of Toronto

E. The Foundation – 2:05 p.m.

Sandra Malcic, Manager, Policy and Environment

• Existing Regional Official Plan policies supporting the TMP

#### F. Policy Review and Discussion – 2:15 p.m.

Angela Gibson, Head, Performance Monitoring and Research Stephen Collins, Director, Infrastructure Management and PMO

- What we heard
- Clarification of policy / update
- Linkage to objectives
- Discussion

#### G. Next Steps – 3:45 p.m.

Daniel Kostopoulos, Commissioner of Transportation Services

- H. Other Business
- I. Adjournment

## Transportation Master Plan Advisory Task Force





Your community, your say.







#### **Building on our Strong Foundation**



## **Meeting Overview**

- Consultation Summary
- Context Setting
- The Last Mile
- The Foundation:
   Regional Official Plan Policies
- Proposed Policy Direction
- Next Steps









## **Consultation Summary**

#### TMP Exposure (users/visitors)

90,785



Facebook Reach

18,364



LinkedIn Impressions

5,356



TMP Website

3,000<sup>\*</sup>



GO Station Pop Ups

1,800<sup>\*</sup>



**Outreach Booths** 

313



Open House

165



Twitter Retweets

95



Instagram Likes

7



Rounds of Newspaper and E-mail Ads

#### TMP Feedback (respondents)

1,944



Online Survey

107



Open House Vision Board Posts

**54** 



Open House Comment Sheets

33



Accessible Online Survey

Reached 100,000 people and over 2,000 people provided feedback





<sup>\*</sup> Numbers approximate

## **Refreshing the TMP Objectives**

- Create a World Class Transit System
- Develop a Road Network fit for the Future
- **1** Integrate Active Transportation in Urban Areas
- Maximize the potential of employment areas
- **6** Making the "Last Mile" work











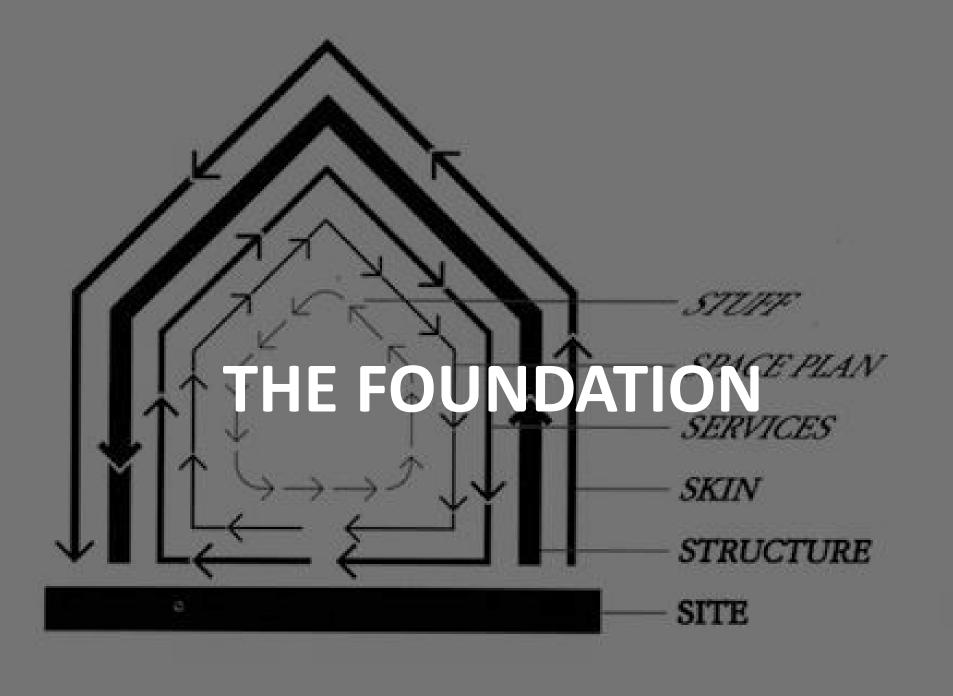


## The Last Mile: How do we get there?










## **Regional Official Plan**

#### **Chapter 5: An Urbanizing Region**















## **Regional Official Plan**

#### **Chapter 7: Servicing our Population**












## Responding to the evolution in mobility















## **Evolution of Policy Principles**



## Finer grid street network



**Corridor evolution** 



**Commuter parking management** 



**Goods movement** 



**Boulevard jurisdiction** 



#### **Finer Grid Street Network: Recommendations**

- 1. Region to design, construct and maintain midblock crossings over 400-series Hwys
- 2. Region to design and construct off-ramp extensions at Hwy interchanges, local municipalities to operate
- 3. Region to assist area municipalities to complete missing links in collector road network and develop Arterial Road Classification Study

Finer grid street network policy development supported by municipal staff





## **Finer Grid Street Network: Links to Objectives**



#### **Transportation Master Plan**

- Create a World Class Transit System
- Develop a Road Network Fit for the Future
- Integrate Active Transportation in Urban Areas
- Maximize the Potential of employment areas

#### **Regional Official Plan**

- To create high-quality, sustainable communities
- To ensure the Region's new community areas prioritize people, sustainability and livability
- To ensure streets support all modes of transportation including walking, cycling, transit, automobile use, and the efficient movement of goods
- To plan and protect future urban and rural streets to accommodate transportation demands








#### **Corridor Evolution: Recommendations**

- Region to ensure roads are planned for more than single occupant vehicles
- Region to develop criteria and thresholds to guide future
   High Occupancy Vehicle (HOV), High Occupancy Toll
   (HOT) and Reserve Bus lanes





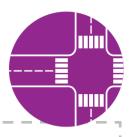


The objective is to maximize people moving capacity of Regional corridors





## **Corridor Evolution: Links to Objectives**



#### **Transportation Master Plan**

- Create a World Class Transit System
- Develop a Road Network Fit for the Future

#### **Region Official Plan**

- To create high-quality, sustainable communities
- To provide transit service that is convenient and accessible to all residents and workers of York Region
- To ensure streets support all modes of transportation including walking, cycling, transit, automobile use, and the efficient movement of goods
- To plan and protect future urban and rural streets to accommodate transportation demands







#### **Commuter Parking Management: Recommendations**

# P

## Region to develop a Regional Parking Strategy

- Coordinate with Metrolinx and MTO for new commuter parking lots and freeway express transit lanes to reduce congestion
- Develop governance and finance models
- Identify pilot projects for paid parking
- Refine on-street parking policy









Municipal staff wish to collaborate in the development of Parking Strategy





#### **Commuter Parking Management: Links to Objectives**



#### **Transportation Master Plan**

- Create a World Class Transit System
- Maximize the Potential of employment areas

#### **Regional Official Plan**

- To create high-quality, sustainable communities
- To ensure the Region's new community areas prioritize people, sustainability and livability
- To reduce automobile dependence by enhancing opportunities for residents and workers to walk, cycle, take transit and carpool








#### **Goods Movement: Recommendations**

## Region to develop a Goods Movement Strategy

- Designate a Strategic Goods Movement Network
- Develop a comprehensive policy
- Investigate off-peak delivery potential
- Engage key industry stakeholders







Municipal staff supportive of a goods movement hierarchy





## **Goods Movement: Links to Objectives**



#### **Transportation Master Plan**

Maximize the Potential of employment areas

#### **Regional Official Plan**

- To ensure streets support all modes of transportation including walking, cycling, transit, automobile use, and the efficient movement of goods
- To promote a linked and efficient network for goods movement that supports economic vitality and minimizes conflicts with sensitive land uses







#### **Boulevard Jurisdiction: Recommendations**



## Region to assume <u>full</u> jurisdictional responsibility for all boulevard elements within Regional right-of-way







Municipal staff supportive of Regional jurisdiction over boulevard elements





## **Boulevard Jurisdiction: Links to Objectives**



#### **Transportation Master Plan**

- Create a World Class Transit System
- Integrate Active Transportation in Urban Area
- Making the last mile work

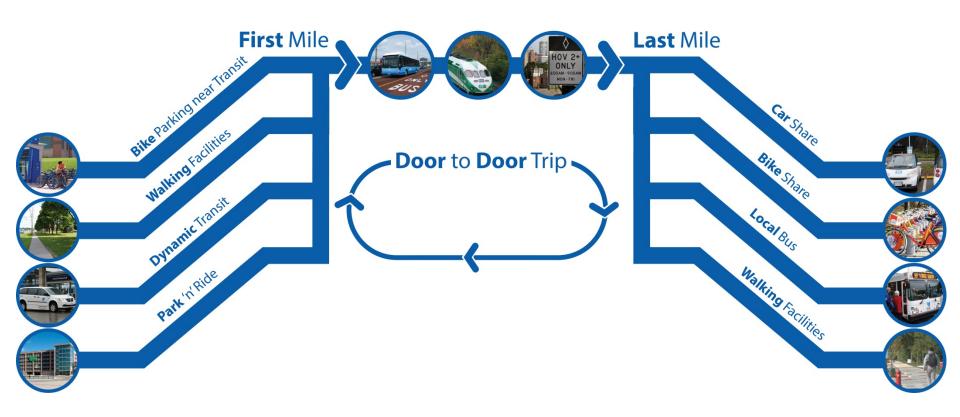
#### **Regional Official Plan**

- To create high-quality, sustainable communities
- To achieve attractive and vibrant urban Regional Corridors that link Regional Centres
- To ensure the Region's new community areas prioritize people, sustainability and livability
- To create an active transportation system and programs that encourage walking, cycling and the use of public transit
- To ensure streets support all modes of transportation including walking, cycling, transit, automobile use, and the efficient movement of goods





## Making the last mile work

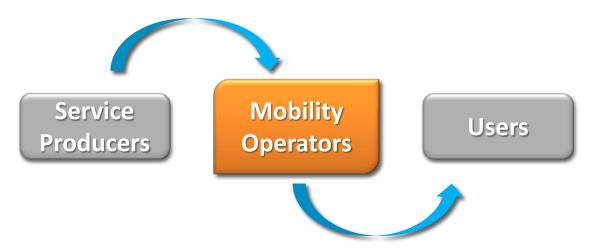






## Making the last mile work: Mobility as a Service

 "MaaS" model - major mobility needs are met over one interface and are offered by a service provider (Mobility Operators)

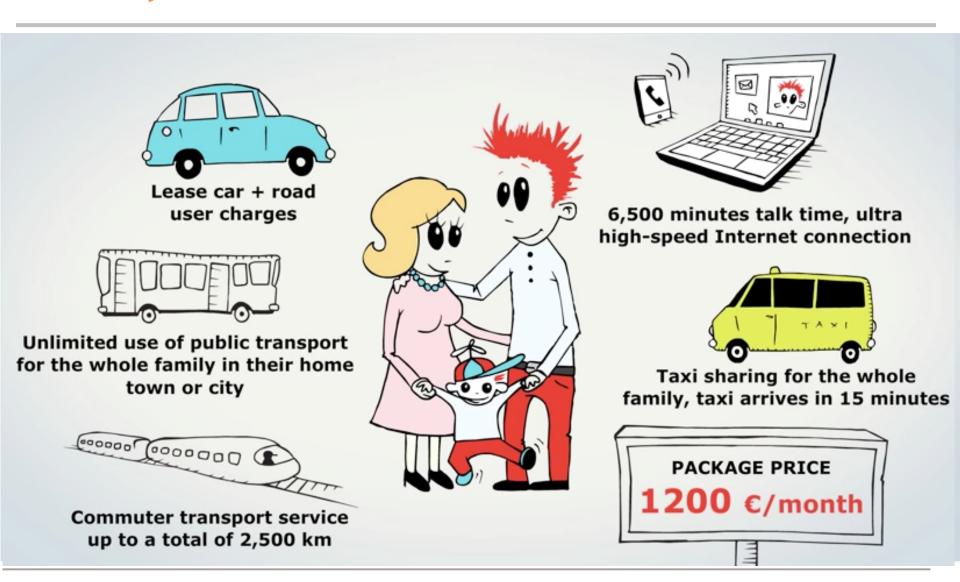


 Combines transportation infrastructure, transportation services, transport information and payment services





## **Mobility as a Service**







## **Mobility as a Service: Emerging Trends**

#### **Mobi-Prize**

Incent innovators and entrepreneurs to present exciting solutions

#### **Transportation Camp**

 Unconference to raise awareness of opportunities in technology

#### **Request for Proposal**

 Invite experts to present tailored solutions to meet the Region's needs and objectives





## Transportation Master Plan Advisory Task Force



Your community, your say.

## **Questions or Comments?**





## **Network Integration**

The focus for the next

## Transportation Master Plan

will be to build a connected network.











Transit

Increased Road Capacity Pedestrians Cycling Carpooling

Transportation Master Plan To learn more, visit york.ca/tmp







#### **Public Information Centres Schedule**

Municipality	Location	Date and Time
Town of Richmond Hill	York Region South Services Centre 50 High Tech Road	December 1, 2015 6 p.m. to 9 p.m.
City of Markham	Angus Glen Community Centre 3990 Major Mackenzie Drive East	December 3, 2015 6 p.m. to 9 p.m.
City of Vaughan	Vellore Town Hall 9541 Weston Road	December 8, 2015 6 p.m. to 9 p.m.
Town of Newmarket	Ray Twinney Recreation Complex 100 Eagle St West	December 17, 2015 6 p.m. to 9 p.m.





## **Future TMP Task Force Meetings**

Timeline	Purpose	
January 2016	Draft Network Alternatives	
February 2016	Funding Strategies	
April 2016	Draft Transportation Master Plan	





## Transportation Master Plan Advisory Task Force



Your community, your say.

Thank you!



