

#### LAND ACKNOWLEDGEMENT

"We acknowledge the land we are meeting on today is the traditional territory of many First Nations, including the Chippewas of Georgina Island and the Mississaugas of the Credit. These lands are now home to many diverse Indigenous peoples.

We also acknowledge that York Region falls under Treaty 13 with the Mississaugas of the Credit and the Williams Treaties with several Mississauga and Chippewas First Nations."

## ENGAGEMENT GUIDELINES








**Muted** 



Question and Answer Chat Box



**Closed Captions** 


**CONTACT US AT:** york.ca/tmp

## **MEETING OVERVIEW**

- Presentation on the Transportation Master Plan Update
- 2. Interactive Session: Have your say!
- 3. Next Steps

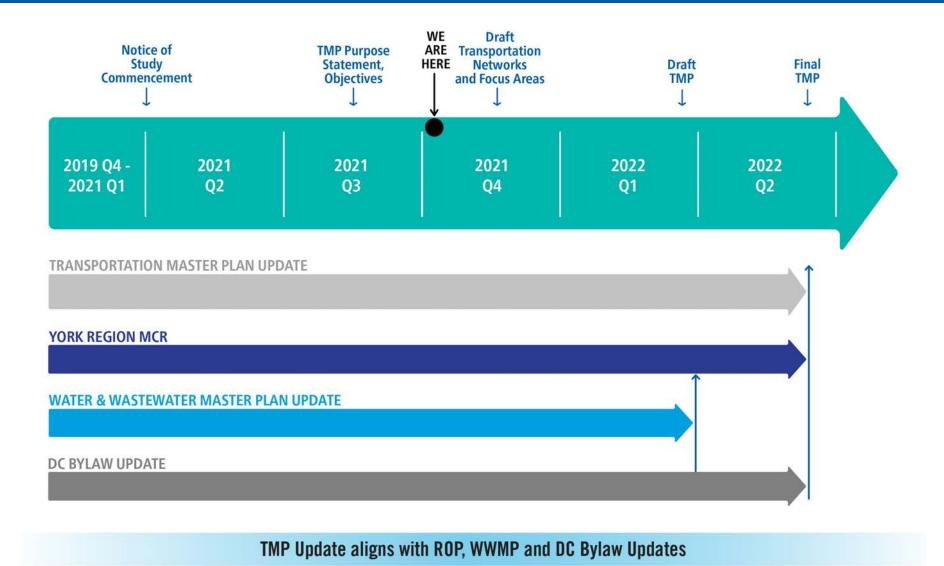


# WELCOME AND MEET THE TEAM



## YORK REGION TRANSPORTATION MASTER PLAN UPDATE

## TMP PROJECT OVERVIEW AND TARGET SCHEDULE



Please note that this timeline is subject to change


## PROCESS FOR DELIVERING THE TMP

PHASE 1
Discover
January to July 2021



**WE ARE HERE** 

PHASE 2
Explore
July to December 2021



PHASE 3
Reveal
January to June 2022



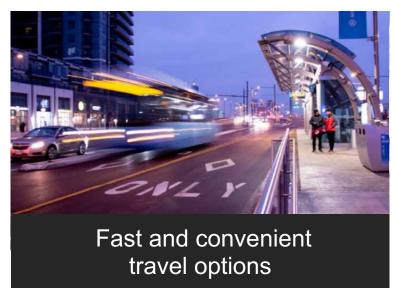
## WHAT WE HEARD IN PHASE ONE













## PROPOSED 2051 TRANSPORTATION NETWORKS

## PROPOSED 2051 REGIONAL ROAD CYCLING NETWORK



#### **GUIDELINES:**

- Enhance safety
- Provide connections to other systems
- Align with Pedestrian and Cycling Planning and Design Guidelines

#### **LEGEND**

#### **Existing Network\***

Dedicated/Separated Facilities

(Protected Bike Lane, Shared Path in Boulevard, Bike Lane)

#### **Proposed Cycling Facilities**

Cycling facility to be determined in consultation with Pedestrian and Cycling Planning and Design Guidelines

#### **BASE MAP INFORMATION**

P

Provincial Freeway

-0

Provincial Highway


\_\_\_\_

Road

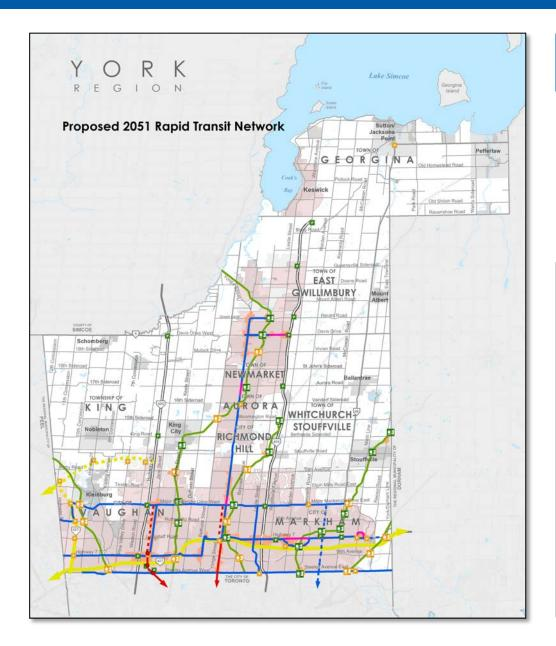
Railway

## PROPOSED 2051 REGIONAL TRAIL NETWORK



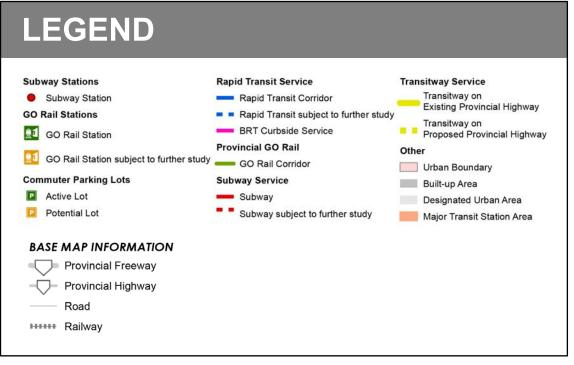


#### PROPOSED 2051 RAPID TRANSIT NETWORK

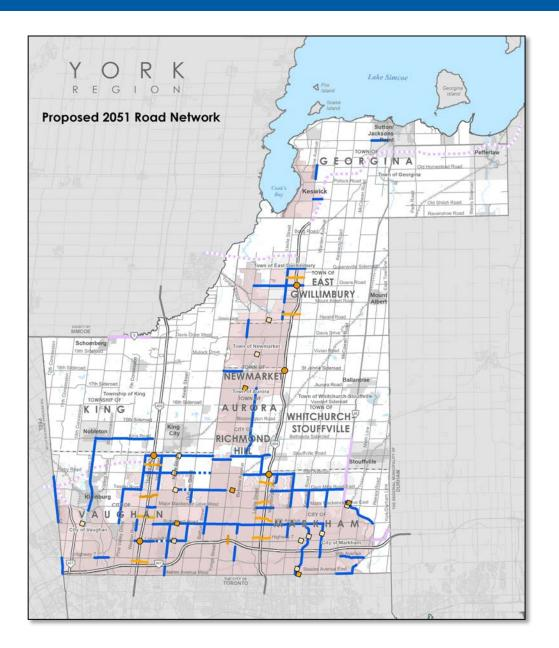


#### **GUIDELINES:**

- Alignment with provincial plans
- Protect additional corridors
- Infrastructure focused

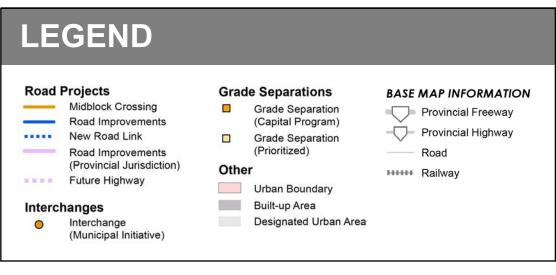


#### PROPOSED 2051 ROAD NETWORK



#### **GUIDELINES:**

- Prioritizes investments to maximize the benefit to travellers and connecting communities
- Recognizes financial realities for both today and into the future
- Informed by the Region's priority setting process



#### PROPOSED FOCUS AREAS

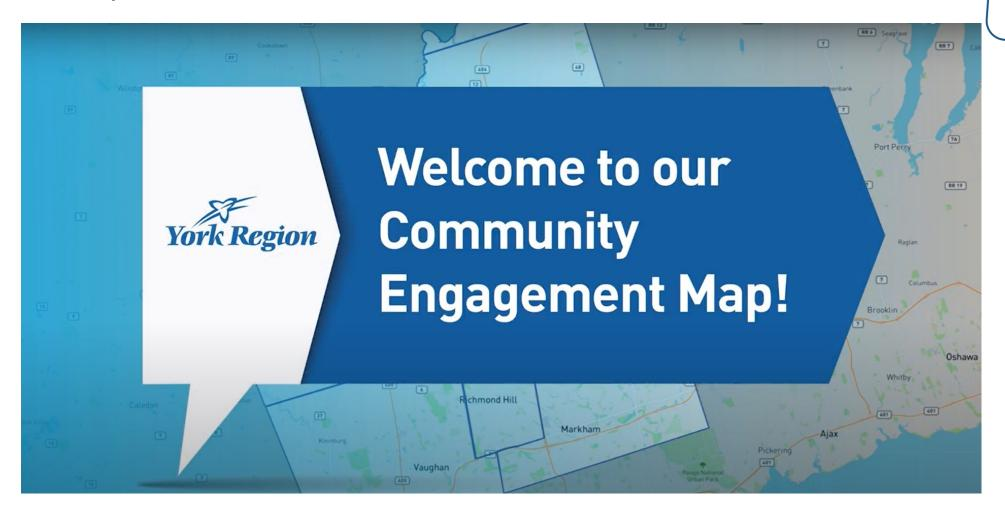
- 1. **Safety** for all travellers
- 2. **Transportation equity** providing transportation options that fit all lifestyles and abilities
- 3. **Reduce car travel -** especially during rush hours
- 4. Financial and environmental sustainability
- 5. Review the role and function of **Regional corridors**



# SOCIAL PINPOINT: HAVE YOUR SAY!

## SHARE YOUR THOUGHTS ON:

- Proposed 2051 Transportation Networks
- Proposed Focus Areas





## INTRODUCING SOCIAL PINPOINT

# IN CLOSING

## **CLOSING REMARKS**

- Building on what we've heard from our partners, stakeholders and the public
- Designed to meet the needs of all travellers
- Proposed maps, focus areas are still in draft form
- o We continue to collect your feedback!



#### **NEXT STEPS**



- Post materials from tonight's public information centre on york.ca/TMP
- Report to Regional Council with the TMP Proposed 2051 Transportation Networks and Focus Areas
- Host a third Public Information
   Centre to present the Draft Plan

LEARN MORE ABOUT THE TRANSPORTATION MASTER PLAN UPDATE

transportation@york.ca
york.ca/TMP

# THANK YOU

