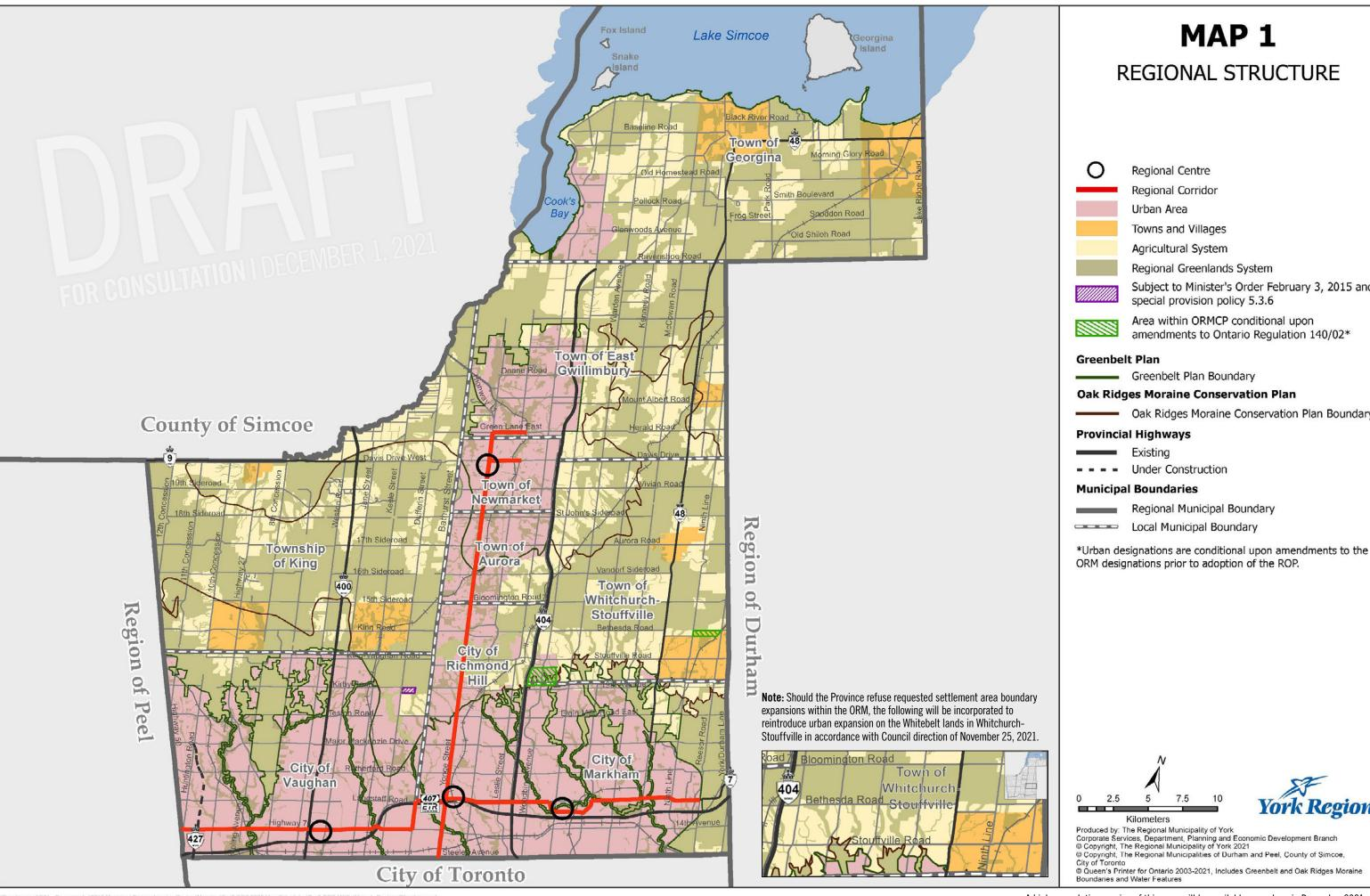
MAPS and FIGURES

MAP 1	REGIONAL STRUCTURE
MAP 1A	LAND USE DESIGNATIONS
MAP 1B	URBAN SYSTEM OVERLAYS
MAP 1C	PROVINCIAL OAK RIDGES MORAINE CONSERVATION and GREENBELT PLAN DESIGNATIONS
MAP 2	REGIONAL GREENLANDS SYSTEM
MAP 3	AREAS OF NATURAL AND SCIENTIFIC INTEREST
MAP 4	KEY HYDROLOGIC FEATURES
MAP 5	WOODLANDS
MAP 6	WELLHEAD PROTECTION AREAS and INTAKE PROTECTION ZONES
MAP 7	VULNERABLE AQUIFERS within THE OAK RIDGES MORAINE CONSERVATION
	PLAN AREA and CLEAN WATER ACT
MAP 8	MINERAL AGGREGATE RESOURCE AREAS
MAP 9A	RECREATIONAL TRAIL NETWORK
MAP 9B	REGIONAL CYCLING NETWORK
MAP 10	RAPID TRANSIT NETWORK
MAP 11	STREET NETWORK
MAP 12A	SIGNIFICANT GROUNDWATER RECHARGE AREAS and RECHARGE MANAGEMENT AREAS
MAP 12B	SIGNIFICANT SURFACE WATER CONTRIBUTION AREAS and ECOLOGICALLY SIGNIFICANT GROUNDWATER RECHARGE AREAS

FIGURE 1 OAK RIDGES MORAINE LANDFORM CONSERVATION AREA

Higher resolution versions of these maps will be available on york.ca in December 2021.



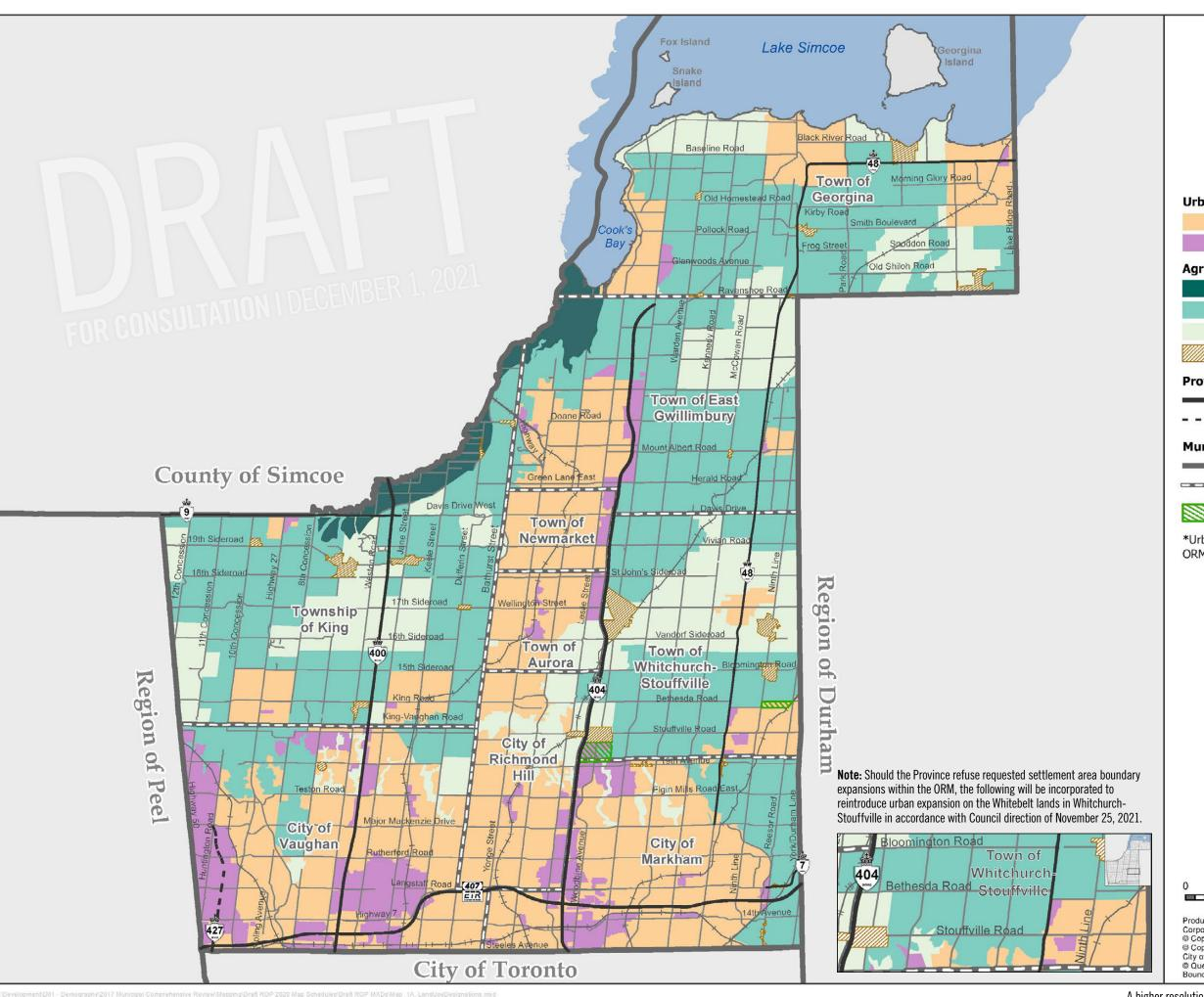


MAP 1

REGIONAL STRUCTURE







MAP 1A

LAND USE DESIGNATIONS

Urban System

Community Area **Employment Area**

Agricultural System

Holland Marsh Specialty Crop Area

Agricultural Area

Rural Area Hamlet

Provincial Highways

Existing

- - - Under Construction

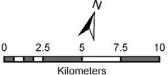
Municipal Boundaries

Regional Municipal Boundary

Local Municipal Boundary

Area within ORMCP conditional upon amendments to Ontario Regulation 140/02*

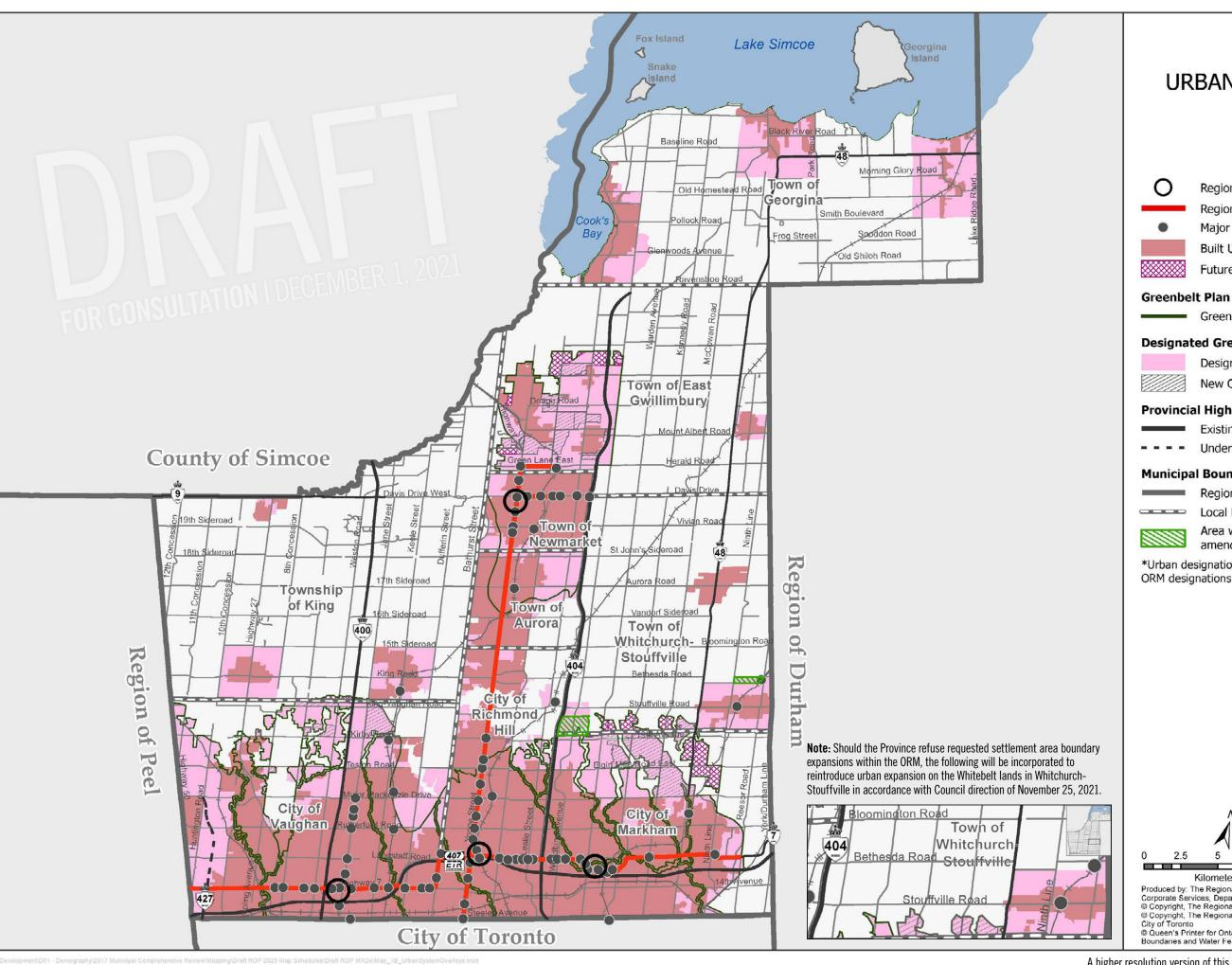
*Urban designations are conditional upon amendments to the ORM designations prior to adoption of the ROP.





Produced by: The Regional Municipality of York
Corporate Services, Department, Planning and Economic Development Branch
© Copyright, The Regional Municipality of York 2021
© Copyright, The Regional Municipalities of Durham and Peel, County of Simcoe,

© Queen's Printer for Ontario 2003-2021, Includes Greenbelt and Oak Ridges Moraine



MAP 1B

URBAN SYSTEM OVERLAYS

Regional Centre



Regional Corridor



Major Transit Station Area



Built Up Area Future Urban Area

Greenbelt Plan Boundary

Designated Greenfield Area



Designated Greenfield Area

New Community Area

Provincial Highways



Existing

= = Under Construction

Municipal Boundaries



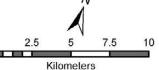
Regional Municipal Boundary

Local Municipal Boundary



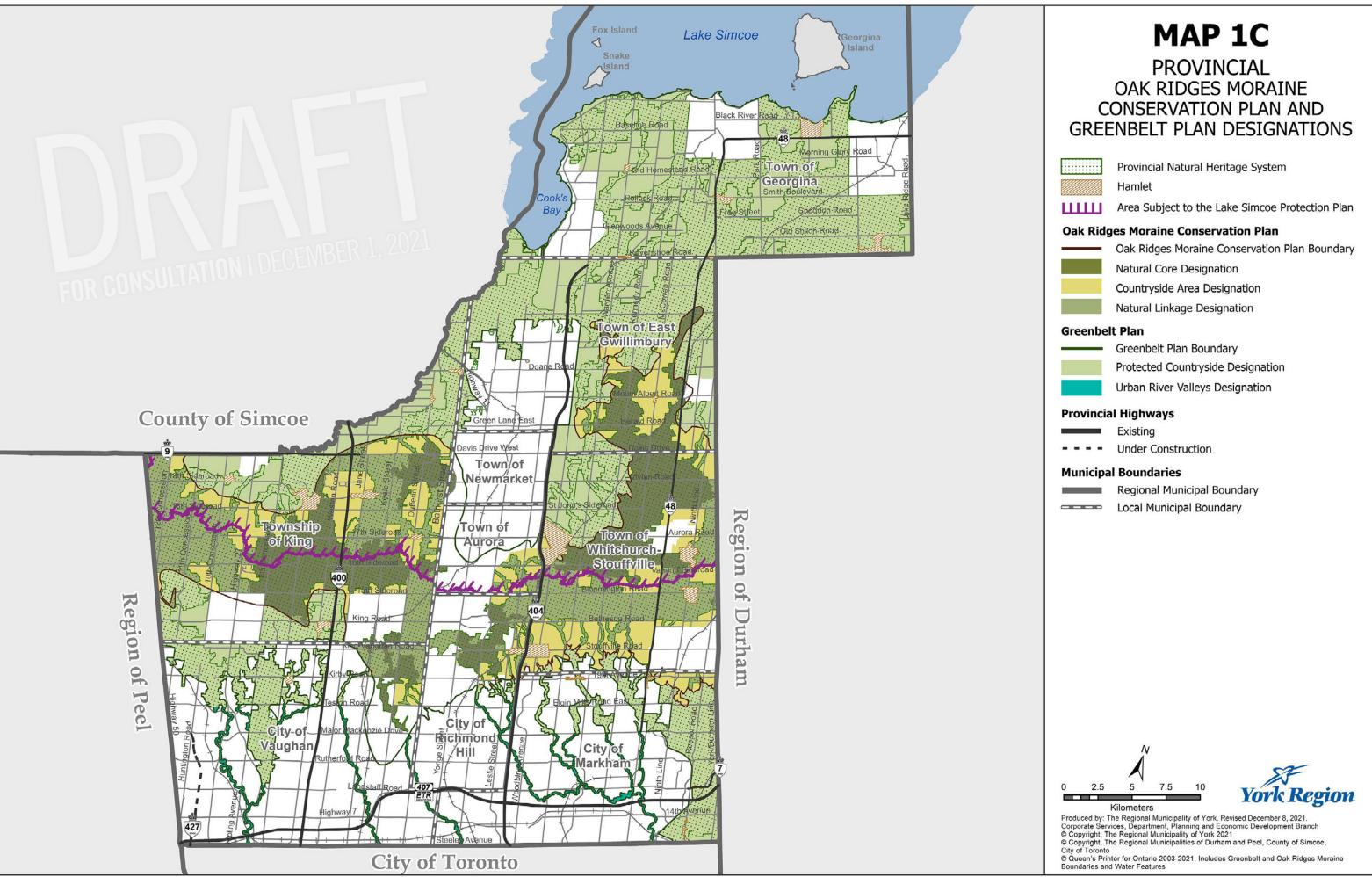
Area within ORMCP conditional upon amendments to Ontario Regulation 140/02*

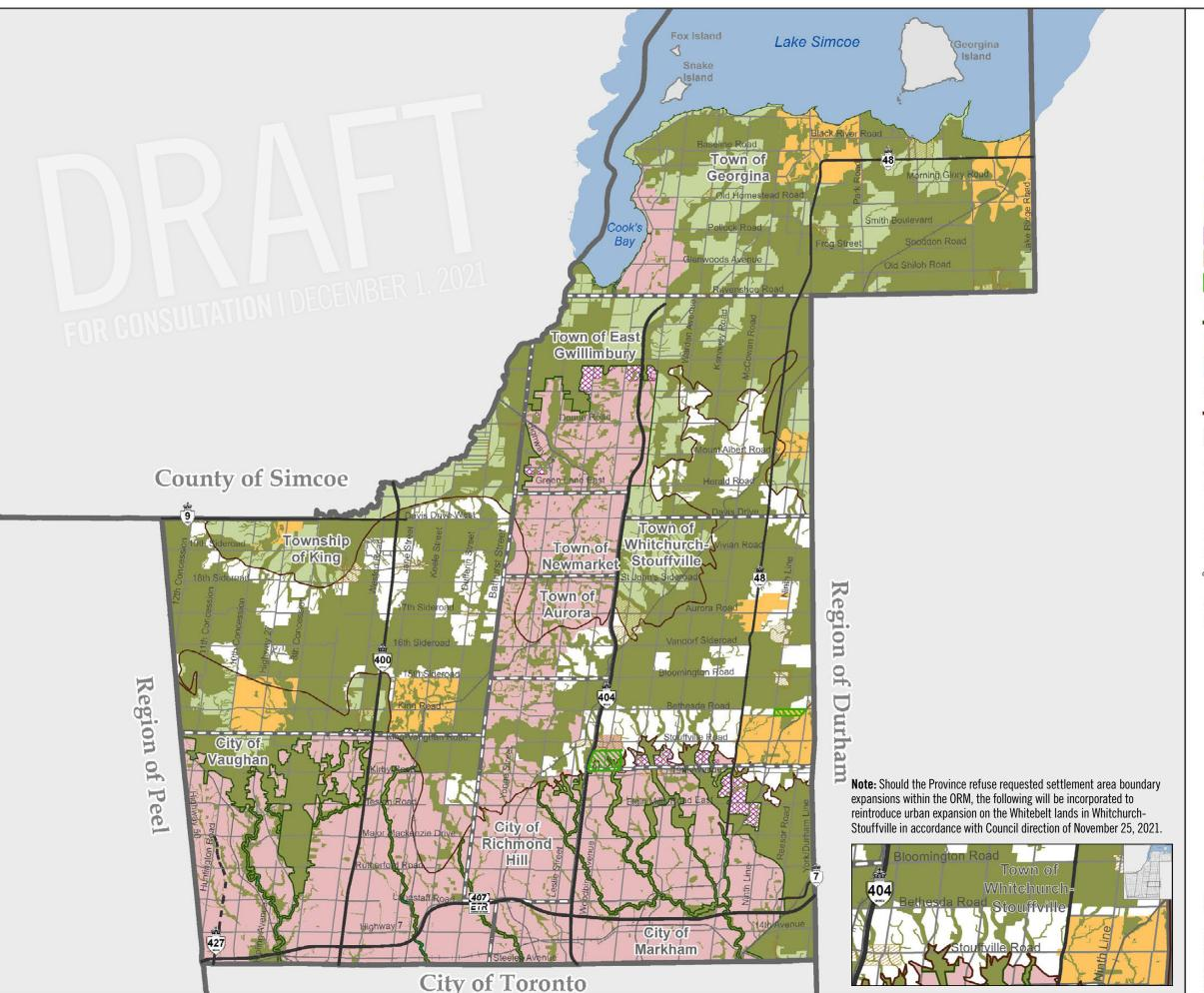
*Urban designations are conditional upon amendments to the ORM designations prior to adoption of the ROP.





Produced by: The Regional Municipality of York
Corporate Services, Department, Planning and Economic Development Branch
© Copyright, The Regional Municipality of York 2021
© Copyright, The Regional Municipalities of Durham and Peel, County of Simcoe, City of Toronto
© Queen's Printer for Ontario 2003-2021, Includes Greenbelt and Oak Ridges Moraine





MAP 2

REGIONAL GREENLANDS SYSTEM

Regional Greenlands System

Urban Area

Towns and Villages

Future Urban Area

Hamlets

Area within ORMCP conditional upon amendments to Ontario Regulation 140/02*

Greenbelt Plan

Greenbelt Plan Boundary

Protected Countryside

Urban River Valley

Oak Ridges Moraine Conservation Plan

Oak Ridges Moraine Conservation Plan Boundary

Countryside

Provincial Highways

Existing

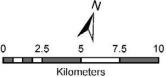
- - - Under Construction

Municipal Boundaries

Regional Municipal Boundary

Local Municipal Boundary

*Urban designations are conditional upon amendments to the ORM designations prior to adoption of the ROP.

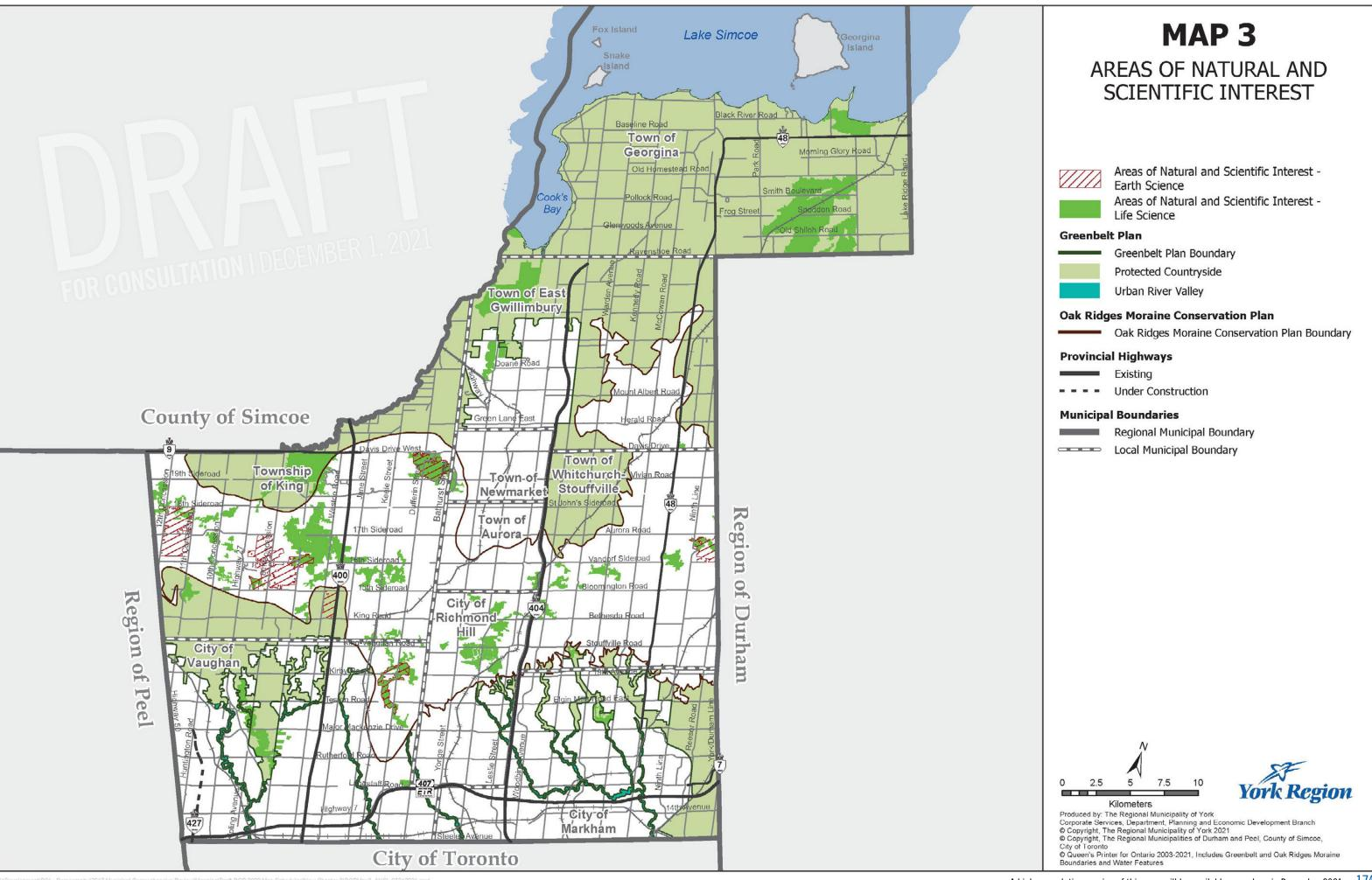


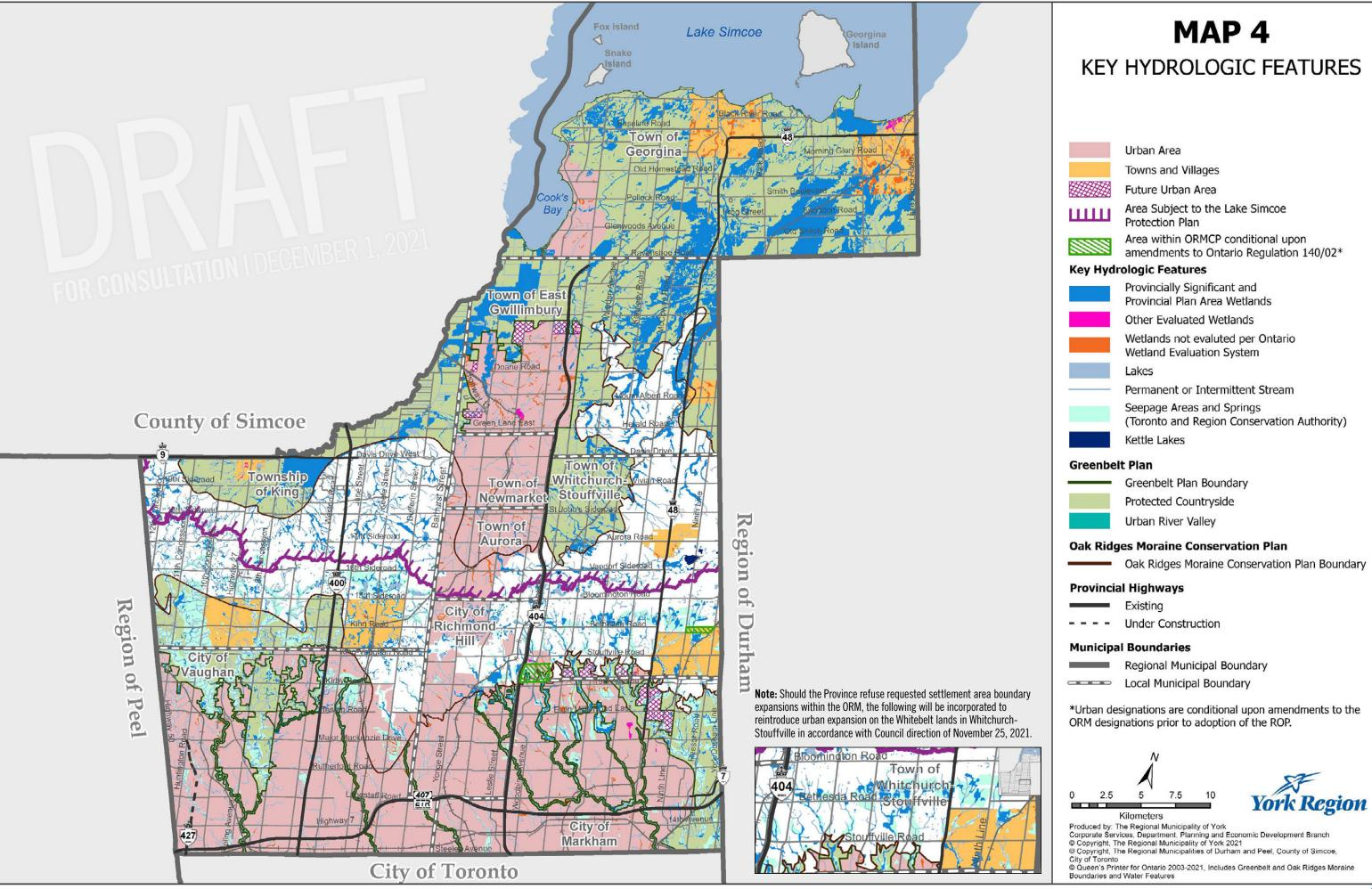


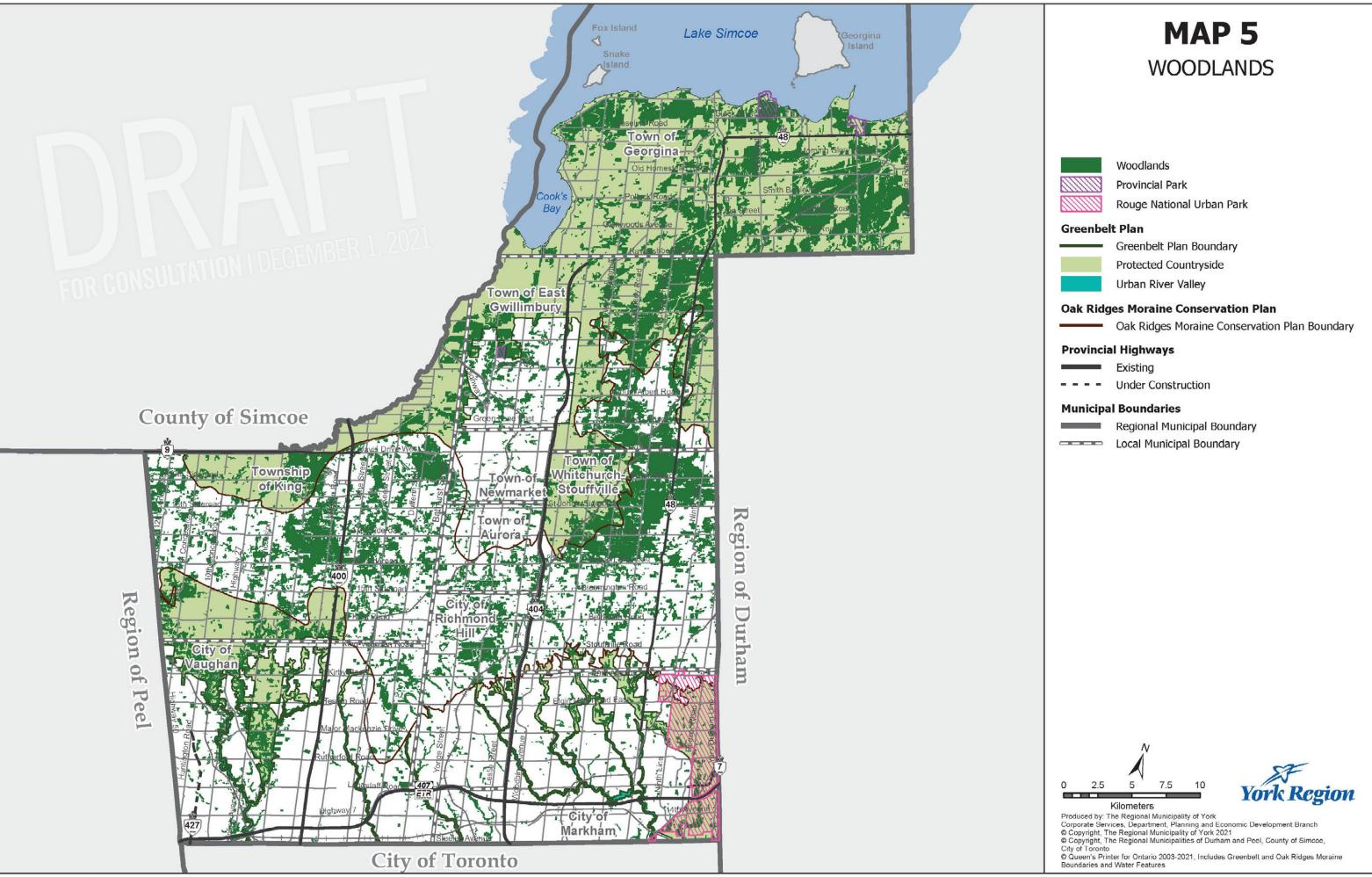
Produced by: The Regional Municipality of York
Corporate Services, Department, Planning and Economic Development Branch
© Copyright, The Regional Municipality of York 2021
© Copyright, The Regional Municipalities of Durham and Peel, County of Simcoe,

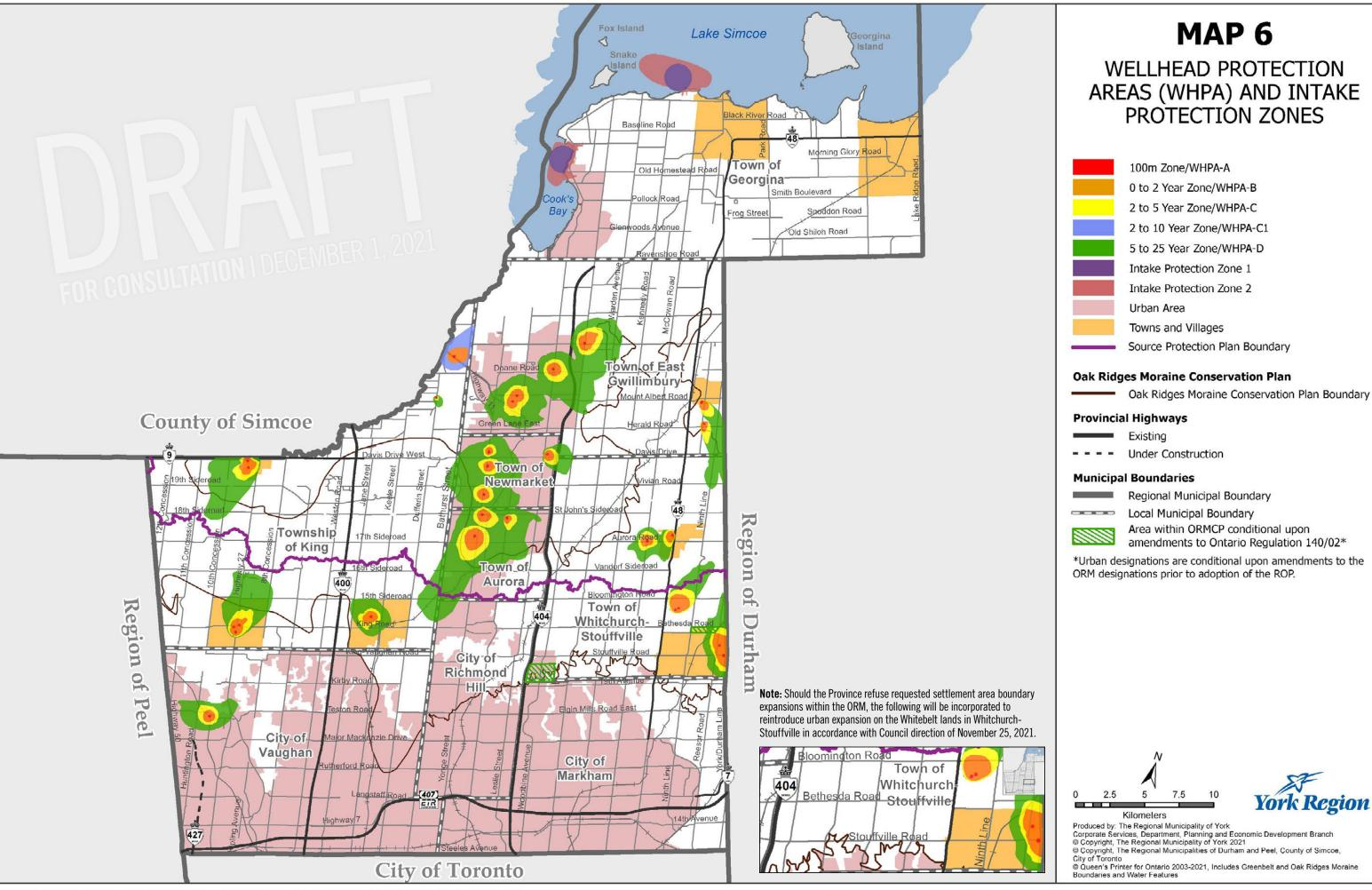
City of Toronto

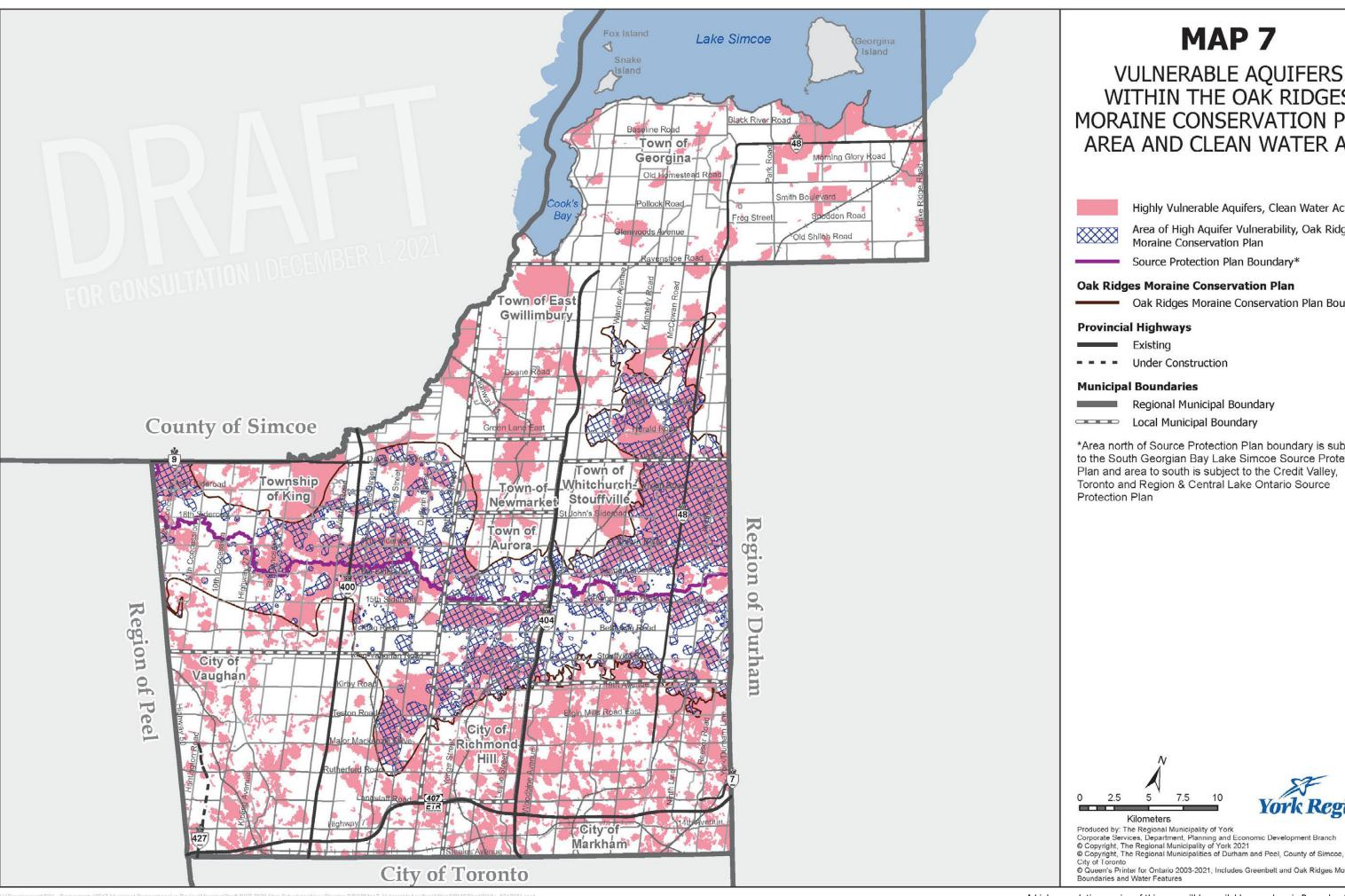
© Queen's Printer for Ontario 2003-2021, Includes Greenbelt and Oak Ridges Moraine











MAP 7

VULNERABLE AQUIFERS WITHIN THE OAK RIDGES MORAINE CONSERVATION PLAN AREA AND CLEAN WATER ACT

Highly Vulnerable Aquifers, Clean Water Act

Area of High Aquifer Vulnerability, Oak Ridges

Source Protection Plan Boundary*

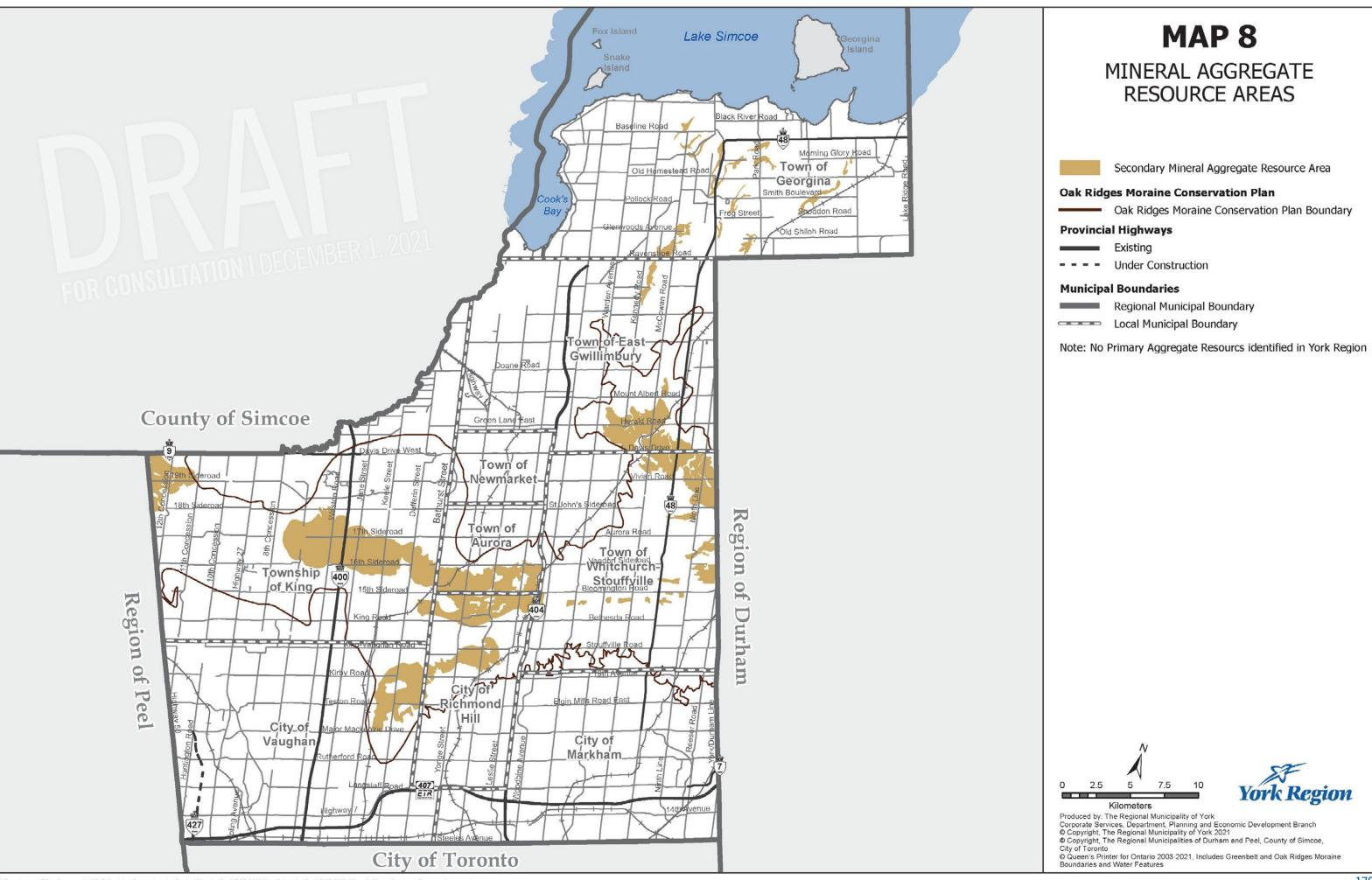
Oak Ridges Moraine Conservation Plan

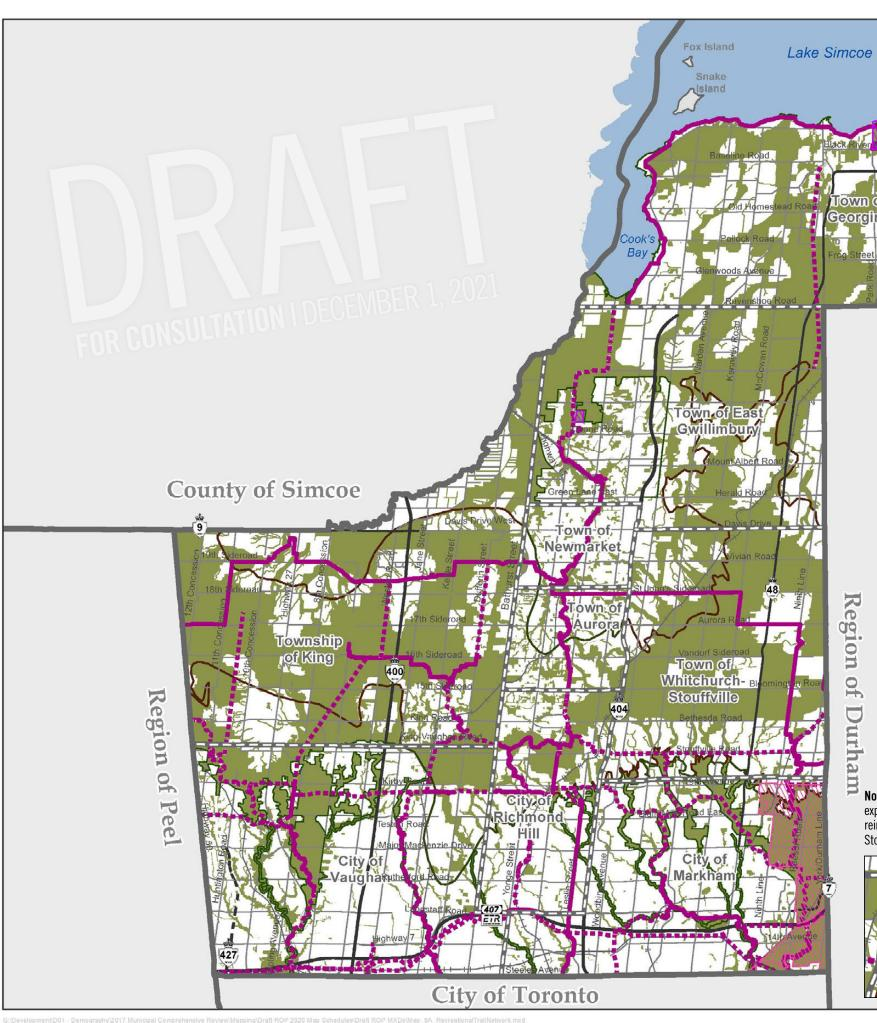
Oak Ridges Moraine Conservation Plan Boundary

*Area north of Source Protection Plan boundary is subject to the South Georgian Bay Lake Simcoe Source Protection Plan and area to south is subject to the Credit Valley, Toronto and Region & Central Lake Ontario Source



© Queen's Printer for Ontario 2003-2021, Includes Greenbelt and Oak Ridges Moraine Boundaries and Water Features





MAP 9A

RECREATIONAL TRAIL NETWORK



Regional Greenlands System



Provincial Park



Rouge National Urban Park

Cycling Network and Facilities

Existing Region-Wide Trail Network

Proposed Region-Wide Trail Network

Greenbelt Plan

Greenbelt Plan Boundary

Greenbelt Plan

Oak Ridges Moraine Conservation Plan Boundary

Provincial Highways

Existing

- - - - Under Construction

Municipal Boundaries

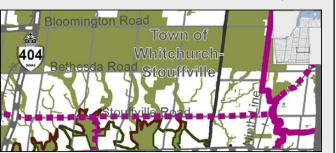
Regional Municipal Boundary

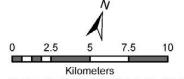
Local Municipal Boundary

Note: Should the Province refuse requested settlement area boundary expansions within the ORM, the following will be incorporated to reintroduce urban expansion on the Whitebelt lands in Whitchurch-Stouffville in accordance with Council direction of November 25, 2021.

Beorgina

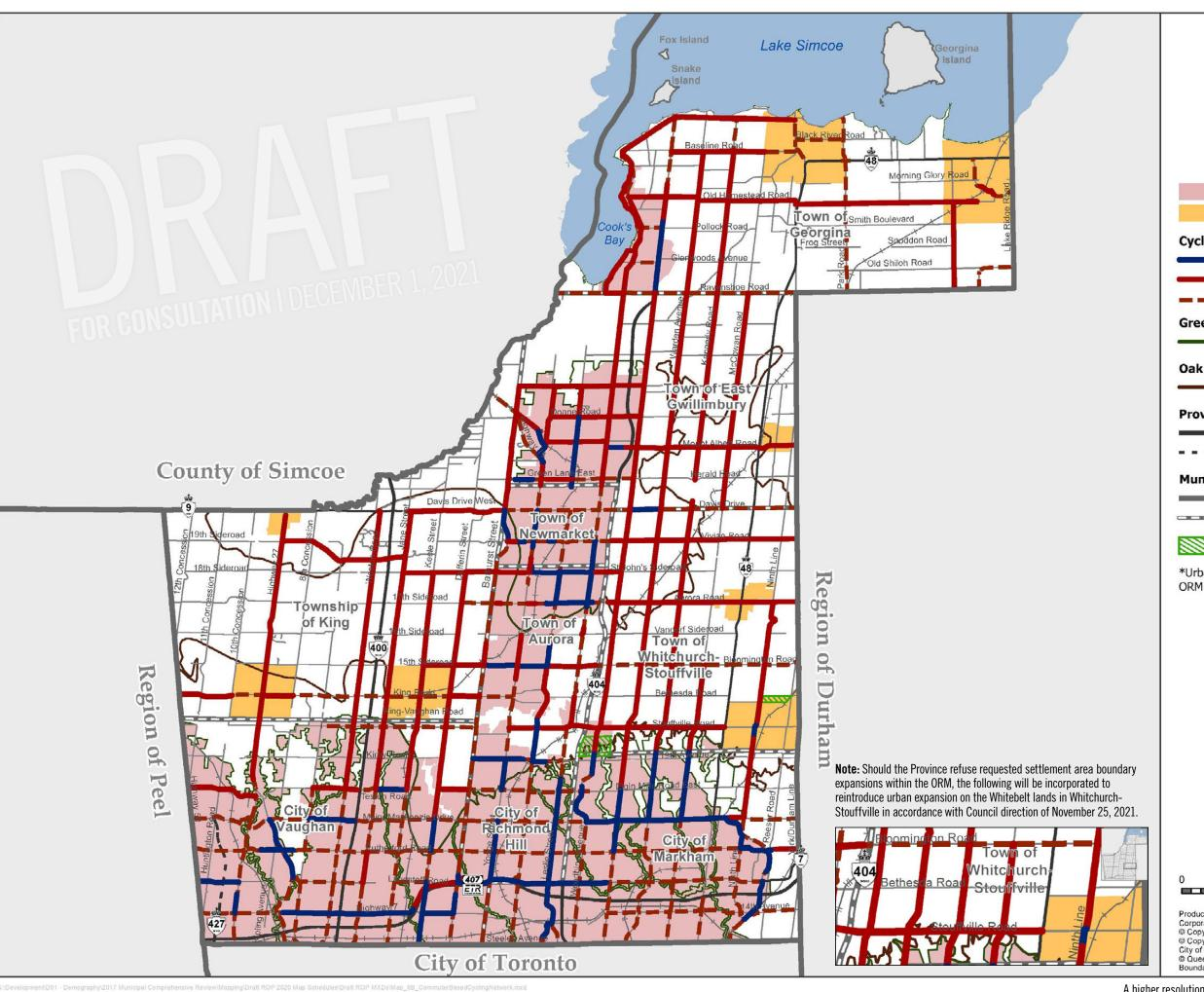
Island







Produced by: The Regional Municipality of York
Corporate Services, Department, Planning and Economic Development Branch
© Copyright, The Regional Municipality of York 2021
© Copyright, The Regional Municipalities of Durham and Peel, County of Simcoe,
City of Toronto
© Queen's Printer for Ontario 2003-2021, Includes Greenbelt and Oak Ridges Moraine
Boundaries and Water Features



MAP 9B

COMMUTER BASED CYCLING NETWORK



Urban Area

Towns and Villages

Cycling Network and Facilities

Dedicated and Separated Cycling Network

Shared Cycling Network

Proposed Cycling Facilities

Greenbelt Plan

Greenbelt Plan Boundary

Oak Ridges Moraine Conservation Plan

Oak Ridges Moraine Conservation Plan Boundary

Provincial Highways

Existing

Under Construction

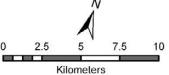
Municipal Boundaries

Regional Municipal Boundary

Local Municipal Boundary

Area within ORMCP conditional upon amendments to Ontario Regulation 140/02*

*Urban designations are conditional upon amendments to the ORM designations prior to adoption of the ROP.





Produced by: The Regional Municipality of York
Corporate Services, Department, Planning and Economic Development Branch
© Copyright, The Regional Municipality of York 2021
© Copyright, The Regional Municipalities of Durham and Peel, County of Simcoe,

City of Toronto
© Queen's Printer for Ontario 2003-2021, Includes Greenbelt and Oak Ridges Moraine

