

Appendix C - Part 1

Online Open House Summary Reports

Accessible formats and communication supports are available upon request:

York Region Transportation, Public Works

Phone: 1-877-464-9675 ext. 75000

TTY: 1-866-512-6228

Email: Transportation@york.ca



Online Open House #1
Summary Report
Warden Avenue and Kennedy Road
Environmental Assessment Studies
between Major Mackenzie Drive and
Elgin Mills Road

The Regional Municipality of York 17250 Yonge Street, Newmarket, Ontario L3Y 6Z1

R.J. Burnside & Associates Limited 292 Speedvale Ave W #20, Guelph, ON N1H 1C4

June 6, 2022 300052314.0000

R.J. Burnside & Associates Limited

Report Prepared By:

Sylvia Waters, B.Sc. Project Administrator

SW:jm

Report Reviewed By:

Deanna De Forest, B.Sc., E.P. Senior Environmental Coordinator Online Open House #1 Summary Report June 6, 2022

Table of Contents

1.0	Introduction and Background	3
2.0	Method of Notification	
3.0	Public Meeting Format	
4.0	Participation	
5.0	Summary of Comments Received	
6.0	Next Steps	10
Table	le	
Table	e 5.1: Participant Comments by Theme	5
	e 5.2: Participants Questions and Project Team Responses	

Appendices

Appendix A Newspaper Advertisement

Appendix B Display Boards Presentation

Appendix C Comment Sheets

1.0 Introduction and Background

The Regional Municipality of York (Region) is conducting Schedule C Municipal Class Environmental Assessment (Class EA) Studies in the City of Markham for improvements to Warden Avenue and Kennedy Road between Major Mackenzie Drive and Elgin Mills Road. These Studies build on the recommendations from the approved 2016 York Region Transportation Master Plan and examine how to complete the identified road and active transportation improvements while lessening environmental impacts.

The 2016 TMP recommended the widening of Warden Avenue and Kennedy Road to 4-lanes, constructed to an urban arterial standard including curb and gutter, active transportation, streetscaping and transit. The recommendations were based on the forecasted traffic volume, which meets the threshold for a 4-lane widening. The recommendations of the 2016 TMP for Kennedy Road and Warden Avenue were reconfirmed as part of the current Municipal Class Environmental Assessments.

The road improvement planning is being carried out in accordance with the Schedule C requirements (Phases one to four) of the Municipal Engineers Association Municipal Class Environmental Assessment document (October 2000, as amended in 2007, 2011 and 2015), which is approved under the Ontario Environmental Assessment Act. The Municipal Class Environmental Assessments have identified three design concepts for Kennedy Road and Warden Avenue based on the preferred solutions from the TMP, including:

Design Concept 1) Widen to 4-lanes with a 3.0 m raised median island with shrubs.

Design Concept 2) Widen to 4-lanes with a 5.0 m raised median island with tree plantings.

Design Concept 3) Widen to 4-lanes without median island.

A key component of the Studies includes consultation with members of the public and stakeholders. This summary report documents the virtual Online Open House, hosted on York Region's website (york.ca/WardenKennedyStudy) from February 24, 2022, to March 24, 2022 and summarizes the notification process, information presented and comments received during the comment period.

2.0 Method of Notification

Details of the date and purpose of the Online Open House were published in the Markham Economist and Sun on February 24, 2022, and March 3, 2022, promoted through a digital advertising campaign through StarMetroland Media from February 24, 2022, to March 24, 2022, and posted to York Region's website. In addition, roadside signs were erected on Warden Avenue and Kennedy Road in both directions,

Online Open House #1 Summary Report June 6, 2022

advertising the Online Open House. A copy of the advertisement is provided in Appendix A. Notification of the Online Open House was also mailed/emailed to regulatory agencies, municipalities, Indigenous communities, businesses, and local residents, who live within the Study Area.

3.0 Public Meeting Format

Given the current provincial government order to limit social interactions to reduce community spread of the COVID-19 virus, the open house was hosted virtually. The Online Open House included a presentation video with recorded commentary posted on the Region's website for the public to view or download anytime during the open house comment period from February 24, 2022, to March 24, 2022. Presentation material described the project, the study process and planning context, existing conditions, the problem or opportunity statement, the preferred solution and the proposed alternative design concepts and identified next steps in the process. A copy of the presentation is provided in Appendix B. Opportunity for the public to provide feedback was made available through an online comment form or by contacting the Project Team with written comments.

The online comment form provided participants the opportunity to provide input into the Studies and asked participants the following questions:

- 1. I am interested in this study because: (select one or more)
- Local resident
- Own a development property
- Own Commercial/Industrial property
- General interest
- Other
- 2. How do you currently travel in this area? (select one or more)
- Drive (motor vehicle)
- Cycle
- Walk
- Transit (bus)
- Other
- 3. Do you have concerns about Warden Avenue or Kennedy Road within the study limits?
- Please provide any comments/questions/suggestions the study team should consider.

4.0 Participation

Online comment forms were received from 24 members of the public through the Region's website during the open house comment period. The project webpage was viewed 1125 times during the Online Open House #1. Copies of the online comment forms are provided in Appendix C.

5.0 Summary of Comments Received

This section provides an overview of the feedback received from participants who submitted comments during the open house comment period. Participant comments are reviewed to provide an understanding of stakeholder interests and opinions and to provide feedback in the evaluation of the preferred solution.

Where identified through the online comment forms, the majority of participants (19 of 24) indicated interest in the project as a local resident, with one resident also indicating owning a commercial/industrial property and three of the residents also indicating a general interest; three participants noted a general interest in the project and two participants indicated "other" interest. None of the participants indicated a development property interest.

The majority (18 of 24) travelled in the area by motor vehicle. Five participants noted both driving and cycling, with one of the five also noting walking and one participant noted travelling only by cycling in the area. No participants answered they travelled by public transit (bus).

A summary of comments received during the Online Open House #1 comment period is provided in Table 5.1 under key themes, including:

- Traffic (speed, flow, signals)
- Safety
- Active transportation
- Impact to the environment, including trees

Table 5.1: Participant Comments by Theme

Theme	Comment	
Traffic (speed, lighting, and signals)	 Concerns regarding cycling traffic and heavy truck traffic including agricultural/farm equipment, blowing snow from open fields during residential construction/farm fields left in this stretch. Concern with too much traffic, consider wider roads and higher speed limits. Preparing for transit in the future is important. 	

Theme	Comment
	 Concern for busy intersections like Major Mackenzie Drive and Markham Road, recommend adding left signal lights for left turns to make flow of traffic easy. Consider having more roundabouts like Stouffville. Widening these roads would be beneficial for traffic. Including traffic lights and streetlights would be beneficial with sidewalks for pedestrians. Focus on the commuter, build for transit. Ensure adequate lanes and traffic controls to avoid future congestion and capacity limits. Limit signalized intersection additions as much as possible, similar to Warden Avenue from 16th Avenue to Major Mackenzie Drive. Too many traffic jams on Kennedy Road and Warden Avenue. Suggest HOV lane on Warden Avenue and extend green traffic
	light longer for north/south traffic.
	It (the study area corridors) should not cater to cars.
Safety	 Not comfortable cycling on-road with high vehicle speeds and without cycling facility. Any additional lanes should be restricted to electric vehicles (buses and shuttles). Turning Markham into a four and six lane highway for cars is backward thinking and inconsistent with "ESG" (Environmental and Social Governance) initiatives. Concern with the speed limits and safety of local residents walking/cycling. Speeding and distracted driving are key contributors to unsafe conditions for all road users. Not enough lighting on the road making it very dangerous for drivers during nighttime, especially when it's foggy. Auxiliary lanes and lights (slide 22) are often used as a 'cheat' lane, during high traffic and hazardous for bikers/pedestrians. Consider a roundabout. Center median would prevent passing unsafely/using center median as a passing lane in a future residential area.
Active Transportation	 Provide multi-use paths paved with asphalt, preferred over concrete for better user experience. Provide a smooth paved multi-use trail. Recommend having bike lanes and sidewalks away from main road. Prioritize for pedestrians/cyclists. Have more bike lanes as there are a lot of cyclists in the area. Continuous multi-use paths are a must.

Theme	Comment
	 Support solutions that improve active transportation and prefer the separation of the Active Transportation facilities from the main travel lanes, to improve safety, and enjoyment. Ensure multi-use path is lit at night. Ensure the multi-use path is shaded with trees. Ensure multi-use path is connected with roadway for transit access.
Environment	 Plant native trees and shrubbery in the medians and install LID (Low Impact Development features). Road widenings for autos are an environmental disaster for local residents, alternative modes of transportation need to be encouraged.
Other	 Trust the expertise of people who design and build the road. Build rapid transit lines for trains along Kennedy Road and Warden Avenue, make commuting faster. Don't stop at Elgin Mills Road, extend up to Stouffville Road. Build town houses, no condos. Don't believe medians are necessary expense.

Questions and Answers

A summary of questions included as part of the comments received from the Online Open House and Project Team responses can be seen in Table 5.2.

Table 5.2: Participants Questions and Project Team Responses

Participants Questions	Project Team Response
Will the Active Transportation facilities stay separated through the planned intersections?	The initial recommendations based on our review is to continue the separated active transportation facilities through the planned intersections. A preliminary plan of the intersections will be included as part of this study.
Are roundabouts considered for certain intersections?	Roundabouts were considered in the earlier stages of the EA study, but not preferred within the study corridors.
Has it been considered to use certain regional roads as main routes for north/south and east/west traffic? Traffic	Yes, the role and function of Regional roads are to facilitate intra-Regional trips by acting as the main routes. Traffic

Participants Questions	Project Team Response
signals could be optimized to move traffic through the main urban areas (e.g., if on Warden Avenue or McCowan Road, and pass Steeles Avenue going north in the afternoon, then you will get green lights all the way up to Elgin Mills Road or further if you stick to the speed limit (allowing for exceptions, like accidents and emergency vehicles)).	signals will be optimized through the analysis of this study and the Region also has a practice to optimize traffic signals regularly to improve overall traffic movements.
What is being done to accommodate a wide range of cyclists' ages and abilities in your option for development?	The general preference for York Region is to move towards separated active transportation facilities given the context of regional roads such as higher speeds and higher volumes on its roadways. Separated facilities will support a safer environment that's suitable for all ages and abilities.
ow are electric bikes and scooters ecommodated in Options 1, 2 and 3?	There are specific regulations on the permitted use of electric scooters on roads, sidewalks, trails, and paths. These regulations are governed by MTO's Highway Traffic Act.
	The Highway Traffic Act sets out requirements for an e-scooter. More information can be found in Ontario HTA Regulation 389/19. More information regarding the requirements for e-bikes can be found in HTA Regulation 369/09.
	The Region is currently participating in MTO's five-year e-scooter pilot which allows the Region to explore the implementation of e-scooters. In November 2020, the Region permitted the use of e-bikes and e-scooters within bicycle lanes and High Occupancy Vehicle lanes.

Participants Questions	Project Team Response
	York Region's 2022 TMP has identified micro-mobility as part of a focus area for further exploration. Micro-mobility refers to a range of lightweight vehicles generally travelling at low speeds. The Region is currently exploring opportunities, in collaboration with local municipal partners, in integrating these mobility options into the local network.
What is the existing level of auto non-compliance with the posted speed and how do Options 1, 2 and 3 for Warden Avenue and Kennedy Road actively support a higher level of compliance without enforcement?	Most vehicles are travelling within the anticipated operating speed. We are anticipating speeds to reduce as the study area urbanizes due to the planned development and additional signalized intersections. Future roadway design has considered engineering principles that affect driver behaviour to reduce driving speeds. Such design considerations included storage lengths, lane configurations, turn lane tapers and other design elements that create a pedestrian-friendly environment.
When will the Traffic and Safety Assessment be available for review?	An overview of the project findings will be presented during Online Open House #2. As well, the Traffic and Safety Assessment will be available as an Appendix within the final Environmental Study Report (ESR) for the project. The ESR will be available for public review when the studies are complete.
How does each Option account for the eventual shift to autonomous and connected vehicles within the lifetime of the resulting assets?	York Region's long-term planning has been considering the future integration of these types of technologies and how they can be used within the Regional network. All options will not preclude the incorporation of this in the future.

Online Open House #1 Summary Report June 6, 2022

Comments regarding a preference among Alternative Design Concepts

- Alternative Design Concept 3 is the better cross-section (no median) from the point of view of capital cost and maintenance.
- If it must be 4-lanes Alternative Design Concept 2, (with a larger median + trees) is desirable, as nobody complains about a tree-lined road.
- Consider a 3-lane option rather than 4-lane, with center lane switching direction depending on time of day or shared with HOV/transit priority (per slides 10 and 11 [in the Warden Avenue and Kennedy Road POH#1]), the 'other' direction doesn't need to have 2-lanes open at all times of the day.

The summary of comments received during the Online Open House #1 is intended to provide an indication of overall shared issues, opinions, and concerns of participants. The selection of a preferred design concept will be considered in the evaluation of the alternatives against the natural, technical, social, and economical environment, along with comments received during the EA process from stakeholders, the Municipality, and agencies.

6.0 Next Steps

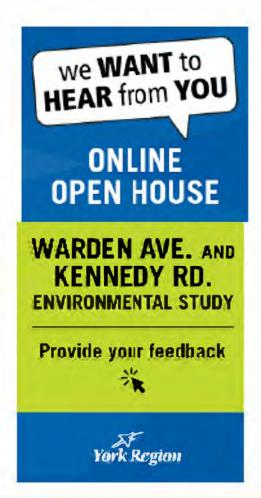
Comments and concerns received during the Online Open House #1 comment period will be reviewed for incorporation into the evaluation of alternative design concepts, followed by the selection of a preferred design concept.

Following the approval of a preferred design concept, the choice of Municipal Class EA Schedule will be reviewed and confirmed or changed as appropriate for the preferred design concept. A second Online Open House will present the Preferred Design Concept and a preliminary design.



Appendix A

Newspaper Advertisement





WARDEN AVE. AND KENNEDY RD. ENVIRONMENTAL STUDY

york.ca/WardenKennedyStudy









NOTICE OF ONLINE OPEN HOUSE

Environmental Assessment Study

Warden Avenue and Kennedy Road Major Mackenzie Drive to Elgin Mills Road

City of Markham

The Regional Municipality of York is conducting Schedule 'C' Municipal Class Environmental Assessment (Class EA) Studies in the City of Markham for improvements to Warden Avenue and Kennedy Road between Major Mackenzie Drive and Elgin Mills Road.



WE WANT TO HEAR FROM YOU

You are invited to take part in an online open house to learn about the study process, road improvement design options and to provide feedback.

When: View materials from February 24, 2022 to March 24, 2022

Where: Visit york.ca/WardenKennedyStudy to access the online open house materials

Comments: Share your comments through the online open house or email the Project Manager by March 24, 2022.

Please let us know if you require accommodations to participate in the online open house. Accessible versions of this notice and online open house materials are available upon request.

York Region's number one priority is protecting the health and safety of our communities and staff. As we monitor the ongoing COVID-19 pandemic, we are committed to effective engagement and consultation with the public and stakeholders in accordance with the Environmental Assessment process.

To submit a question, comment or request to be added to the project mailing list, please contact:

YORK REGION TRANSPORTATION SERVICES

Edward Chiu, P.Eng., Senior Project Manager 17250 Yonge Street, Newmarket, Ontario, L3Y 6Z1

Phone: 1-877-464-9675 ext. 75908

TTY: 1-866-512-6228 Email: Edward.Chiu@york.ca

To better assist you, please quote Warden and Kennedy EAs in your inquiry.

This study will be carried out according to requirements of the Ontario Environmental Assessment Act. Personal information submitted (e.g. name, address and phone number) is collected, maintained and disclosed under the authority of the Ontario Environmental Assessment Act and the Municipal Freedom of Information and Protection of Privacy Act for transparency and consultation purposes. Personal information you submit will become part of the public record that is available to the general public, unless you request that your personal information remain confidential.

This notice was issued on February 24, 2022

Wayne Emmerson York Region Chairman and CEO





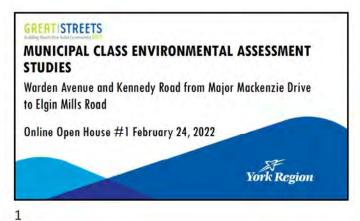






Appendix B

Display Boards Presentation





Study areas and objectives

The Regional Municipality of York is undertaking Schedule C Municipal Class Environmental Assessment (MCEA) Studies for improvements to Warden Avenue and Kennedy Road, between Major Mackenzie Drive East and Elgin Mills Road East, in the City of Markham.



- · These studies build on the recommendations from the approved 2016 York Region Transportation Master Plan (TMP)
- Through the MCEA studies, York Region is examining how to complete the identified road and active transportation improvements and to lessen environmental impacts

Municipal Class Environmental Assessment Process Approved 2016 TMP

- · Road needs and justifications established for the two study corridors
- · Completed to a level of detail that meets the requirements for Phases 1 and 2


Current studies

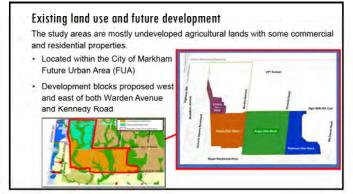
- · Identify and evaluate Alternative Design Concepts for Preferred Solutions (Phase 3)
- · Complete Environment Study Report (Phase 4)

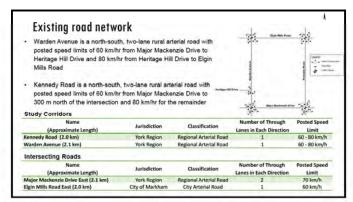
MCEA Process Completed as Part of TMP Process We are here!

3 4









Existing transit and active transportation network

- Paved shoulders along Warden Avenue and Kennedy Road are 1.0 m to 3.0 m wide
- · Multi-use paths along Major Mackenzie Drive East and south of Major Mackenzie Drive on Warden Avenue
- Opportunity to improve active transportation connectivity as part of improvements
- No transit service along the two study corridors
- YRT and TTC bus services operate south of Major Mackenzie Drive East

9




10

Existing and future traffic volumes (A.M. southbound direction) Existing and future road traffic capacity constraints were identified 2021- Southbound morning traffic volumes along Warden Avenue experience delay 900 vehicles/hour is the 2041- Southbound morning traffic typical capacity of 1-lane volumes along Kennedy Road and Warden Avenue are forecasted to be considerably higher than the existing road capacity by 2041

Existing and future traffic volumes (P.M. northbound direction) Existing and future road traffic capacity constraints were identified

2021-Northbound afternoon traffic volumes along Warden Avenue experience delay

2041-Northbound afternoon traffic volumes along Warden Avenue are forecasted to be considerably higher than the existing road capacity by 2041. Northbound afternoon traffic volumes along Kennedy Road will approach road capacity by 2041



Existing road network with future traffic demand Delays at intersections are predicted to worsen if no road improvements are Kennedy Rd. and Elgin Mills Rd. E. Arrows indicate the anticipated intersection movements that will experience significant delays by 2041 if no road improvements are made.

11 12



Existing cultural heritage

The Warden Avenue and Kennedy Road study areas are a mixture of residential, agricultural, and recreational properties with rural land use history dating back to the early 19th century. The study areas are within the traditional territory of the Michi Saagiig and Chippewa Nations, collectively known as the Williams Treaties First Nations.

Warden Avenue

Six features of cultural heritage value consisting of a barn and farmscapes

Kennedy Road

- Sixteen features of cultural heritage value consisting of a barn, schoolhouse, residences and farmscapes and agricultural field
- Pingle Farm Cemetery small family cemetery that dates to prior to 1866

Pingle Farm Cemetery at 10225 Kennedy Road

13

14

Existing hydrogeological environment

- Groundwater in the study areas is contained within an upper, middle and lower aquifer below the ground's surface
- Depth to groundwater ranges from 1 m to 9 m below ground's surface
- Seasonal groundwater discharge to wetlands and watercourses has been observed in previous studies
- Individual private water wells supply the area north of Major Mackenzie Drive and within 500 m of the study area corridors



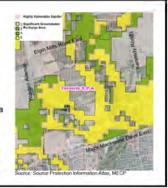
Source water protection Significant Groundwater Recharge Areas (SGRAs)

The study areas fall within an SGRA with vulnerability scores 4 (medium) and 6 (high).

Highly Vulnerable Aquifers (HVAs)

The study areas fall within an HVA area with vulnerability score of 6.

roundwater Vulnerability	Vulnerability Score
High	6
Medium	4
Low	2



15

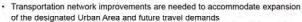


Approved 2016 Transportation Master Plan

The approved 2016 TMP documented broader, Region-wide problems and opportunities, including:

- · Creating a road network 'Fit for the Future'
- · Integration of active transportation in urban areas

Problem and opportunities identified in the 2016 TMP for Warden Avenue and Kennedy Road study areas:



- · Capacity improvements are needed to accommodate future travel demands
- · Corridor improvements to support walking, cycling and transit access

Current analysis of existing and future traffic and development in the study area corridors have confirmed the Problem/Opportunities identified in the approved 2016 TMP.

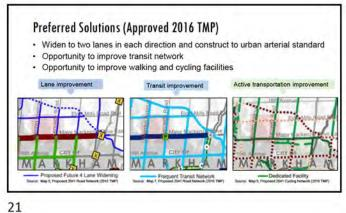
18

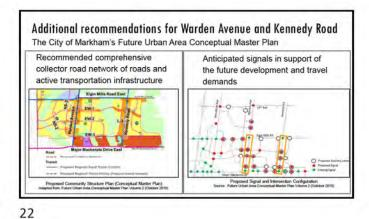
Summary of Alternative Solutions for Warden Avenue (2016 TMP) **Alternative Solution** 1 Do Nothing Did not address the problem or opportunity statement 2 Optimize existing facility with intersection Provided minor improvements to traffic flow; did not improvements only address overall traffic congestion 3 Urbanize corridor but maintain 2-lane Did not address traffic congestion; addressed opportunity cross-section to improve walking and cycling facilities 4 Widen corridor to 4 lanes and maintain Addressed traffic capacity; did not address opportunity to rural cross-section improve walking and cycling facilities 5 Widen corridor to 4 lanes and construct to Addressed traffic capacity; addressed opportunity to improve walking, cycling, and transit facilities urban cross-section 6 Widen parallel/adjacent corridor Potential to divert some traffic to other corridors; did not address corridor congestion and provided no improvements to walking and cycling facilities The 2016 TMP recommended the widening of Warden Avenue to 4 lanes and construct to urban arterial standard*. The justification provided was that the forecasted traffic volume meets the threshold for a 4-lane widening. This recommendation also provides an opportunity to improve walking, cycling and transit facilities. ('includes curb and gutter, active transportation, streetscaping, tra

	Alternative Solution	Evaluation
1	Do Nothing	Did not address the problem or opportunity statemen
2	Optimize existing facility with intersection improvements only	Provided minor improvements to traffic flow; did not address overall traffic congestion
3	Urbanize corridor but maintain 2-lane cross-section	Did not address traffic congestion; addressed opportunity to improve walking and cycling facilities
4	Widen corridor to 4 lanes and construct to urban arterial standard	Addressed traffic capacity, addressed opportunity to improve walking, cycling, and transit facilities
5	Widen parallel/adjacent corndor	Potential to divert some traffic to other corridors, did not address corridor congestion and provided no improvements to walking and cycling facilities

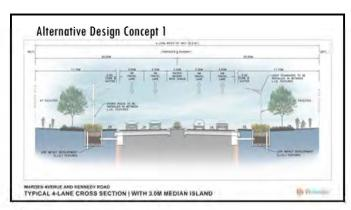
The 2016 TMP recommended to widen Kennedy Road corridor to 4 lanes and construct to urban arterial standard*. The justification provided was that the forecasted traffic volume meets the threshold for a 4-lane widening. This recommendation also provides an opportunity to improve walking, cycling and transit facilities. (*includes curb and gutter, active transportation, streetscaping, transit)

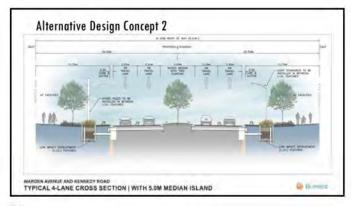
19 20

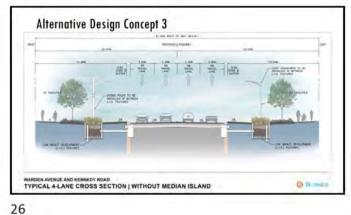












25

Low Impact Development (LID) Measures

LID uses cost-effective construction and building methods to store, filter and infiltrate rainwater and snow melt into the ground. LID measures are necessary to consider for all road widening projects to address increased impervious (does not allow water to pass through) surfaces and improve sustainable and climate adaptive solutions. Some example designs that are feasible for road improvement projects and are being considered for Warden Avenue and Kennedy Road include:

- · Box Trench Design
- Vegetated/Bio Swale Design
- Bioretention and Rain Garden Design Infiltration trenches and soak-aways



- · Permeable pavement
- Above-ground rainwater harvesting tanks
- Underground storage tanks



Studies to support evaluation of Alternative Design Concepts

- Traffic and Safety Assessment
- Stormwater Management, Drainage and Hydrology Assessment
- Foundation Design
- Hydrogeological Assessment
- Noise Impact Assessment
- Air Quality Impact Assessment
- Natural Heritage Impact Assessment Fluvial Geomorphological Assessment
- Archaeological and Cultural Heritage Assessments
- Contamination Overview Study
- Low Impact Development Assessment and Benefit-Cost Analysis



The Alternative Design Concepts in the study areas will be evaluated relative to each other against a set of criteria. Preliminary criteria are provided below under each of the project environments:

Natural Environment

- Potential impact to vegetation
 Potential impact to wildlife habitat and habitat of species at risk
 Potential impact to water resources and drainage
 Potential climate change impact and resilience



- Engineering Environment

 Leval of service / traffic congestion
 Operational safety / roadside safety
 Design constraints
 Utility impacts
 Constructability




- Socio-Cultural Environment

 Potential impact to heritage resources (e.g., archaeology, cultural heritage)

 Nuisance impacts (e.g., noise, visual, or construction impacts)

 Land acquisition needs, impacts to driveway

- Financial Environment
- - Estimated capital costs
 Estimate operation and maintenance costs
 Property acquisition costs



29





31 32



Appendix C

Comment Sheets

COMPLETE

Collector: Web Link 1 (Web Link)

Started: Thursday, February 24, 2022 11:43:11 AM Last Modified: Thursday, February 24, 2022 11:45:10 AM

00:01:58

Time Spent:

IP Address:

Page 1

Q1 Have a general interest

I am interested in this study because I: (please check all that apply)

Q2 Drive (motor vehicle)

How do you currently travel in this area? (Please check all that apply)

Q3 Respondent skipped this question

Do you have concerns about Warden Avenue or Kennedy Road within the study limits?

Q4

Please provide any comments/ guestions/ suggestions the study team should consider?

Don't believe mediums are necessary expense

Q5 Respondent skipped this question

Information materials for the Studies are available online at www.york.ca/WardenKennedyStudy for review and comment.For this stage of the Municipal Class Environmental Assessment process, comments are requested by March 24, 2022. Responses to comments will be provided in an Open House Summary Report, along with a summary of your written comments and will be made available at www.york.ca/WardenKennedyStudy

Q6 Respondent skipped this question

I/we wish to have personal information (e.g. name, address, phone number) remain confidential.

COMPLETE

Collector: Web Link 1 (Web Link)

Started: Thursday, February 24, 2022 12:12:14 PM Last Modified: Thursday, February 24, 2022 12:14:42 PM

Time Spent: 00:02:27

IP Address:

Page 1

Q1 Am a local resident

I am interested in this study because I: (please check all that apply)

Q2 Drive (motor vehicle),

How do you currently travel in this area? (Please check all Cyc

that apply)

Q3

Do you have concerns about Warden Avenue or Kennedy Road within the study limits?

Speed limits and safety of local residents walking / cycling

Q4

Please provide any comments/ guestions/ suggestions the study team should consider?

Ensure adequate lanes and traffic controls to avoid future congestion and capacity limits

Q5 Respondent skipped this question

Information materials for the Studies are available online at www.york.ca/WardenKennedyStudy for review and comment.For this stage of the Municipal Class Environmental Assessment process, comments are requested by March 24, 2022. Responses to comments will be provided in an Open House Summary Report, along with a summary of your written comments and will be made available at www.york.ca/WardenKennedyStudy

Q6 Respondent skipped this question

I/we wish to have personal information (e.g. name, address, phone number) remain confidential.

COMPLETE

Collector: Web Link 1 (Web Link)

Started: Thursday, February 24, 2022 1:50:18 PM Last Modified: Thursday, February 24, 2022 1:53:11 PM

Time Spent: 00:02:53

IP Address:

Page 1

Q1 Am a local resident,

I am interested in this study because I: (please check all that apply)

Own a commercial/industrial property

Q2 Drive (motor vehicle)

How do you currently travel in this area? (Please check all that apply)

Q3

Do you have concerns about Warden Avenue or Kennedy Road within the study limits?

Cycling traffic, heavy truck traffic including agricultural/farm equipment, blowing snow from open fields during residential construction/farm fields left in this stretch

Q4

Please provide any comments/ guestions/ suggestions the study team should consider?

Center median would prevent passing unsafely/using center median as a passing lane in a future residential area; open farm lands left cause blowing snow which would be mitigated with a center median landscape

Q5 Respondent skipped this question

Information materials for the Studies are available online at www.york.ca/WardenKennedyStudy for review and comment.For this stage of the Municipal Class Environmental Assessment process, comments are requested by March 24, 2022. Responses to comments will be provided in an Open House Summary Report, along with a summary of your written comments and will be made available at www.york.ca/WardenKennedyStudy

Warden Avenue and Kennedy Road Environmental Assessment Studies between Major Mackenzie Drive and Elgin Mills Road Online Open House February 2022

Q6

Respondent skipped this question

I/we wish to have personal information (e.g. name, address, phone number) remain confidential.

COMPLETE

Collector: Web Link 1 (Web Link)

Started: Thursday, February 24, 2022 7:05:19 PM Last Modified: Thursday, February 24, 2022 7:27:34 PM

Time Spent: 00:22:14

IP Address:

Page 1

Q1 Am a local resident,

I am interested in this study because I: (please check all

that apply)

Have a general interest

Q2 Drive (motor vehicle),

How do you currently travel in this area? (Please check all that apply)

Cycle

Q3

Do you have concerns about Warden Avenue or Kennedy Road within the study limits?

I use Warden and Kennedy for cycling on a regurlar basis during the summer months. Speeding and distracted driving are key contributors to unsafe conditions for all road users, most specifically pedestrians and cyclists.

Q4

Please provide any comments/ questions/ suggestions the study team should consider?

- 1. What are you doing to accommodate a wide range of cyclists' ages and abilities in your option development?
- 2. How are electric bikes and scooters accommodated in your proposed Options 1, 2 and 3.
- 3. What is the existing level of auto non-compliance with the posted speed and how do Options 1, 2 and 3 for Warden and Kennedy actively support a higher level of compliance without enforcement
- 4. When will the Traffic and Safety Assessment be available for review?
- 5. How do each of your options account for the eventual shift to autonomous and connected vechicles within the lifetime of the resulting assets?

Warden Avenue and Kennedy Road Environmental Assessment Studies between Major Mackenzie Drive and Elgin Mills Road Online Open House February 2022

Q5

Respondent skipped this question

Information materials for the Studies are available online at www.york.ca/WardenKennedyStudy for review and comment.For this stage of the Municipal Class Environmental Assessment process, comments are requested by March 24, 2022. Responses to comments will be provided in an Open House Summary Report, along with a summary of your written comments and will be made available at www.york.ca/WardenKennedyStudy

I/we wish to have personal information (e.g. name, address, phone number) remain confidential.

Name
Address
City/Town
Email Address

COMPLETE

Collector: Web Link 1 (Web Link)

Started: Thursday, February 24, 2022 8:21:06 PM Last Modified: Thursday, February 24, 2022 8:23:39 PM

Time Spent: 00:02:33

IP Address:

Page 1

Q1 Am a local resident

I am interested in this study because I: (please check all that apply)

Q2 Drive (motor vehicle)

How do you currently travel in this area? (Please check all that apply)

Q3

Do you have concerns about Warden Avenue or Kennedy Road within the study limits?

Busy intersections like major mackenzie and markham

Q4

Please provide any comments/ questions/ suggestions the study team should consider?

Add left signal lights for left turns. Make flow of traffic easy

More round abouts like stouffville very convenient

Q5 Res

Information materials for the Studies are available online at www.york.ca/WardenKennedyStudy for review and comment.For this stage of the Municipal Class Environmental Assessment process, comments are requested by March 24, 2022. Responses to comments will be provided in an Open House Summary Report, along with a summary of your written comments and will be made available at www.york.ca/WardenKennedyStudy

Respondent skipped this question

Warden Avenue and Kennedy Road Environmental Assessment Studies between Major Mackenzie Drive and Elgin Mills Road Online Open House February 2022

Q6

Respondent skipped this question

I/we wish to have personal information (e.g. name, address, phone number) remain confidential.

COMPLETE

Collector: Web Link 1 (Web Link)

Started: Thursday, February 24, 2022 9:14:55 PM Last Modified: Thursday, February 24, 2022 9:17:00 PM

Time Spent: 00:02:05

IP Address:

Page 1

Q1 Am a local resident

I am interested in this study because I: (please check all that apply)

Q2 Drive (motor vehicle)

How do you currently travel in this area? (Please check all that apply)

Q3

Do you have concerns about Warden Avenue or Kennedy Road within the study limits?

No

Q4

Please provide any comments/ guestions/ suggestions the study team should consider?

N/A

Q5

Information materials for the Studies are available online at www.york.ca/WardenKennedyStudy for review and comment.For this stage of the Municipal Class Environmental Assessment process, comments are requested by March 24, 2022. Responses to comments will be provided in an Open House Summary Report, along with a summary of your written comments and will be made available at www.york.ca/WardenKennedyStudy

I/we wish to have personal information (e.g. name, address, phone number) remain confidential.

Q6

I/we wish to have personal information (e.g. name, address, phone number) remain confidential.

Name
Address
City/Town
State/Province
ON
ZIP/Postal Code
Email Address
Phone Number

COMPLETE

Collector: Web Link 1 (Web Link)

Started: Friday, February 25, 2022 12:28:36 AM Last Modified: Friday, February 25, 2022 12:46:07 AM

Time Spent: 00:17:31

IP Address:

Page 1

Q1 Am a local resident,

I am interested in this study because I: (please check all that apply)

Other (please specify):
Home is here, even though i travel a lot. Family isn't well versed in English, so representing them.

Q2 Drive (motor vehicle)

How do you currently travel in this area? (Please check all that apply)

Q3

Do you have concerns about Warden Avenue or Kennedy Road within the study limits?

Really hoping we don't just build more lanes and roads for cars. The focus should be the individual commuter, not the driver in an empty car. The Bay Area's suburbs in California is a great example of what *not* to do with blossoming development. If we're building new development, let's build it for the transit system we should have, not the surplus of cars we suffer with.

Q4

Please provide any comments/ questions/ suggestions the study team should consider?

- Push for native plants (trees, shrubbery) in the medians and LIDs
- A three-lane option rather than four: the center lane direction switches depending on time of day, or shared with HOV/transit priority. Per slides 10 and 11, the 'other' direction really doesn't need to have two lanes open at all times of the day.
- If we must have 4 lanes, Solution 2 (with a larger median + trees) is desirable. Nobody complains about a tree-lined road.
- Please please make sure that (1) at night, the multiuse path has light visible from the lamps, (2) in the day there is enough shade from trees, (3) it is smooth and paved rather than blocks (as in most sidewalks). The paths might as well be unusable otherwise.
- Also please consider how folks using the multiuse path would cross to roadways for transit access; unclear from the slides how this is integrated.
- Re:auxiliary lanes and lights in slide 22: I have often seen these abused (ex. As a 'cheat' lane) and be very disorienting for drivers, especially during high-traffic (which again, we should be avoiding altogether; why does everyone have so many cars?!). I have no confidence these will serve the community beyond making it more hazardous for bikers/pedestrians and being another stretch of grey concrete. Please reconsider; maybe a roundabout or something. Will leave this one up to the experts.

Q5

Information materials for the Studies are available online at www.york.ca/WardenKennedyStudy for review and comment.For this stage of the Municipal Class Environmental Assessment process, comments are requested by March 24, 2022. Responses to comments will be provided in an Open House Summary Report, along with a summary of your written comments and will be made available at www.york.ca/WardenKennedyStudy

I/we wish to be added to the study Contact List to receive notices related to this project.

-	C
u	o

Name	
Address	
City/Town	
State/Province	ON
ZIP/Postal Code	
Email Address	
Phone Number	

COMPLETE

Collector: Web Link 1 (Web Link)

Started: Friday, February 25, 2022 1:10:24 AM Last Modified: Friday, February 25, 2022 1:15:30 AM

Time Spent: 00:05:05

IP Address:

Page 1

Q1 Am a local resident

I am interested in this study because I: (please check all that apply)

Q2 Drive (motor vehicle)

How do you currently travel in this area? (Please check all that apply)

Q3

Do you have concerns about Warden Avenue or Kennedy Road within the study limits?

no

Q4

Please provide any comments/ questions/ suggestions the study team should consider?

Too many traffic jams for Kennedy Rd. and Warden. HOV line in Warden Ave.

Give the traffic lights on green longer for North/south traffic

Q5

Information materials for the Studies are available online at www.york.ca/WardenKennedyStudy for review and comment.For this stage of the Municipal Class Environmental Assessment process, comments are requested by March 24, 2022. Responses to comments will be provided in an Open House Summary Report, along with a summary of your written comments and will be made available at www.york.ca/WardenKennedyStudy

Q6

I/we wish to have personal information (e.g. name, address, phone number) remain confidential. Name Address City/Town State/Province ON ZIP/Postal Code Email Address

COMPLETE

Collector:

Started: Friday, February 25, 2022 4:58:41 PM Last Modified: Friday, February 25, 2022 5:09:10 PM

00:10:29

Web Link 1 (Web Link)

Time Spent:

IP Address:

Page 1

Q1

I am interested in this study because I: (please check all that apply)

Am a local resident,

Have a general interest

Q2

How do you currently travel in this area? (Please check all that apply)

Drive (motor vehicle),

Cycle,

Walk

Q3

Do you have concerns about Warden Avenue or Kennedy Road within the study limits?

Respondent skipped this question

Q4

Please provide any comments/ questions/ suggestions the study team should consider?

Respondent skipped this question

Q5

Information materials for the Studies are available online at www.york.ca/WardenKennedyStudy for review and comment.For this stage of the Municipal Class Environmental Assessment process, comments are requested by March 24, 2022. Responses to comments will be provided in an Open House Summary Report, along with a summary of your written comments and will be made available at www.york.ca/WardenKennedyStudy

Q6

I/we wish to have personal information (e.g. name, address, phone number) remain confidential.

Name
Address
City/Town
State/Province
ON
ZIP/Postal Code
Email Address
Phone Number

COMPLETE

Collector: Web Link 1 (Web Link)

Started: Saturday, February 26, 2022 5:35:47 PM Last Modified: Saturday, February 26, 2022 5:45:14 PM

Time Spent: 00:09:26

IP Address:

Page 1

Q1

I am interested in this study because I: (please check all that apply)

Other (please specify):

Lived in Markham since birth

Q2 Drive (motor vehicle)

How do you currently travel in this area? (Please check all that apply)

Q3

Do you have concerns about Warden Avenue or Kennedy Road within the study limits?

Too bad it cannot stay as farmland

Q4

Please provide any comments/ questions/ suggestions the study team should consider?

Build one million dollar Town Houses with 2 garages - no condo's

Q5

Information materials for the Studies are available online at www.york.ca/WardenKennedyStudy for review and comment.For this stage of the Municipal Class Environmental Assessment process, comments are requested by March 24, 2022. Responses to comments will be provided in an Open House Summary Report, along with a summary of your written comments and will be made available at www.york.ca/WardenKennedyStudy

Q6

I/we wish to have personal information (e.g. name, address, phone number) remain confidential.

Name
Address
City/Town
State/Province
ZIP/Postal Code
Email Address
Phone Number

COMPLETE

Collector: Web Link 1 (Web Link)

Started: Sunday, February 27, 2022 2:37:13 PM Last Modified: Sunday, February 27, 2022 2:39:33 PM

Time Spent: 00:02:19

IP Address:

Page 1

Q1 Am a local resident

I am interested in this study because I: (please check all that apply)

Q2 Drive (motor vehicle)

How do you currently travel in this area? (Please check all that apply)

Q3

Do you have concerns about Warden Avenue or Kennedy Road within the study limits?

No

Q4

Please provide any comments/ questions/ suggestions the study team should consider?

Extend these roads up to Stouffville Rd don't stop at Elgin Mills

Q5

Information materials for the Studies are available online at www.york.ca/WardenKennedyStudy for review and comment.For this stage of the Municipal Class Environmental Assessment process, comments are requested by March 24, 2022. Responses to comments will be provided in an Open House Summary Report, along with a summary of your written comments and will be made available at www.york.ca/WardenKennedyStudy

Q6

I/we wish to have personal information (e.g. name, address, phone number) remain confidential.

Name
Address
City/Town
State/Province
ZIP/Postal Code
Email Address
Phone Number

COMPLETE

Collector: Web Link 1 (Web Link)

Started: Monday, February 28, 2022 11:38:56 AM Last Modified: Monday, February 28, 2022 11:45:18 AM

Time Spent: 00:06:21

IP Address:

Page 1

Q1 Have a general interest

I am interested in this study because I: (please check all that apply)

Q2 Drive (motor vehicle)

How do you currently travel in this area? (Please check all that apply)

Q3

Do you have concerns about Warden Avenue or Kennedy Road within the study limits?

No.

Q4

Please provide any comments/ questions/ suggestions the study team should consider?

As a Markham resident and tax payer, I think that Alternative Design Concept 3 is the better cross-section (no median) from the point of view of capital cost and maintenance.

Q5 Respondent skipped this question

Information materials for the Studies are available online at www.york.ca/WardenKennedyStudy for review and comment.For this stage of the Municipal Class Environmental Assessment process, comments are requested by March 24, 2022. Responses to comments will be provided in an Open House Summary Report, along with a summary of your written comments and will be made available at www.york.ca/WardenKennedyStudy

Q6 Respondent skipped this question

COMPLETE

Collector: Web Link 1 (Web Link)

Started: Monday, February 28, 2022 8:41:17 PM Last Modified: Monday, February 28, 2022 8:43:04 PM

Time Spent: 00:01:46

IP Address:

Page 1

Q1 Am a local resident

I am interested in this study because I: (please check all that apply)

Q2 Cycle

How do you currently travel in this area? (Please check all that apply)

Q3 Respondent skipped this question

Do you have concerns about Warden Avenue or Kennedy Road within the study limits?

Q4

Please provide any comments/ guestions/ suggestions the study team should consider?

more bike lanes, lot of cyclists in the area

Q5

Information materials for the Studies are available online at www.york.ca/WardenKennedyStudy for review and comment.For this stage of the Municipal Class Environmental Assessment process, comments are requested by March 24, 2022. Responses to comments will be provided in an Open House Summary Report, along with a summary of your written comments and will be made available at www.york.ca/WardenKennedyStudy

Q6

I/we wish to have personal information (e.g. name, address, phone number) remain confidential.	
Name	
Address	
City/Town	
State/Province ON	
Email Address	

COMPLETE

Collector: Web Link 1 (Web Link)

Started: Wednesday, March 02, 2022 7:49:37 PM Last Modified: Wednesday, March 02, 2022 7:55:20 PM

Time Spent: 00:05:43

IP Address:

Page 1

Q1 Am a local resident,

I am interested in this study because I: (please check all that apply)

Other (please specify):

I live further south on Warden but do drive Warden north to
Stouffville Rd frequently

Q2 Drive (motor vehicle)

How do you currently travel in this area? (Please check all that apply)

Q3

Do you have concerns about Warden Avenue or Kennedy Road within the study limits?

Yes....Warden is my focus of interest.......

Q4

Please provide any comments/ questions/ suggestions the study team should consider?

In developing; suggestion is to limit signalized intersection additions as much as possible...... Warden from 16th Ave to Major MacKenzie is a beautiful section both in design considerations and simply presents itself well no matter the time of year...... Developing Warden and this expanding area with identical concepts would be the ideal......

Q5

Information materials for the Studies are available online at www.york.ca/WardenKennedyStudy for review and comment.For this stage of the Municipal Class Environmental Assessment process, comments are requested by March 24, 2022. Responses to comments will be provided in an Open House Summary Report, along with a summary of your written comments and will be made available at www.york.ca/WardenKennedyStudy

Q6

I/we wish to have personal information (e.g. name, address, phone number) remain confidential.

Name
Address
City/Town
State/Province
Ont
ZIP/Postal Code
Email Address
Phone Number

COMPLETE

Collector: Web Link 1 (Web Link)

Started: Thursday, March 03, 2022 1:43:12 PM Last Modified: Thursday, March 03, 2022 1:45:35 PM

Time Spent: 00:02:23

IP Address:

Page 1

Q1

I am interested in this study because I: (please check all that apply)

Other (please specify):

am a commuter through this area.

Q2 Drive (motor vehicle),

How do you currently travel in this area? (Please check all that apply)

Cycle

Q3

Do you have concerns about Warden Avenue or Kennedy Road within the study limits?

There needs to be a prioritization for pedestrians/cyclists. Having two lanes could help, but preparing for transit in the future is important too.

Q4

Please provide any comments/ guestions/ suggestions the study team should consider?

Have bike lanes and sidewalks that are away from the main road.

Q5

Information materials for the Studies are available online at www.york.ca/WardenKennedyStudy for review and comment.For this stage of the Municipal Class Environmental Assessment process, comments are requested by March 24, 2022. Responses to comments will be provided in an Open House Summary Report, along with a summary of your written comments and will be made available at www.york.ca/WardenKennedyStudy

Respondent skipped this question

I/we wish to have personal information (e.g. name, address, phone number) remain confidential.

Name

COMPLETE

Collector: Web Link 1 (Web Link)

Started: Sunday, March 06, 2022 6:44:41 PM Last Modified: Sunday, March 06, 2022 6:45:22 PM

Time Spent: 00:00:40

IP Address:

Page 1

Q1 Am a local resident,

I am interested in this study because I: (please check all that apply)

Have a general interest

Q2 Drive (motor vehicle)

How do you currently travel in this area? (Please check all that apply)

Q3

Do you have concerns about Warden Avenue or Kennedy Road within the study limits?

Too much traffic

Q4

Please provide any comments/ guestions/ suggestions the study team should consider?

Higher speed limits, wider roads

Q5 Respondent skipped this question

Information materials for the Studies are available online at www.york.ca/WardenKennedyStudy for review and comment.For this stage of the Municipal Class Environmental Assessment process, comments are requested by March 24, 2022. Responses to comments will be provided in an Open House Summary Report, along with a summary of your written comments and will be made available at www.york.ca/WardenKennedyStudy

Q6 Respondent skipped this question

COMPLETE

Collector: Web Link 1 (Web Link)

Started: Sunday, March 06, 2022 8:04:11 PM **Last Modified:** Sunday, March 06, 2022 8:16:01 PM

Time Spent: 00:11:50

IP Address:

Page 1

Q1

I am interested in this study because I: (please check all that apply)

Have a general interest,

Other (please specify):

Drive through these roads frequently/commute

Q2

How do you currently travel in this area? (Please check all that apply)

Drive (motor vehicle)

Q3

Do you have concerns about Warden Avenue or Kennedy Road within the study limits?

It should not cater to cars

Q4

Please provide any comments/ guestions/ suggestions the study team should consider?

Build rapid transit lines (TRAINS!) along Kennedy and Warden to make commuting faster!

Q5

Information materials for the Studies are available online at www.york.ca/WardenKennedyStudy for review and comment.For this stage of the Municipal Class Environmental Assessment process, comments are requested by March 24, 2022. Responses to comments will be provided in an Open House Summary Report, along with a summary of your written comments and will be made available at www.york.ca/WardenKennedyStudy

Q6

I/we wish to have personal information (e.g. name, address, phone number) remain confidential.

Name
Address
City/Town
State/Province
ON
ZIP/Postal Code
Email Address
Phone Number

COMPLETE

Collector: Web Link 1 (Web Link)

Started: Thursday, March 10, 2022 3:17:50 PM Last Modified: Thursday, March 10, 2022 3:19:36 PM

Time Spent: 00:01:46

IP Address:

Page 1

Q1 Am a local resident

I am interested in this study because I: (please check all that apply)

Q2 Drive (motor vehicle),

How do you currently travel in this area? (Please check all

that apply)

Q3

Do you have concerns about Warden Avenue or Kennedy Road within the study limits?

not at this time

Q4 Respondent skipped this question

Please provide any comments/ questions/ suggestions the study team should consider?

Q5Information materials for the Studies are available online at

www.york.ca/WardenKennedyStudy for review and comment.For this stage of the Municipal Class Environmental Assessment process, comments are requested by March 24, 2022. Responses to comments will be provided in an Open House Summary Report, along with a summary of your written comments and will be made available at www.york.ca/WardenKennedyStudy

Q6

Name	
City/Town	
State/Province	on
ZIP/Postal Code	
Email Address	

COMPLETE

Collector: Web Link 1 (Web Link)

Started: Sunday, March 13, 2022 10:41:05 PM **Last Modified:** Sunday, March 13, 2022 10:57:22 PM

Time Spent: 00:16:16

IP Address:

Page 1

Q1 Am a local resident

I am interested in this study because I: (please check all that apply)

Q2 Drive (motor vehicle)

How do you currently travel in this area? (Please check all that apply)

Q3

Do you have concerns about Warden Avenue or Kennedy Road within the study limits?

Road widenings for autos are an environmental disaster for local residents. Alternative modes of transportation need to be encouraged. Please don't call these improvements. The Environmental Assessments are a joke. Has the York Region Medical Officer signed off on the health risks to local residents for these projects and others in Markham?

Q4

Please provide any comments/ questions/ suggestions the study team should consider?

Continuous multi use paths are a must.

Any additional lanes should be restricted to electronic vehicles including buses and shuttles.

Turning Markham into 4 and 6 lane highways for cars is backward thinking and inconsistent with ESG initiatives.

Q5

Information materials for the Studies are available online at www.york.ca/WardenKennedyStudy for review and comment.For this stage of the Municipal Class Environmental Assessment process, comments are requested by March 24, 2022. Responses to comments will be provided in an Open House Summary Report, along with a summary of your written comments and will be made available at www.york.ca/WardenKennedyStudy

Q6

I/we wish to have personal information (e.g. name, address, phone number) remain confidential.

Name
Address
City/Town
State/Province
Ont
ZIP/Postal Code
Email Address
Phone Number

COMPLETE

Collector: Web Link 1 (Web Link)

Started: Wednesday, March 16, 2022 12:15:11 PM Last Modified: Wednesday, March 16, 2022 12:18:34 PM

Time Spent: 00:03:22

IP Address:

Page 1

Q1 Am a local resident

I am interested in this study because I: (please check all that apply)

Q2 Drive (motor vehicle)

How do you currently travel in this area? (Please check all that apply)

Q3

Do you have concerns about Warden Avenue or Kennedy Road within the study limits?

Widening these roads would be beneficial for traffic.

Q4

Please provide any comments/ guestions/ suggestions the study team should consider?

Wider roads with traffic lights and street lights would be beneficial. Sidewalks if beneficial for pedestrians.

Q5

Information materials for the Studies are available online at www.york.ca/WardenKennedyStudy for review and comment.For this stage of the Municipal Class Environmental Assessment process, comments are requested by March 24, 2022. Responses to comments will be provided in an Open House Summary Report, along with a summary of your written comments and will be made available at www.york.ca/WardenKennedyStudy

I/we wish to have personal information (e.g. name, address, phone number) remain confidential.

Q6

Respondent skipped this question

#21

COMPLETE

Collector: Web Link 1 (Web Link)

Started: Friday, March 18, 2022 10:48:12 AM **Last Modified:** Friday, March 18, 2022 11:19:21 AM

Time Spent: 00:31:08

IP Address:

Page 1

Q1 Am a local resident

I am interested in this study because I: (please check all that apply)

Q2 Drive (motor vehicle)

How do you currently travel in this area? (Please check all that apply)

Q3

Do you have concerns about Warden Avenue or Kennedy Road within the study limits?

To what extend are permanent changes due to the pandemic included in the future traffic volumes? Although I understand it might be hard to predict, there is a strong indication that working from home will be more common going forward.

Q4

Please provide any comments/ questions/ suggestions the study team should consider?

First of all I support the recommended solutions that improve active transportation. I especially like the separation of the AT facilities from the main travel lanes. Besides improving safety it will be much more enjoyable to use the AT facility (compared to one right next to the road). Looking forward to use it.

Will the AT facilities stay separated through the planned intersections?

Are roundabouts considered for certain intersections?

Has it been considered to use certain regional roads as main routes for north/south and east/west traffic? Traffic signals could then be optimized to for example get traffic quickly and smoothly through the main urban areas. Thus not trying to optimize every single road, but creating certain in effect 'highways', optimized for through traffic.

For example if you are on Warden (or McCowan) and pass Steeles going North in the afternoon, then you will get green lights all the way up to Elgin Mills or further if you stick to the speed limit (allowing for exceptions, like accidents and emergency vehicles). This would then not be the case on Woodbine and Kennedy.

I don't know to what extend this is feasible, but I feel it is worth looking into.

Q5

Information materials for the Studies are available online at www.york.ca/WardenKennedyStudy for review and comment.For this stage of the Municipal Class Environmental Assessment process, comments are requested by March 24, 2022. Responses to comments will be provided in an Open House Summary Report, along with a summary of your written comments and will be made available at www.york.ca/WardenKennedyStudy

I/we wish to be added to the study Contact List to receive notices related to this project.

I/we wish to have personal information (e.g. name, address, phone number) remain confidential.

Name

ZIP/Postal Code

Email Address

COMPLETE

Collector: Web Link 1 (Web Link)

 Started:
 Friday, March 18, 2022 3:31:43 PM

 Last Modified:
 Friday, March 18, 2022 3:41:27 PM

Time Spent: 00:09:44

IP Address:

Page 1

Q1 Am a local resident

I am interested in this study because I: (please check all that apply)

Q2 Drive (motor vehicle)

How do you currently travel in this area? (Please check all that apply)

Q3

Do you have concerns about Warden Avenue or Kennedy Road within the study limits?

I would love to cycle these roads but do not feel comfortable with no facility and high vehicle speeds.

Q4

Please provide any comments/ questions/ suggestions the study team should consider?

Please provide multi-use paths paved with asphalt. The difference between asphalt and concrete is tremendous from a rider experience. Major Mackenzie is much better as asphalt compared to Warden Avenue and its concrete. The joints between the concrete slabs are bump, bump, bump, and are very jarring on the bike. If we want people to use the facility, it has to be comfortable. Asphalt is the way to go from a user experience perspective.

05

Information materials for the Studies are available online at www.york.ca/WardenKennedyStudy for review and comment.For this stage of the Municipal Class Environmental Assessment process, comments are requested by March 24, 2022. Responses to comments will be provided in an Open House Summary Report, along with a summary of your written comments and will be made available at www.york.ca/WardenKennedyStudy

Q6

Name	
Address	
City/Town	9
State/Province	Ontario
ZIP/Postal Code	
Email Address	
Phone Number	

COMPLETE

Collector: Web Link 1 (Web Link)

 Started:
 Friday, March 18, 2022 7:19:17 PM

 Last Modified:
 Friday, March 18, 2022 7:24:18 PM

Time Spent: 00:05:01

IP Address:

Page 1

Q1 Am a local resident

I am interested in this study because I: (please check all that apply)

Q2 Drive (motor vehicle)

How do you currently travel in this area? (Please check all that apply)

Q3

Do you have concerns about Warden Avenue or Kennedy Road within the study limits?

Not enough lights on the road

Q4

Please provide any comments/ guestions/ suggestions the study team should consider?

Not enough lighting on the road making it very dangerous for drivers during night time, especially when it's foggy

Q5 Respondent skipped this question

Information materials for the Studies are available online at www.york.ca/WardenKennedyStudy for review and comment.For this stage of the Municipal Class Environmental Assessment process, comments are requested by March 24, 2022. Responses to comments will be provided in an Open House Summary Report, along with a summary of your written comments and will be made available at www.york.ca/WardenKennedyStudy

Q6 Respondent skipped this question

COMPLETE

Collector: Web Link 1 (Web Link)

 Started:
 Monday, March 21, 2022 10:45:20 PM

 Last Modified:
 Monday, March 21, 2022 10:54:00 PM

Time Spent: 00:08:39

IP Address:

Page 1

Q1 Am a local resident

I am interested in this study because I: (please check all that apply)

Q2 Drive (motor vehicle)

How do you currently travel in this area? (Please check all that apply)

Q3

Do you have concerns about Warden Avenue or Kennedy Road within the study limits?

No

Q4

Please provide any comments/ questions/ suggestions the study team should consider?

Trust the expertise of people who design and build the road.

Q5

Information materials for the Studies are available online at www.york.ca/WardenKennedyStudy for review and comment.For this stage of the Municipal Class Environmental Assessment process, comments are requested by March 24, 2022. Responses to comments will be provided in an Open House Summary Report, along with a summary of your written comments and will be made available at www.york.ca/WardenKennedyStudy

Q6

I/we wish to have personal information (e.g. name, address, phone number) remain confidential.

Name
Address
City/Town
State/Province
On
ZIP/Postal Code
Email Address
Phone Number