



YORK REGION SEWAGE WORKS - PROJECT REPORT
YDSS PRIMARY SYSTEM EXPANSION - P3
THE REGIONAL MUNICIPALITY OF YORK
THE REGIONAL MUNICIPALITY OF DURHAM

CONTRACT SITE

W. EMMERSON REGIONAL CHAIR

E. MAHONEY
COMMISSIONER OF PUBLIC WORKS

ISSUED FOR CONCEPTUAL DESIGN
SEPTEMBER 2023

Jacobs

DRAWING INDEX

GENERAL	DWG. No.	DRAWING DESCRIPTION
1	P3 - COVER	COVER SHEET
2	P3 - INDEX	DRAWING INDEX
3	P3 - DWGLIST	DRAWING LIST

PLAN AND PROFILE

SHEET NO.	DRAWING NUMBER	DRAWING DESCRIPTION
1	P3-C1	PLAN AND PROFILE - STA 0+000 TO STA 0+700
2	P3-C2	PLAN AND PROFILE - STA 0+700 TO STA 1+400
3	P3-C3	PLAN AND PROFILE - STA 1+400 TO STA 2+100
4	P3-C4	PLAN AND PROFILE - STA 2+100 TO STA 2+800
5	P3-C5	PLAN AND PROFILE - STA 2+800 TO STA 3+500
6	P3-C6	PLAN AND PROFILE - STA 3+500 TO STA 4+200
7	P3-C7	PLAN AND PROFILE - STA 4+200 TO STA 4+900
8	P3-C8	PLAN AND PROFILE - STA 4+900 TO STA 5+223
9	P3-C9	PLAN AND PROFILE - STA 5+223 TO STA 5+629 (WEST)
10	P3-C10	PLAN AND PROFILE - STA 5+223 TO STA 5+594 (EAST)

١L								
600	•	•	•		DESIGNED		THE LOCATION OF UTILITIES IS	VERIFY SCALE
		•					EXACT LOCATION SHOULD BE	
200					DRAFTED		THE MUNICIPAL AUTHORITIES	
<u> </u>							AND UTILITY COMPANIES CONCERNED. THE	
ן ⊱					CHECKED		CONTRACTOR SHALL PROVE	SCALE
	1	SEPT 2023	IH ·	· CLIENT'S COMMENTS INCORPORATED		P.PARMAR	THE LOCATION OF UTILITIES	SOALL
8 C	0	AUG 2023	GH ·	ISSUED FOR CONCEPTUAL DESIGN	APPROVED		AND SHALL BE RESPONSIBLE FOR ADEQUATE PROTECTION	N.T.S
	NO.	DATE	NAME	REVISION			FROM DAMAGE DURING CONSTRUCTION.	



Jacobs

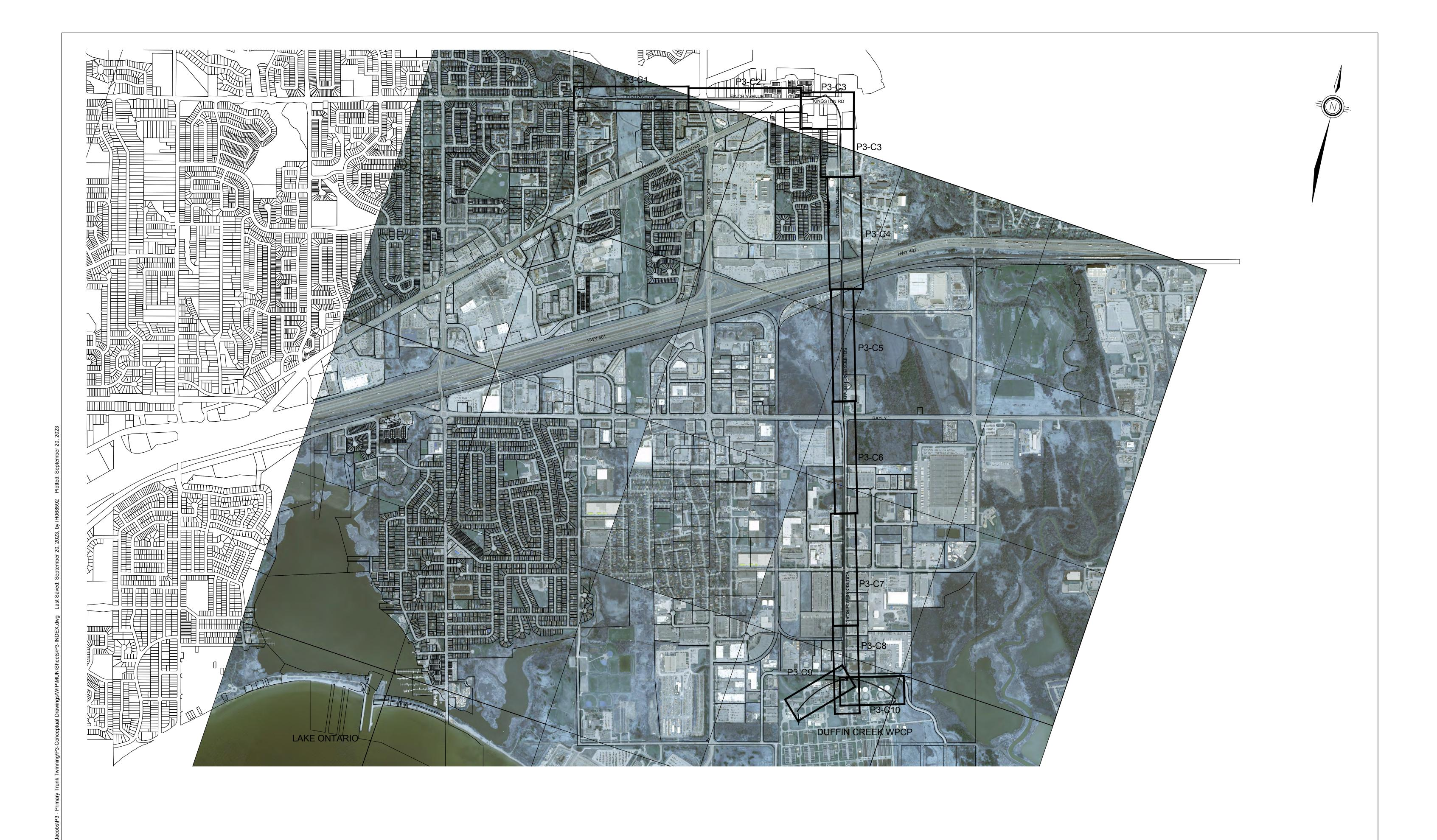


YORK REGION SEWAGE WORKS PROJECT PRIMARY TRUNK TWINNING (P3)

DRAWING NUMBER

SHEET NUMBER

CONCEPTUAL DRAWINGS DRAWING LIST



Jacobs.

į)							
		•			DESIGNED	THE LOCATION OF UTILITIES IS	
2					I.HAMDAN	TEXACT FOCATION SHOULD BE	
5					DRAFTED	DETERMINED BY CONSULTING THE MUNICIPAL AUTHORITIES	
,					CHECKED G.HARTLEY	AND UTILITY COMPANIES CONCERNED. THE	
:	1	SEPT 2023	IH ·	· CLIENT'S COMMENTS INCORPORATED	P.PARMAR	CONTRACTOR SHALL PROVE THE LOCATION OF UTILITIES	SCALE
2	0	AUG 2023	GH ·	ISSUED:FOR CONCEPTUAL DESIGN	APPROVED	AND SHALL BE RESPONSIBLE FOR ADEQUATE PROTECTION	N.T.S.
2	NO.	DATE	NAME	REVISION	D BONTU	FROM DAMAGE DURING	



YORK REGION SEWAGE WORKS PROJECT PRIMARY TRUNK TWINNING (P3)

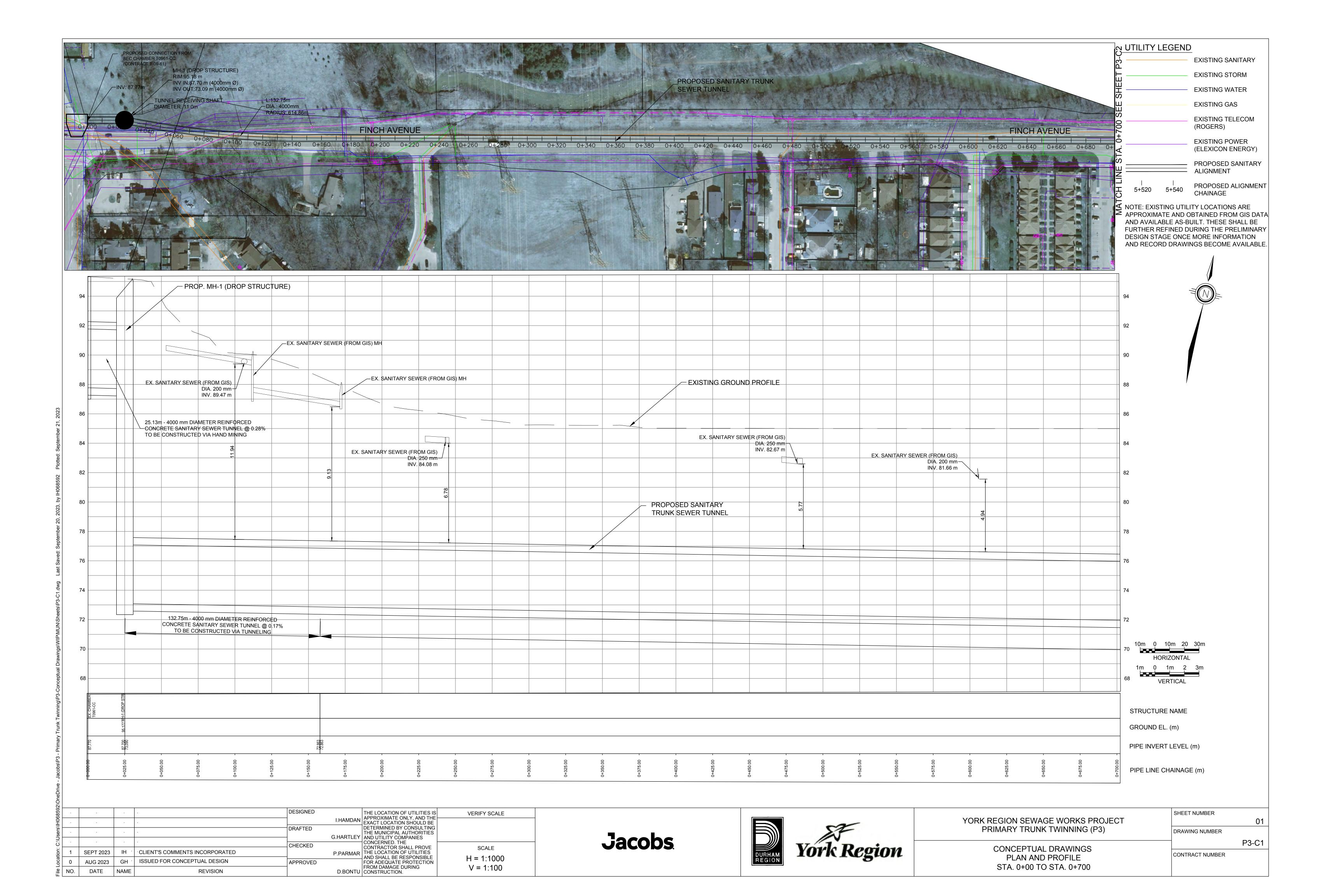
CON

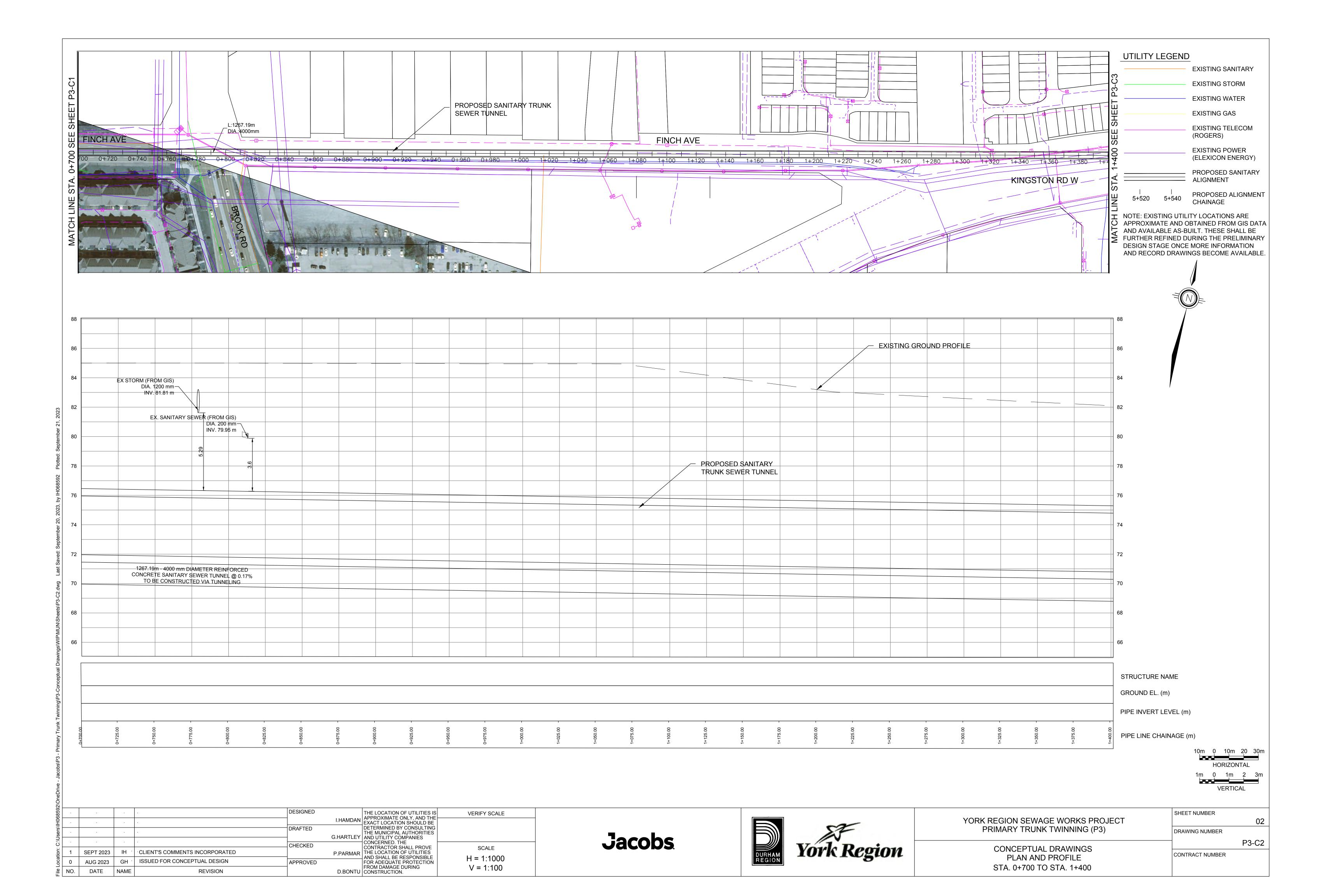
CONCEPTUAL DRAWINGS
PLAN AND PROFILE
SHEET INDEX

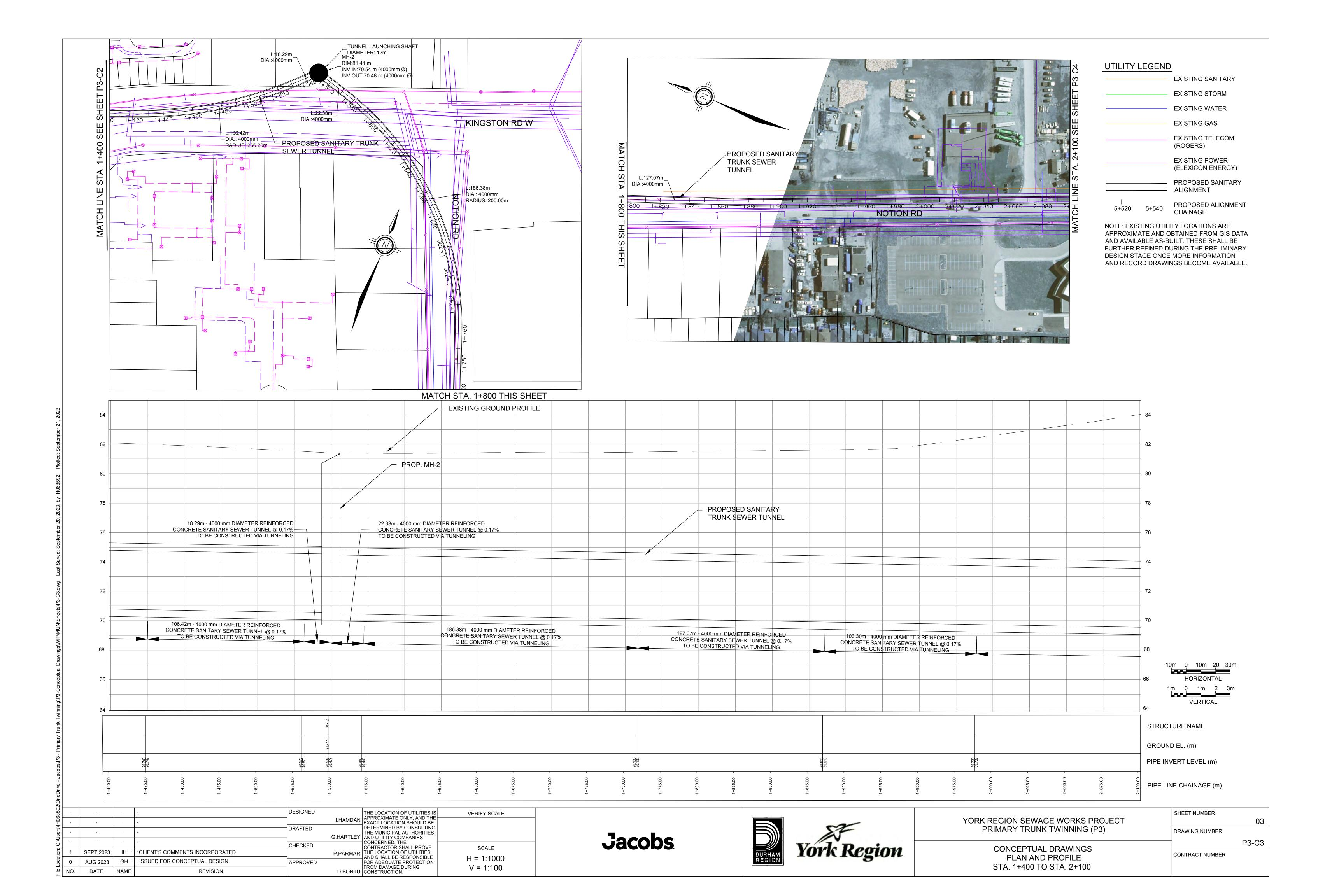
DRAWING NUMBER
P3-INDEX

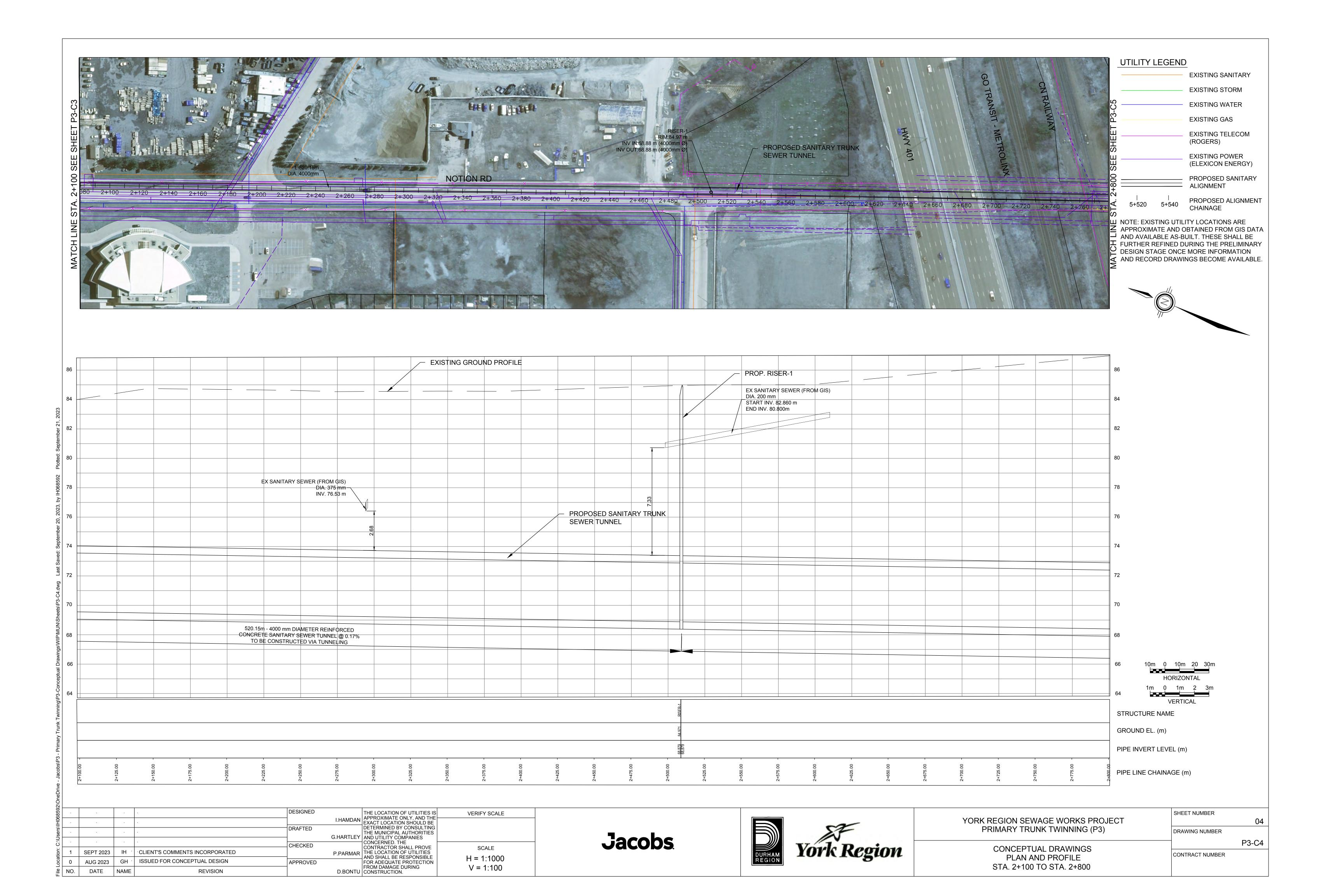
CONTRACT NUMBER


SHEET NUMBER

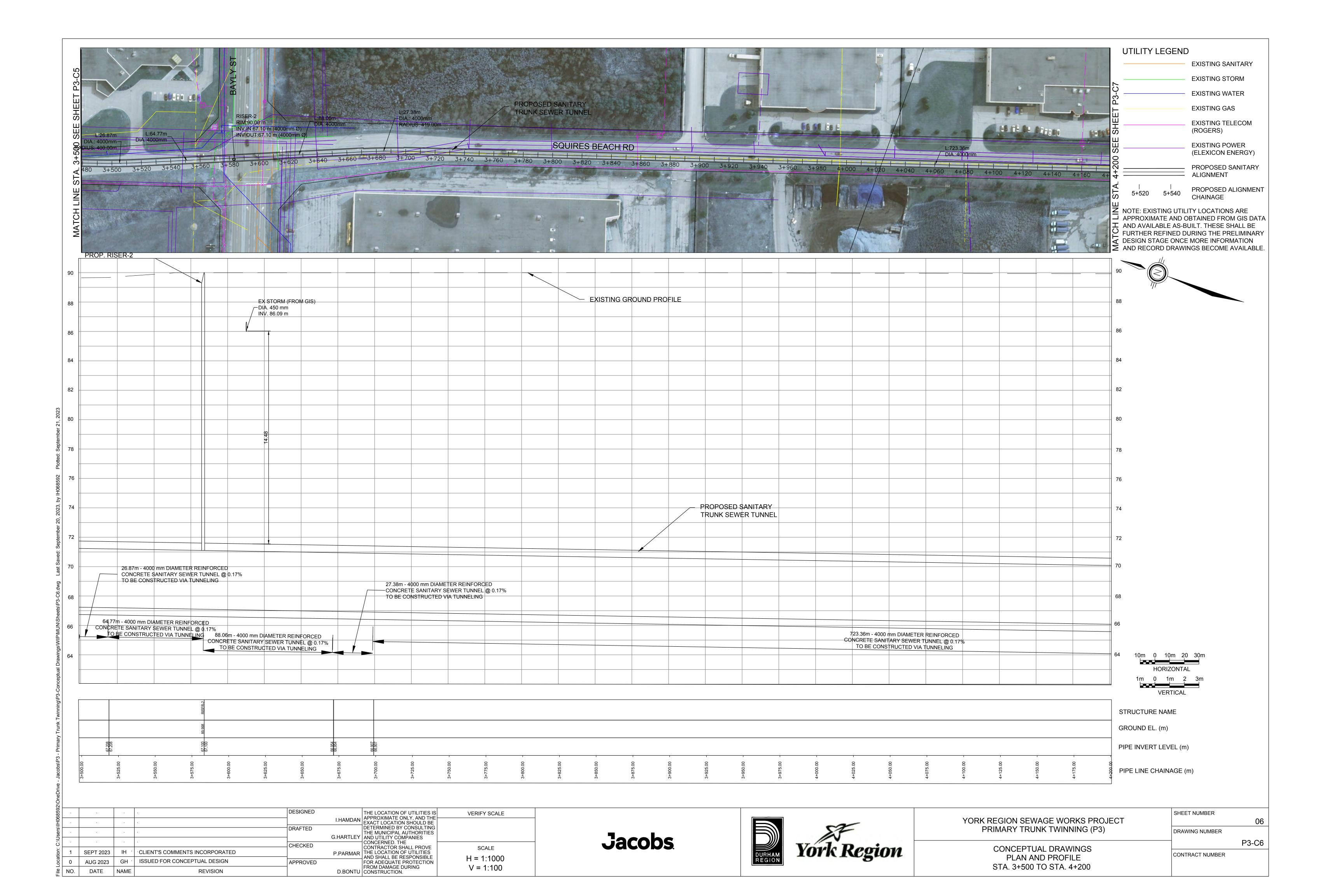


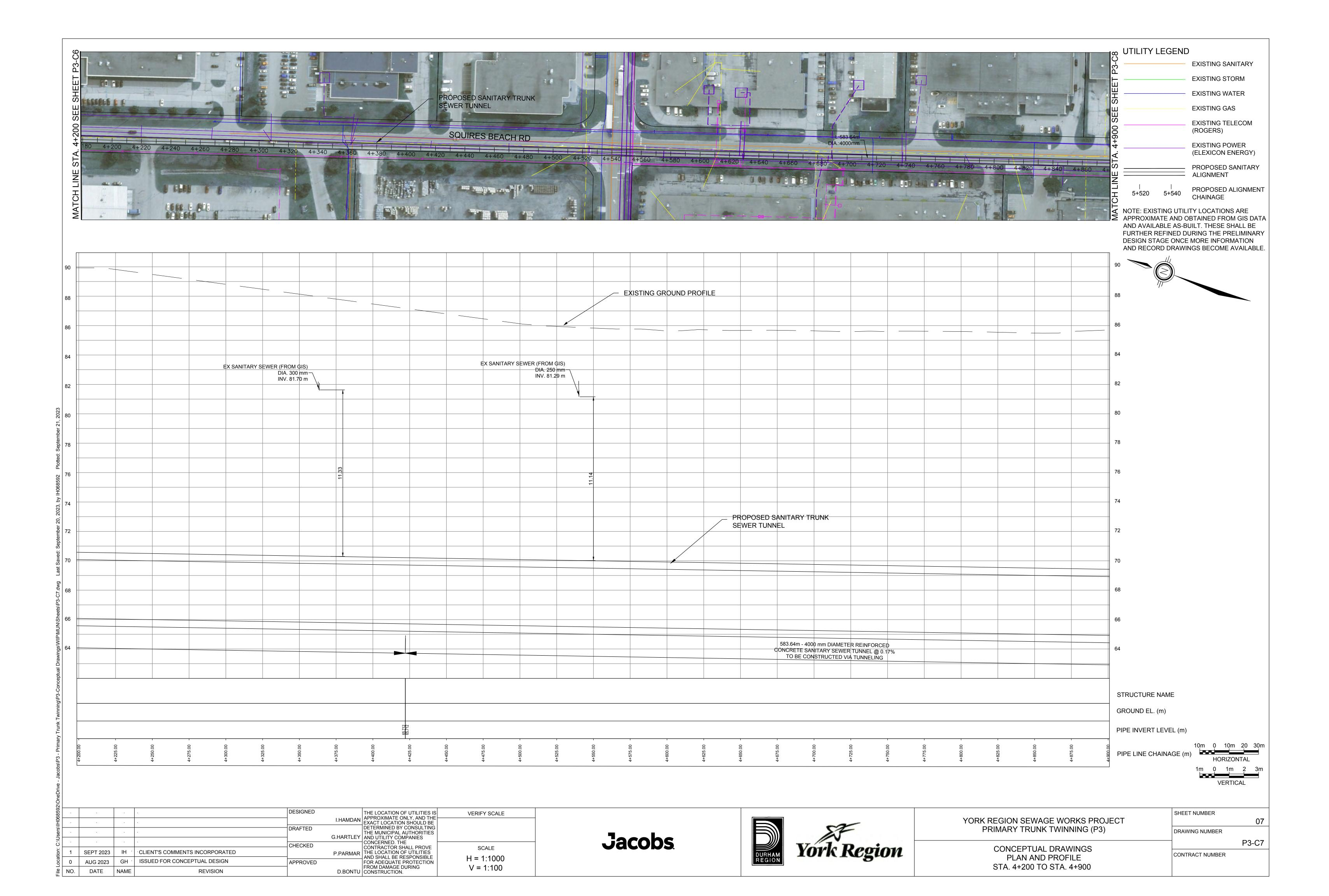


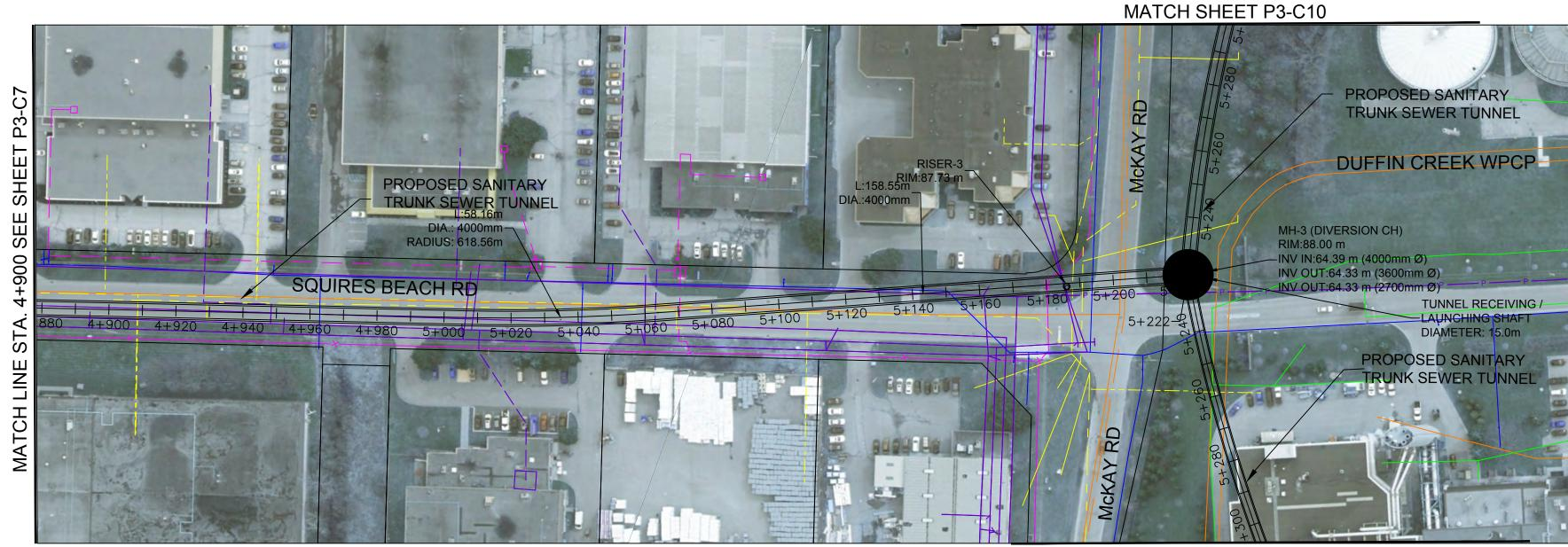




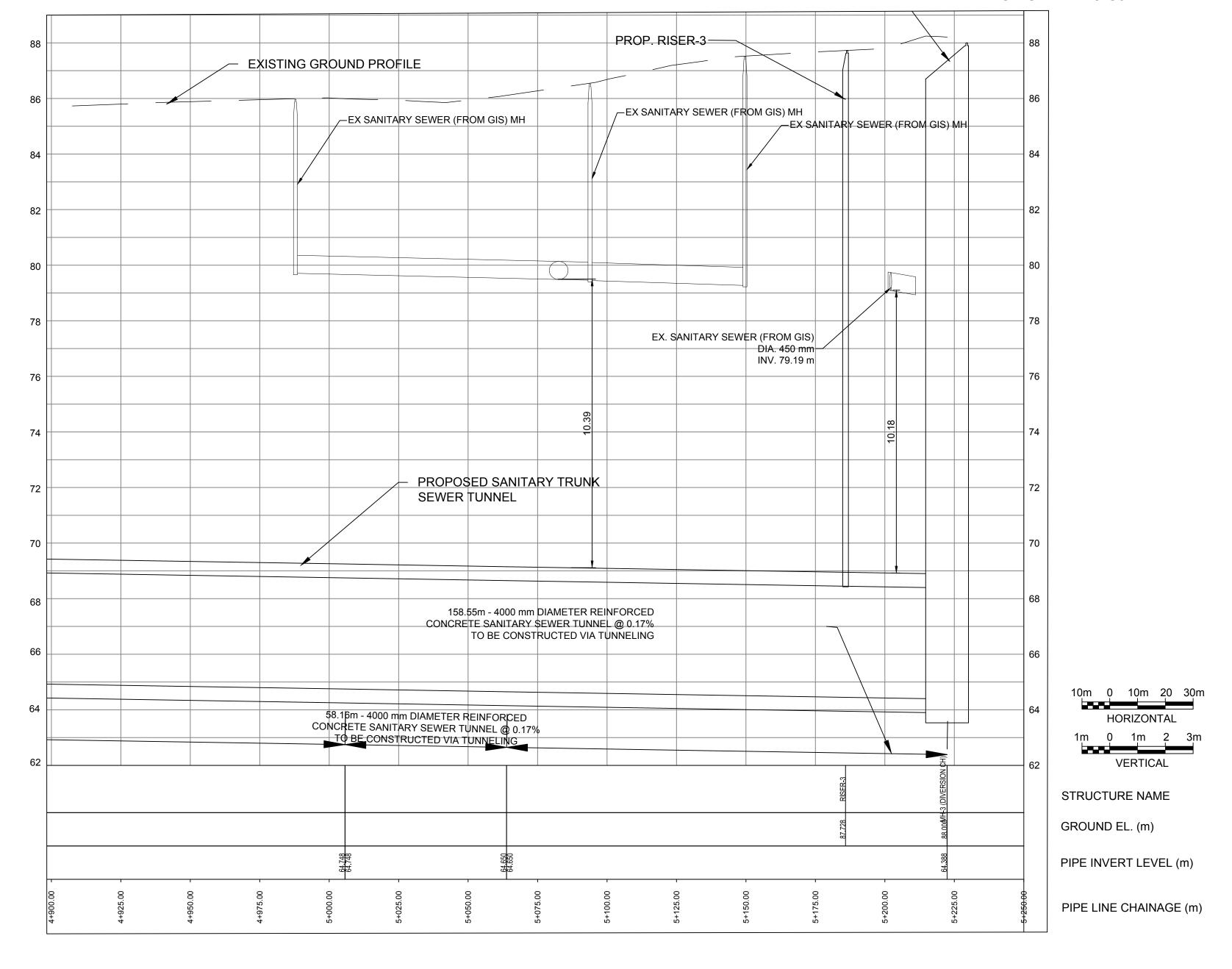








MATCH SHEET P3-C9



I.HAMDAN

THE LOCATION OF UTILITIES IS APPROXIMATE ONLY, AND THE EXACT LOCATION SHOULD BE

G.HARTLEY

P.PARMAR THE LOCATION OF UTILITIES

D.BONTU CONSTRUCTION.

DETERMINED BY CONSULTING

CONTRACTOR SHALL PROVE

AND SHALL BE RESPONSIBLE

FROM DAMAGE DURING

FOR ADEQUATE PROTECTION

DESIGNED

DRAFTED

CHECKED

APPROVED

IH · CLIENT'S COMMENTS INCORPORATED

GH ISSUED FOR CONCEPTUAL DESIGN

UTILITY LEGEND

EXISTING SANITARY

EXISTING STORM

EXISTING WATER

EXISTING GAS

EXISTING TELECOM (ROGERS)

EXISTING POWER (ELEXICON ENERGY)

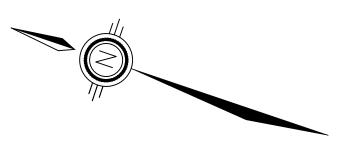
ALIGNMENT

PROPOSED SANITARY

PROPOSED ALIGNMENT CHAINAGE

NOTE: EXISTING UTILITY LOCATIONS ARE APPROXIMATE AND OBTAINED FROM GIS DATA AND AVAILABLE AS-BUILT. THESE SHALL BE FURTHER REFINED DURING THE PRELIMINARY DESIGN STAGE ONCE MORE INFORMATION

AND RECORD DRAWINGS BECOME AVAILABLE.



VERIFY SCALE

SCALE

H = 1:1000

V = 1:100



YORK REGION SEWAGE WORKS PROJECT PRIMARY TRUNK TWINNING (P3)

DRAWING NUMBER

SHEET NUMBER

CONCEPTUAL DRAWINGS PLAN AND PROFILE STA. 4+900 TO STA. 5+223

CONTRACT NUMBER

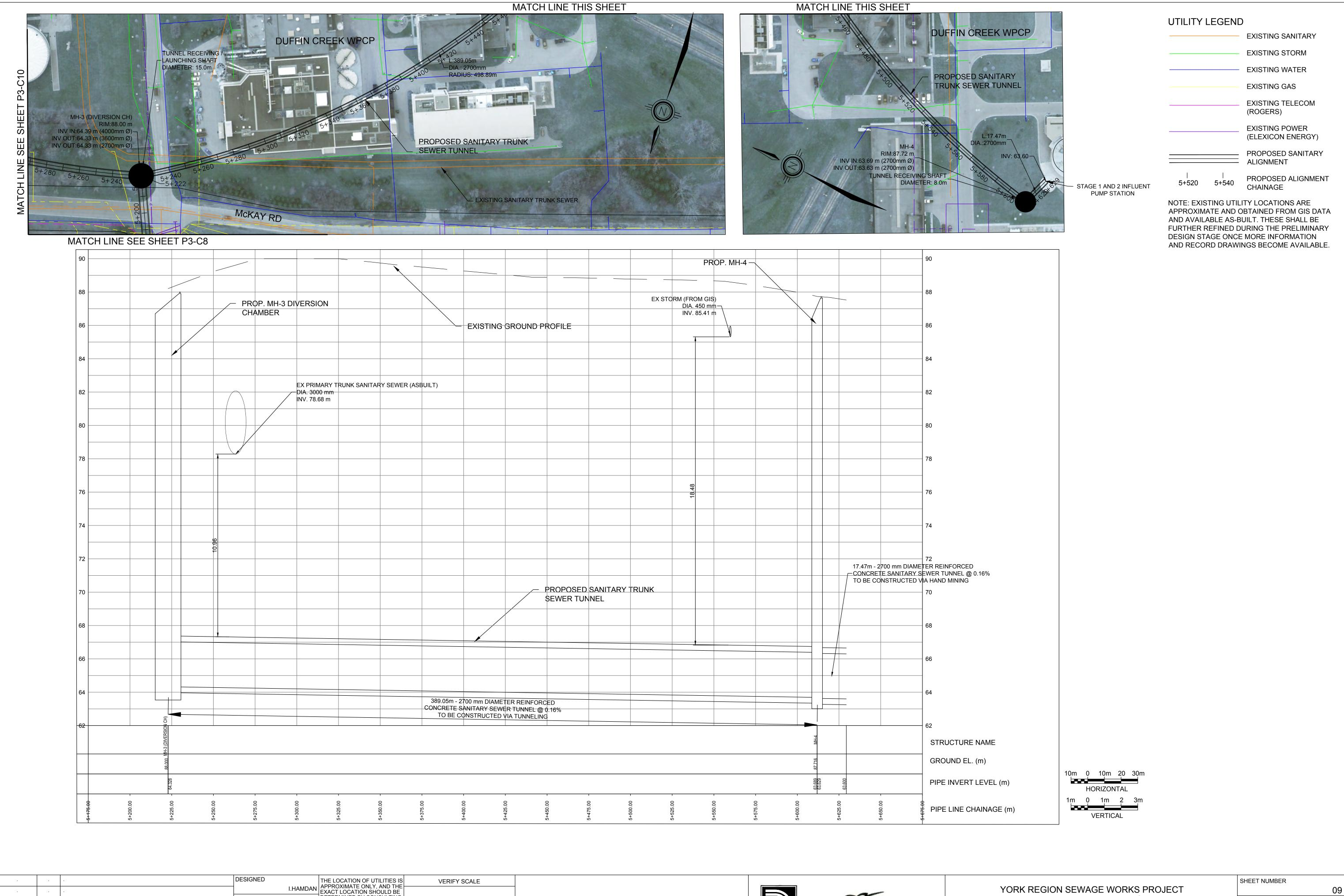
80

P3-C8

AUG 2023

DATE

Jacobs



Jacobs

DETERMINED BY CONSULTING

CONTRACTOR SHALL PROVE

AND SHALL BE RESPONSIBLE

FOR ADEQUATE PROTECTION
FROM DAMAGE DURING

SCALE

H = 1:1000

V = 1:100

G.HARTLEY

P.PARMAR THE LOCATION OF UTILITIES

D.BONTU CONSTRUCTION.

DRAFTED

CHECKED

APPROVED

IH · CLIENT'S COMMENTS INCORPORATED

REVISION

GH ISSUED FOR CONCEPTUAL DESIGN

AUG 2023

DATE

PRIMARY TRUNK TWINNING (P3)

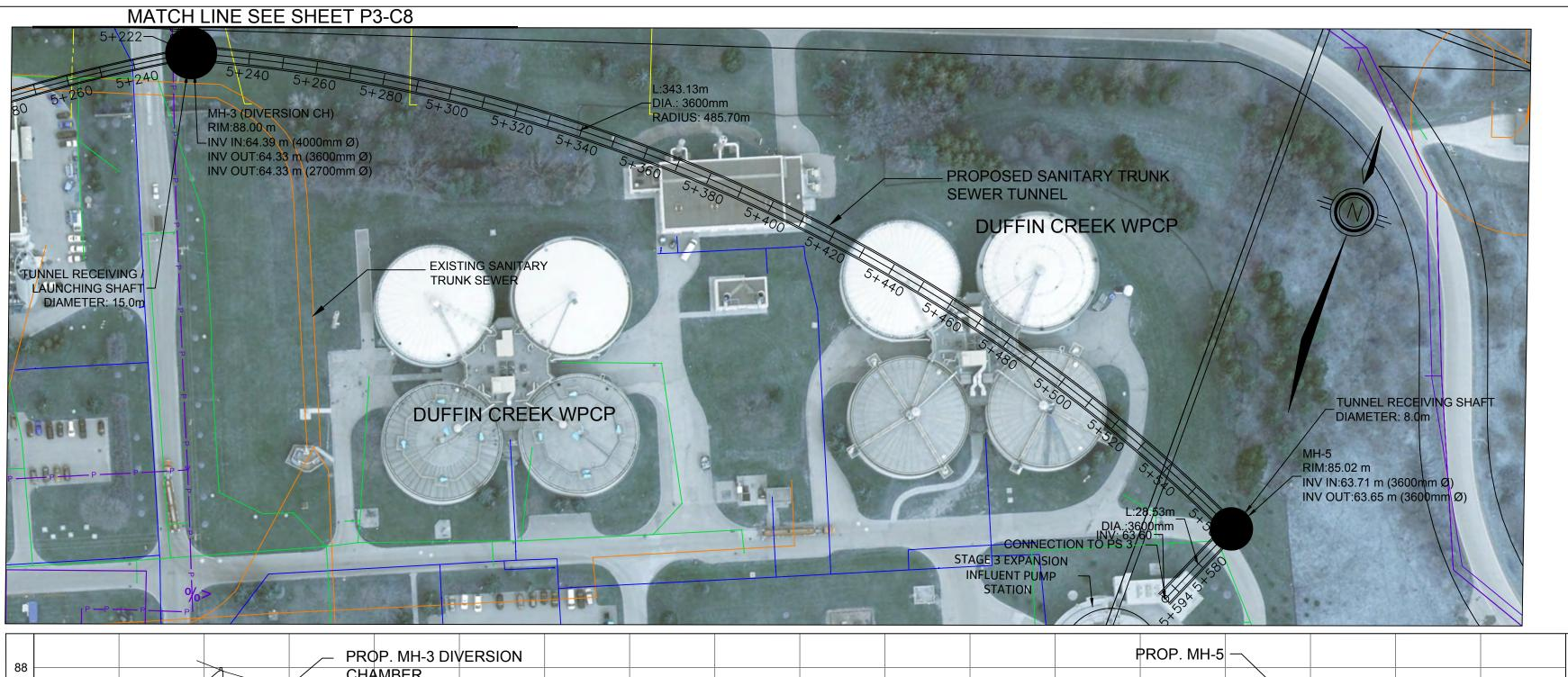
CONCEPTUAL DRAWINGS PLAN AND PROFILE

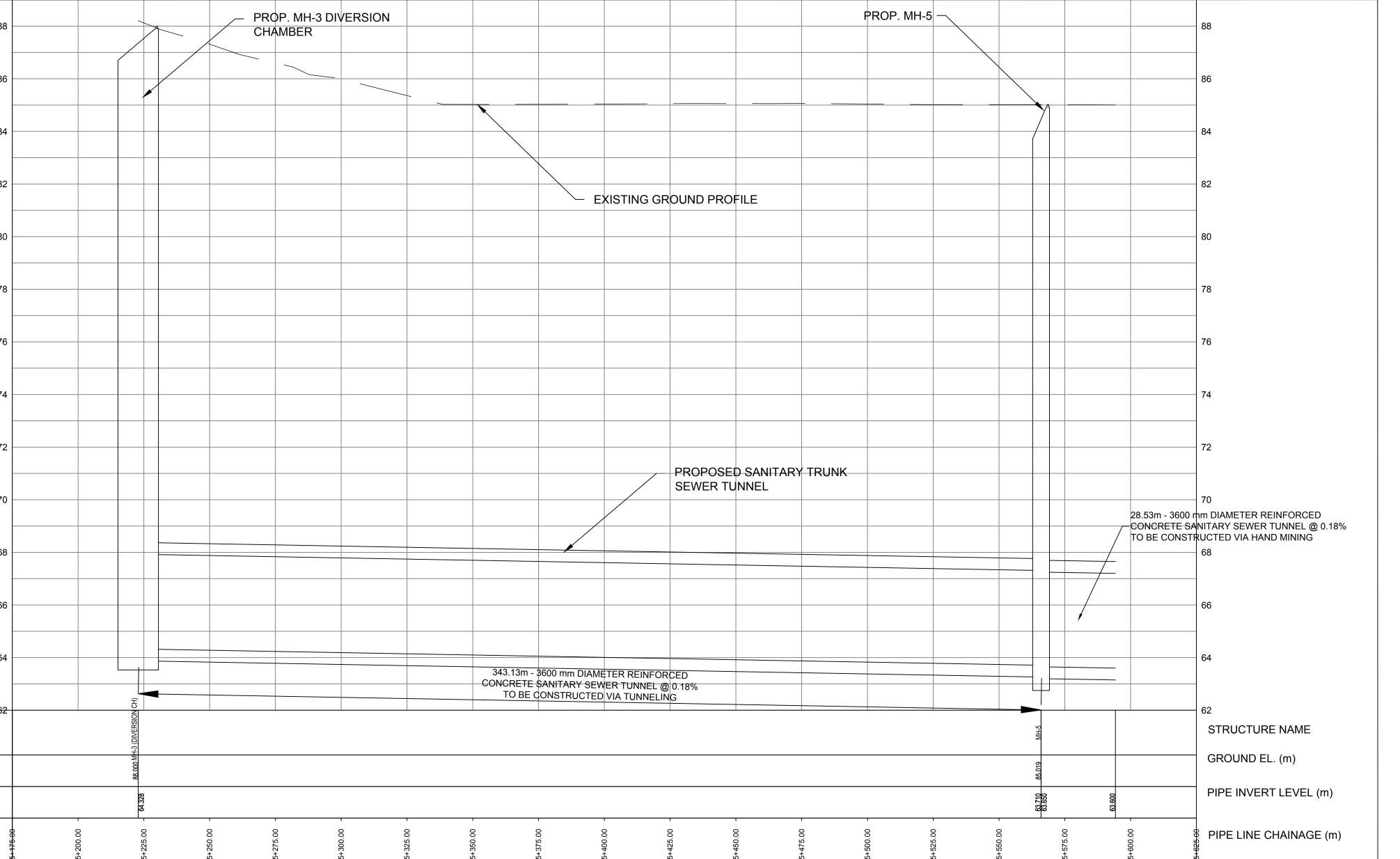
DRAWING NUMBER

P3-C9

CONTRACT NUMBER

STA. 5+223 TO STA. 5+629 (WEST)





UTILITY LEGEND

EXISTING STORM

EXISTING WATER

EXISTING GAS EXISTING TELECOM

(ROGERS)

EXISTING POWER (ELEXICON ENERGY)

EXISTING SANITARY


PROPOSED SANITARY ___ ALIGNMENT

PROPOSED ALIGNMENT CHAINAGE

NOTE: EXISTING UTILITY LOCATIONS ARE APPROXIMATE AND OBTAINED FROM GIS DATA AND AVAILABLE AS-BUILT. THESE SHALL BE FURTHER REFINED DURING THE PRELIMINARY DESIGN STAGE ONCE MORE INFORMATION AND RECORD DRAWINGS BECOME AVAILABLE.

10m 0 10m 20 30m HORIZONTAL 1m 0 1m 2 3m VERTICAL

1068592		•			DESIGNED	THE LOCATION OF UTILITIES IS	VERIFY SCALE
NH0	•	•			I.HAMD	EXACT LOCATION SHOULD BE	
C:\Users		•			DRAFTED	DETERMINED BY CONSULTING THE MUNICIPAL AUTHORITIES	
Ö.∷		•			CHECKED	EY AND UTILITY COMPANIES CONCERNED. THE	20115
ation:	1	SEPT 2023	IH ·	·CLIENT'S COMMENTS INCORPORATED	P.PARM	AR CONTRACTOR SHALL PROVE THE LOCATION OF UTILITIES AND SHALL BE RESPONSIBLE	SCALE
Loca	0	AUG 2023	GH ·	ISSUED FOR CONCEPTUAL DESIGN	APPROVED	FOR ADEQUATE PROTECTION	
<u>e</u>	NO.	DATE	NAME	REVISION	D BON	FROM DAMAGE DURING	





YORK REGION SEWAGE WORKS PROJECT PRIMARY TRUNK TWINNING (P3)

SHEET NUMBER 10 DRAWING NUMBER P3-C10

CONCEPTUAL DRAWINGS PLAN AND PROFILE STA. 5+223 TO STA. 5+594 (EAST)

CONTRACT NUMBER