


#### **OVERVIEW**

- To present an update on accessibility improvements at intersections
- Originally presented in April 2016
- Existing intersection challenges
- Meeting AODA requirements
- Completed projects
- Responding to community needs
- Existing constraints and lessons learned



# **EXISTING INTERSECTIONS**








# BATHURST STREET AT MILNER GATE / CHABAD GATE



## YONGE STREET AT UPLANDS AVENUE



# KEELE STREET AT FIELDGATE DRIVE / CROMWELL ROAD



## MEETING AODA REQUIREMENTS



#### ACCESSIBLE PEDESTRIAN PUSH BUTTONS

- Raised tactile arrow points in the direction of the pedestrian crossing
- Arrow vibrates when activated (after holding button for 3 seconds)
- "Cuckoo" for north-south
- "Chirp" for east-west
- Locator tone



#### TACTILE WALKING SURFACE INDICATORS

- Cast iron plates inlaid into concrete
- Set back from the back of curb
- Intended to be detectable under foot when walking
- Cast iron will become rust coloured (patina) over time
- The photo below is of an acceptable installation



## AN UNACCEPTABLE INSTALLATION



#### WAYFINDING (CURB RAMPS)

Until recently, York Region's standard had pedestrian crossings meet at a common curb ramp.

The solution is to separate the ramps by direction.



### **NEW WAYFINDING STANDARD**



# **COMPLETED PROJECTS**




### DAVIS DRIVE AT EAGLE STREET — BEFORE RECONSTRUCTION



### DAVIS DRIVE AT EAGLE STREET — AFTER RECONSTRUCTION



# MAJOR MACKENZIE DRIVE AT COLBORNE AVENUE




# KENNEDY ROAD AT UNIONVILLE GATE



# HIGHWAY 27 AT NASHVILLE ROAD




# RUTHERFORD ROAD AT ISLINGTON AVENUE



# BAYVIEW AVENUE AT DARIOLE DRIVE / BAYVIEW PARK LANE



# 14<sup>TH</sup> AVENUE AT RIVERWALK DRIVE




## RURAL INTERSECTIONS - DUFFERIN STREET AT KIRBY ROAD



# BATHURST STREET AT TOWER HILL



## **CONSTRUCTION IS DISRUPTIVE**



### QUESTION:

Based on your experience, is there anything that we can improve upon when it comes to intersection design?

#### RESPONDING TO COMMUNITY NEEDS

- Receive complaints from residents and these locations are prioritized
- There is funding dedicated to meeting the AODA requirements at intersections
- In 2018 two intersections will be reconstructed specifically for the purpose of meeting the AODA requirements
  - Keele Street at Dina Road
  - Keele Street at Cromwell Road / Fieldgate Drive

## **KEELE STREET AT DINA ROAD**



## **KEELE STREET AT DINA ROAD**



## YONGE STREET AT BRISTON ROAD - BEFORE



# YONGE STREET AT BRISTON ROAD - AFTER



### EXISTING CONSTRAINTS — HIGHWAY 27 AT NASHVILLE ROAD



### CONSTRAINTS - RUTHERFORD ROAD AT ISLINGTON AVENUE



# **LESSONS LEARNED**



# **LESSONS LEARNED**



#### ACCESSIBILITY FOR ONTARIANS WITH DISABILITIES ACT (AODA)

- Legislation ingrained in all we do
- Applies to:
  - "Extensive" work
  - Newly constructed or redeveloped public spaces
  - When practical
- Does not apply to:
  - Regular maintenance activities
- Ongoing implementation

#### **CURRENT PRACTICE**

- Implement AODA elements at intersections
- Monitor and maintain current inventory
- Respond to community needs
- Evaluate and update standards as necessary
- Support of Regional Council
- \$10M for improvements in 10-year Roads budget
- Informed by legislation, York Region resources, and trial and error

#### QUESTION:

What are your challenges when approaching and crossing an intersection?

### THANK YOU

Doug MacKay, P.Eng., MPA, PTOE, Manager, Engineering

Capital Planning and Delivery Transportation Services 1-877-464-9675 ext. 77579 doug.mackay@york.ca

