

Meeting of the Board of Directors on June 22, 2017

То:	York Region Rapid Transit Corporation Board of Directors
From:	Mary-Frances Turner, President
Subject:	Project Status Report - Q1-2017
Ref:	YORK-#742775

Recommendation

It is recommended that:

1. The Board receive the attached Project Status Report (from January 1, 2017 to March 31, 2017) for information.

Purpose

The purpose of this report is to provide the Board with an overview of the Corporation's project activities and financial updates for the period of January 1, 2017 to March 31, 2017.

Project Highlights

BUS RAPIDWAYS & STATIONS (BRT) PROGRAM

The Highway 7 East a BRT segment is in service

- Highway 7 East (H3) Bayview Avenue to South Town Centre (6.0 km) has been in service since August 2014.
- Total Performance certification received by the Owner's Engineer
- Minor utilities works continues with Rogers and expected to be completed by Q2-2017.

The Davis Drive BRT segment is currently in service

- The Davis Drive corridor (from Yonge Street to Highway 404) has been in service since December 2016
- Total performance certification has been received by the Owner's Engineer.
- Minor utilities works continues with Rogers and expected to be completed by Q2-2017.
- Boulevard and planting work is expected to be completed in the summer of 2017.

Highway 7 West BRT segment - East of Jane Street, is now complete

- On the Highway 7 West corridor (H2 VMC) from Bowes Road to Edgeley Boulevard, construction of roadway and boulevard east of Jane Street was completed and handed over in February 2017, with interim bus operations commencing.
- Construction continues along the rapidway west of Jane Street and canopy cladding and glass installation continue on the BRT Station.
- Full service of the rapidway to commence with the opening of the Toronto-York Spadina Subway Extension (TYSSE) subway in Q2-2018.

Yonge Street rapidway Design and Utility Relocations continue along in the Town of Richmond Hill and Town of Newmarket

- On the Yonge Street corridor (Y2.1, Y2.2, & Y3.2) utility relocation activities continue
 - Y3.2 (Savage Road/Sawmill Valley Drive to Davis Drive) Gas main relocation, telecommunications installation are complete with hydro works at 50% completion
 - Y2.1/Y2.2 (Richmond Hill Centre (Highway 7) to Major Mackenzie Drive/ Levendale Avenue to 19th Avenue/Gamble Road – all utilities relocations work continue
- Construction activities are progressing, and to-date, the project is 19% complete.
- RapidLINK, the Design-Build contractor has issued final design drawings for all 3 segments along the corridor which are currently under review.
- Construction of the water main in the Town of Richmond Hill is progressing and is approximately 40% complete.
- The overall project schedule and completion dates are currently under review by staff and will be finalized by the end of Q2-2017.

Remaining Highway 7 West rapidway relocation of the Centre Street water main is underway and expected to be completed by Q3-2017

- In the City of Vaughan, the second phase of rapidway construction is proceeding on Highway 7 West (H2-East & H2-West), from Yonge Street to Bowes Road and from Edgeley Boulevard to Helen Street.
- Construction activities for the Centre Street water main replacement works are underway with completion expected by Q3-2017.
- Utility relocations have commenced with Enbridge relocations on Centre Street and Alectra (Powerstream) on Bathurst Street.
- Rapid transit bus service is planned for the end of 2019, and the overall project is expected to be completed by Summer 2020.

FACILITIES AND TERMINALS PROGRAM

Cornell Bus Terminal located in the City of Markham

- Design and engineering work on the Cornell Terminal are currently underway and targeted to be completed in Q2-2017.
- Procurement activities for the Design-Bid-Build Construction contract is currently in progress, with the Request for Proposals (RFP) expected to be in market by Q2-2017 and contract award to follow.
- Completion of the project is anticipated by Q1-2018 and in-service in Q2-2018.

SmartCentres Place VMC (Vaughan Metropolitan Centre) Bus Terminal – located at Hwy. 7 West and Jane Street

- Construction of the facility commenced at the end of 2016 and is progressing.
- Project completion by December 2017, staged with the opening of TYSSE

Park 'n' Ride Facilities for rapid transit are being coordinated with the Transportation Master Plan Commuter Parking Strategy

• Staff continue to work with the Region on the integration of a commuter parking management strategy to create parking facilities in the rapid transit corridors .

 Procurement activities for the design & engineering services of an on-surface Park 'n' Ride facility located at Warden Avenue and Enterprise Drive, are underway and a request for proposal is targeted to be in market by the end of Q2-2017.

TORONTO-YORK SPADINA SUBWAY EXTENSION (TYSSE) PROGRAM

Construction of the TYSSE continues, and is on track to be in-service in December 2017

- Construction of the Region's subway stations are progressing well with more than 95% of station work completed at Pioneer Village, Highway 407 and VMC.
- Procurement activities for the Fare Equipment and ITS Systems at the three subway stations in the Region underway and the Request for Proposal (RFP) issued and contract award expected in Q2-2017.

RAPID TRANSIT FUTURE INITIATIVES

Planning work on the Yonge Subway Extension (YSE) from Finch Station to the Richmond Hill Centre Terminal is progressing

- In June 2016, the Provincial Government announced that it will be providing more than \$55 million to its transit agency – Metrolinx, to work with the Region, YRRTC, the City of Toronto and the TTC to advance the 15% design and preliminary engineering of the YSE.
- On June 23, 2016, York Regional Council also reaffirmed YSE as the top priority transit project by endorsing a report which directed Region and YRRTC staff to seek federal funding of \$36.3 million from the Public Transit Infrastructure Funds (PTIF), Phase I.
- In October, staff submitted an application and are now awaiting confirmation of funding –.

YRRTC continues to work with the Region and Metrolinx on the implementation of the Provincial Regional Express Rail (RER) Program

 YRRTC, York Region and Metrolinx continue to collaborate on many components of the Province's RER program, which includes participation in technical advisory meetings and discussions regarding new stations analysis.

Financial & Procurement Highlights

At the end of Q1-2017, Capital Expenditures are at \$48.3million – of which the Region's contribution is \$21.4 million (Table 1)

Capital Expenditures (\$Millions)	Regional Program (YTD) \$	Metrolinx Program (YTD) \$	Inception To-Date \$	Funding \$
BRT Rapidways & Stations *		26.8	1,133.9	1,784.2
BRT Facilities & Terminals	3.6		158.2	219.9
BRT Rapid Transit Vehicles	-		46.6	46.6
Toronto-York Spadina Subway Extension	17.8		1,065.8	1,329.2
Construction	14.1		1,026.8	1,274.9
Viva Concourse	3.7		10.7	14.0
Capacity Buy-In & Other	(0.0)		28.4	40.3
Yonge Subway Extension	0.1		4.2	95.6
Conceptual Design	-		4.1	4.3
Planning & PE	0.1		0.1	91.3
Rapidway Transit Initiatives	0.0		2.3	3.2
Total Capital Programs	\$21.5	\$26.8	\$2,411.0	\$3,478.8
Total York Regional Funded	\$21.4		\$485.2	\$764.8

Table 1 – YRRTC Capital Expenditures, Q1-2017

* Financials are net of Municipal & 3rd Party Recoveries

At the end of Q1-2017, Gross Operating Expenditures and Net Operating Expenditures are \$4.5 million and (\$4.2) million respectively (Table 2)

- Net Operating Expenditures of (\$4.2) million driven by timing of recognition of financing cost (Revenues):
 - \$3.6 million of Operating Recoveries for YRRTC and York Region staff and administrative costs from the Metrolinx Capital Program and Regional Capital Program
 - \$5.1 million of Revenues from Development Charges and Federal Gas Tax offsetting the Debt Principal and Interest Payments which are primarily for the TYSSE

Operating Expenditures (\$ Millions)	Total Operating Expenditures \$	Regional Operating Expenditures \$	Metrolinx Operating Expenditures \$
YRRTC Staff & Administration	2.8	0.6	2.1
York Region Staff & Administration	1.3	0.1	1.2
Net Financing Costs	0.4	0.4	0.0
Gross Operating	4.5	1.1	3.4
Recoveries from Capital Projects	(3.6)	(0.3)	(3.4)
Revenues from Development Charges & Federal Gas Tax	(5.1)	(5.1)	0.0
Net Operating - Tax Levy	(4.2)	(4.2)	0.0

Table 2 – YRRTC Operating Expenditures, Q1-2017

At the end of Q1-2017, approximately 93% of the \$1.695 billion funding for the Regional Capital Program has been committed and 75% has been spent

 Procurement activities in the current quarter were mainly for SmartCentres Place VMC Bus Terminal.

At the end of Q1-2017, approximately 96% of the \$1.784 billion funding for the Metrolinx Capital Program has been committed and 64% has been spent

 Other key procurement activities in Q1-2017 are the Utility Relocation contract increases to Alectra and Newmarket-Tay Hydro for the Yonge St. corridor and Rogers and Bell for the Highway 7 West BRT segment.

For more information on this report, please contact Michael Cheong, Chief Financial Officer, York Region Rapid Transit Corporation at 905-886-6767, Ext. 71015.

Mary-Frances Turner, YRRTC President

June 9, 2017 Attachment: (1)

νινλνινλνινλνινλνινλνινλνινλνινλ



York Region Rapid Transit Corporation





York Region Rapid Transit Corporation



Table of Contents

10	VIVANEXT RAPID TRANSIT SYSTEM NETWORK	4
	BUS RAPID TRANSIT (BRT) PROGRAM HIGHWAY 7 EAST (H3) DAVIS DRIVE (D1) HIGHWAY 7 WEST, VAUGHAN METROPOLITAN CENTRE (H2-VMC) YONGE STREET HIGHWAY 7 WEST AND BATHURST ST. FROM CENTRE ST. TO HWY. 7 ENTERPRISE DRIVE	8 5 9 7 8 10
3.0	FACILITIES AND TERMINALS PROGRAM OPERATIONS, MAINTENANCE AND STORAGE FACILITY (OMSF)	
3.1	FACILITIES AND TERMINALS PROGRAM	
3.2	FACILITIES AND TERMINALS PROGRAM PARK N' RIDE FACILITIES	
3.3	TORONTO-YORK SPADINA SUBWAY EXTENSION (TYSSE) PROGRAM SPADINA SUBWAY EXTENSION SMARTREIT VAUGHAN METROPOLITAN CENTRE (VMC) TERMINAL	16
3.4	YONGE SUBWAY EXTENSION (YSE) PROGRAM	19
4.0	PROCUREMENT ACTIVITIES	20
4.1	AWARDED CONTRACTS – NEW	20
4.2	AMENDED CONTRACTS – EXISTING	21
4.3	PROCUREMENTS IN PROGRESS	22
4.4	UPCOMING PROCUREMENTS	22
5.0	FINANCIAL UPDATES	23
5.1	CAPITAL EXPENDITURES SUMMARY	23
5.2	QUICKWINS – \$67.6 MILLION	24
5.3	METROLINX MASTER AGREEMENT - \$1.755 BILLION	24
5.4	FEDERAL CSIF CONTRIBUTION AGREEMENT – \$170.0 MILLION	26
5.5	TORONTO-YORK SPADINA SUBWAY EXTENSION PROGRAM – \$1.2 BILLION	27
5.6	YONGE SUBWAY EXTENSION PROGRAM	28
5.7	OPERATING EXPENDITURES SUMMARY	28
6.0	COMMUNICATIONS	29
6.1	GOVERNMENT RELATIONS	29
6.2	COMMUNITY ENGAGEMENT	29
APP	ENDIX 1: AWARDED CONTRACTS	34
APP	ENDIX 2: CONTRACT VALUE INCREASES, EXTENSIONS & CLOSURES	33
APP	ENDIX 3: PROCUREMENTS IN PROGRESS	36
APP	ENDIX 4: UPCOMING PROCUREMENTS	36



MANDATE

York Region Rapid Transit Corporation [YRRTC] is responsible for the planning, design and construction of the rapid transit network and related infrastructure.

The expertise of YRRTC lays in project management – design and engineering, procurement and financial management and community relations. A proven record of disciplined, community-focused project implementation, transparency and collaboration helps get the job done. Project management is backed by knowledge, leadership and innovation in planning great cities centred on new urbanism.

Governance

Board of Directors

YRRTC is a wholly-owned subsidiary and share capital corporation of The Regional Municipality of York. Its Board of Directors is comprised of elected officials from York Region. There is no private sector or other public sector representation on the YRRTC Board of Directors at this time.



Chairman of the Board Frank Scarpitti Mayor Markham



Vice-Chairman of the Board Maurizio Bevilacqua Mayor Vaughan



Director & CEO Wayne Emmerson Chairman and CEO The Regional Municipality of York



Director Dave Barrow Mayor Richmond Hill



Director Tony Van Bynen Mayor Newmarket



Jim Jones

Regional

Councillor

Markham

Director

Director Vito Spatafora Regional Councillor Richmond Hill

Executive Management Team and Reporting

From the Executive Management Team, the President reports to the Chairman of the YRRTC Board and the Chairman and CEO of York Region. Board meetings are held in the York Region Administrative Centre located in the Town of Newmarket. Public reports are posted online at <u>www.york.ca</u>.



President Mary-Frances Turner



Chief Financial Officer and Treasurer Michael Cheong



Chief Engineer Paul May

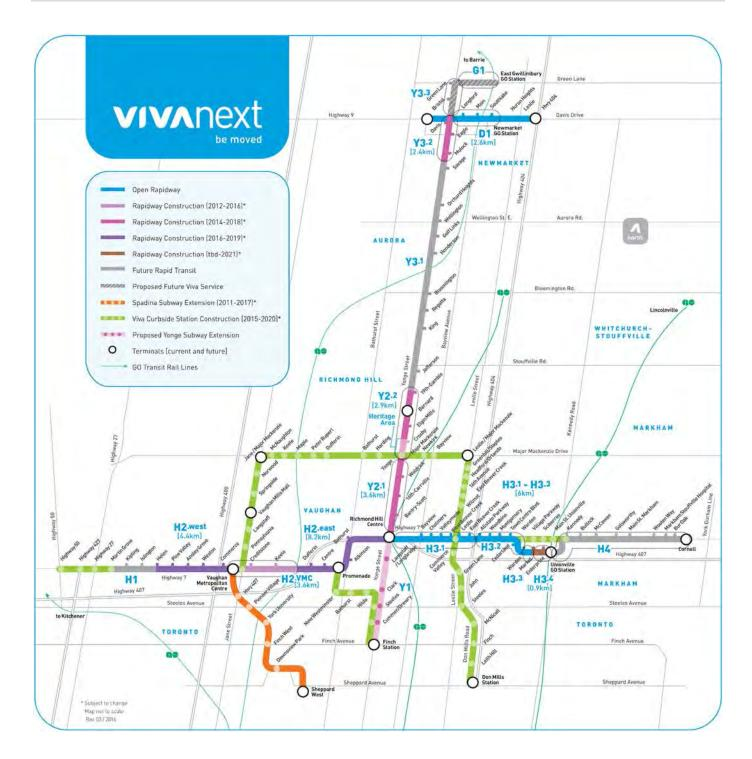


Chief Communications Officer Dale Albers





1.0 VIVANEXT RAPID TRANSIT SYSTEM NETWORK

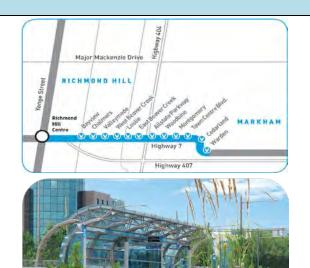




HIGHWAY 7 EAST - RICHMOND HILL CENTRE TO WARDEN AVENUE (H3)

Project Description

- The Highway 7 East (H3) rapidway extends 6.0 km from Richmond Hill Centre to Warden Avenue in the Town of Richmond Hill and the City of Markham, with 10 centrelane vivastations and one curbside station
- Construction commenced in late 2010 and the first segment from Bayview Avenue to Highway 404 has been in service since August 2013
- The second segment from Highway 404 to South Town Centre Boulevard (STC) has been in service since August 2014
- The final segment from STC to Warden Avenue was completed in December 2014 and service started in January 2015
- Since the opening of the first segment of the rapidway in August 2013, there has been an average decrease of 42% in travel time and a 10% increase in ridership



Progress Status Update

Utility Relocations

 Minor utility work (Rogers aerial to underground cabling activities) are ongoing and are expected to be completed by Q2-2017

Design-Build Construction

In September 2016, all deficiency and warranty work was completed

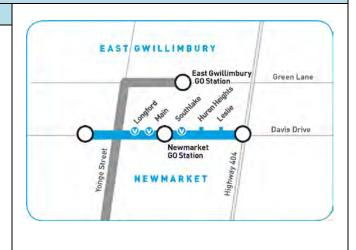




DAVIS DRIVE - YONGE ST. TO HIGHWAY 404 (D1)

Project Description

- The Davis Drive (D1) rapidway in the Town of Newmarket extends for 2.6 km from Yonge Street to Roxborough Road – just east of Southlake Regional Health Centre
- The rapidway includes 3 centre-lane vivastations and two curbside stations rapidway – completed in November 2015, and has been in service since December 2015
- Viva service continues east in mixed-use traffic, terminating at Highway 404
- The new service has recorded a 62% increase in ridership on the Viva yellow route since 2015 and approximately 33% travel time savings compare to curbside



Progress Status Update

Property

- The Union Hotel is in its final location with structural rehabilitation work underway
- Risk Assessment Program underway

Utility Relocations

- Overall utility relocations (gas, hydro and telecommunications)
- have been completed
- Rogers' aerial to underground cabling work continues and is expected to be completed by Q2-2017
- Upon completion of Rogers work, Newmarket-Tay Power will remove a few remaining poles

Design-Build Construction

- Boulevard and planting work was completed in July, with final handover in Q3 2016
- Total Performance was achieved in late December, with all deficiency works completed
- Warranty period and warranty work is on-going

Keeping the Public Informed

 Community Liaisons are available to work with the local businesses and residents to address any concerns and/or to keep the community informed of any remaining warranty work







HIGHWAY 7 WEST, VAUGHAN METROPOLITAN CENTRE - BOWES ROAD TO EDGELEY BOULEVARD (H2-VMC)

Project Description

- The H2-VMC rapidway refers to Highway 7-West, from Bowes Road to Edgeley Boulevard – it includes the construction of 3 centre-lane vivastations along the 3.6 km of rapidway
- East of Jane Street, the rapidway was completed at the end of 2016
- Substantial completion and handover took place for service launch of Viva Purple and YRT Route #77 using the rapidway as of February 26, 2016

Progress Status Update

Property

- All required properties are in possession and remediation work for acquired lands was completed last year
- A Risk Assessment "request for proposal," process will commence in Q2-2017

Utility Relocations

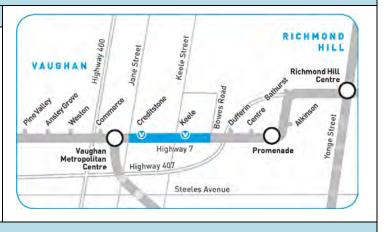
 West of Jane Street, Rogers telecommunications relocation work will be completed by early 2017

Design-Build Construction

- Overall construction work is approximately 86% complete
- The segment including boulevards west of Jane Street and Edgeley/Highway 7 intersection were handed over on February 24, 2017, minor deficiencies and remaining planting to be completed by mid-2017
- Interim bus operations on the completed rapidway east of Jane Street have commenced
- Welding of the major structural members of the VMC station canopy completed
- Grout under major structural components complete, barrier wall work is in progress

Keeping the Public Informed

- Construction bulletins continue to be issued as work progresses
- The Community Liaison team continues to work with local businesses and residents, and participates in community engagement events to key stakeholders and community groups
- Customer facing communications lead by YRT/Viva were out in February to direct people to the centre median. On-street customer service representatives were also available during the first week of YRT service in the rapidway. Social media channels were also leverage to communicate service launch, messaging originated from YRT and vivaNext shared and retweeted their communications.
 - YRT/Viva staff training of new rapidway opening January 18 & 25
 - Fire and EMS rapidway project overview in preparation for opening 4 sessions provided in February
 - The stakeholder subscription list currently has 1,723 contacts

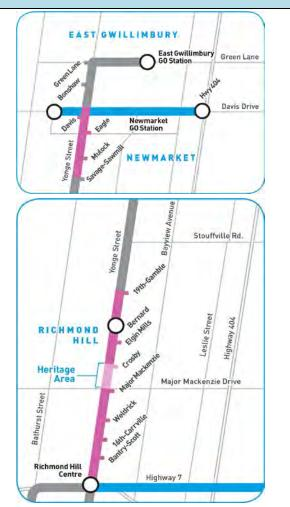




YONGE STREET – HIGHWAY 7 TO MAJOR MACKENZIE DR. (Y2.1); LEVENDALE AVE. TO 19TH AVE. (Y2.2); MULOCK DR. TO DAVIS DR. (Y3.2)

Project Description

- The Yonge Street (Y2.1) rapidway in the Town of Richmond Hill extends approximately 3.6 km from Richmond Hill Centre (Highway 7) to Major Mackenzie Drive and includes 4 centrelane vivastations
 - Pre-construction activities on Y2.1 commenced in mid-2014, followed by utility relocation works in 2016
- Yonge Street (Y2.2) rapidway in the Town of Richmond Hill, extends from Levendale Avenue to 19th Avenue/Gamble Road and includes 2.9 km of rapidway and 3 centre-lane vivastations
 - Pre-construction activities on Y2.2 commenced in mid-2014, followed by utility relocation works in 2016
- Yonge Street (Y3.2) rapidway in the Town of Newmarket extends approximately 2.4 km from Savage Road/Sawmill Valley Drive to Davis Drive and include 3 centre-lane vivastations
 - Pre-construction activities on Y3.2 commenced in mid-2014, followed by utility relocation works in 2015
- Project schedule and completion dates are currently under review







Progress Status Update

Property

- Phase II field investigations completed for all acquired lands final reports are being prepared and to be completed in Q2-2017
- Property infrastructure relocations (i.e. signs, lights and transformers) are currently underway

A Risk Evaluation for the corridor is currently underway

Utility Relocations

- Y2.1 and Y2.2 segment Potholing investigations to advance utility design and construction continued in Y2.1 and Y2.2
- Enbridge detailed design is 75% complete and relocation work is ongoing in both segments
- Powerstream, Bell and Rogers have all commenced relocation work in the segments
- Powerstream hydro pole installations are 99% complete
- Joint use Trench (JUT) work is underway north of Elgin Mills and is targeted for completion by July 1st
- Y3.2 segment Enbridge relocation 100% complete
- Telecommunication relocation work is complete and cable installation and service connections are underway
- Newmarket-Tay Hydro caisson installation is complete; pole installation, framing and cut overs is ongoing and is expected to be complete by July 1, 2017

Design-Build Construction

- IFC drawings submitted for Y3.2. IFC design drawings under review for Y2.2 and Y2.1.
- Retaining wall construction Gamble Avenue is complete. Most signs and transformers have been relocated in Y2.1 and Y2.2 in advance of the utility relocation work
- Water main construction in the Town of Richmond Hill is nearing 40% complete
- Road widening and surface improvements will begin in Y3.2 in May 2017

Keeping the Public Informed

- The Yonge Street data base has a total of 4,103 subscribers for the Richmond Hill and Newmarket community
- The Community Liaison team continues to work with local businesses and residents and participates in various community engagement events to key stakeholders and community groups:
 - Newmarket Councillor's Family New Year's event January 22
 - Pickering College 'Rapidway Construction Seminar' for Grade 7 students February 9
 - Newmarket Chamber of Commerce Economic Luncheon and 'Women in Business' luncheon provided project information booth – February 21 & March 9
 - St. Paul's Catholic elementary school, Newmarket February 27
 - Project presentations to the Town of Newmarket Bylaw team, condo residents March 23 & 29
 - YRT/Viva Transit Planning Public Information Session Richmond Hill Centre Terminal March 29





HIGHWAY 7 WEST (H2-WE), BATHURST AND CENTRE STREETS FROM YONGE STREET TO BOWES ROAD (H2-EAST) AND EDGELEY BOULEVARD TO HELEN STREET (H2-WEST)

Project Description

- The H2-WE rapidway refers to approximately 12.4 km of rapidway along Highway 7 West, Bathurst and Centre Streets and includes the construction of 10 centre-lane vivastations
- The Rapidway is expected to be in service by end of 2019



Progress Status Update

Property

- All required lands are now in possession
- Permissions to enter (PTEs) continue to be negotiated with property owners
- Private property infrastructure relocations are on-going (i.e. signs, light standards and transformers)
- Environmental Risk Evaluation for the corridor is underway

Utility Relocations

- Discipline Integration Team, utility workshops and utility schedule meetings continue with all utility companies to mitigate, advance and coordinate the utility work in both segments of the corridors
- Bell continues to work with Ministry of Transportation (MTO) and the Design-Builder (EDCO) to design and relocate Bell/YTN ducts crossing Highway 400, in order to meet Provincial requirements to remove and relocate all structures from the Highway 400 bridge
- The contractor continues to work with all utility companies to advance early utility work relocations, such as the Pine



- Valley Bell culvert work and the Bell mobility tower relocation at Dufferin & Centre Street
- Enbridge gas relocation work on Centre Street has commenced and continues
- Enhanced design submissions have been accepted for the corridors and detailed utility design continues



Design-Build-Finance (DBF) Construction

- Deficiency rectification for the Bathurst Street Water main replacement are completed
- Construction for the Centre Street Water main replacement is ongoing
- Temporary Traffic Signal Installations on Bathurst Street and Centre Street continue
- 90% and 100% design submissions for the various design components continue
- Key meetings continue with the Ministry of Transportation (MTO), and the Toronto and Region Conservation Authority (TRCA) and other stakeholders to resolve further design work and to acquire permits
- The Project is scheduled to be in service by the end of 2019, and the project is scheduled to be completed by the end of 2020

Keeping the Public Informed

- The subscription list for theses corridors is currently over 2,538 contacts with initiatives in the spring rolling out to increase the contact lists
- Community outreach program has been advanced with local businesses and residents to inform the community of upcoming rapidway activities and construction impacts and this includes participation in various community engagement events to the key stakeholders (and has a reach of over 70 people):
 - YRCDSB Transportation Division provided project overview and discussed strategies to mitigate impacts and communicate updates with schools and parents – January 26
 - Condo Board meetings provided project overview to boards' Annual General Meeting January 30 & February 23
 - Westmount Collegiate Institute project overview to principal and staff– February 17 follow up with Parents' Council – March 22
 - Vaughan Chamber of Commerce Mayor's Luncheon networking opportunity with City of Vaughan businesses – February 22
 - Ambria Condo Board and Residents' Meeting December 14
- Project information booths were set up at a variety of community events:
 - Vaughan Business Expo engaged with over 100 businesses February 1
 - Chartwell Costantia Retirement Centre March 7
 - City of Vaughan Transportation Town Hall: hosted by MPP Steven Del Duca participated on the panel and provided project information – March 13
 - YRT/Viva Transportation Planning Public information Centre engaged with over 60 residents March 21



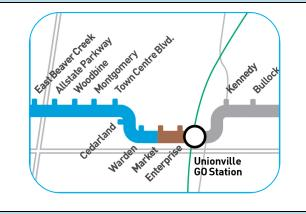




ENTERPRISE DRIVE - BIRCHMOUNT ROAD TO JUST EAST OF KENNEDY RD. (H3.4)

Project Description

- The H3.4 rapidway will connect the existing Enterprise Drive rapidway at Birchmount Road, and will continue through Markham Centre, east to Kennedy Road
- The project includes approximately 1.2 km of rapidway and 1 centre-lane vivastation



Progress Status Update

Progress Update

- Design of H3.4 is on hold given a number of transportation, development, and mobility hub studies that are required for Markham Centre
- These initiatives are being coordinated between the City of Markham, Metrolinx and YRRTC
- The identification and evaluation of Alternative Alignments to the Environmental Assessment (EA) approved the H3.4 alignment in Markham Centre
- A Mobility Hub study is currently underway led by Metrolinx, in partnership with the City of Markham and YRRTC





3.0 FACILITIES AND TERMINALS PROGRAM

OPERATIONS, MAINTENANCE AND STORAGE FACILITY (OMSF)

Project Description

- The Operations, Maintenance and Storage Facility (OMSF) is a 24-acre site, with a 481,679 square foot LEED Silver Certified Design facility located at Headford Business Park in the Town of Richmond Hill (at Leslie Street and 16th Avenue)
- It includes energy-efficient and environmentally-friendly features such as energy efficient lighting and heating systems, a "cool roof" to save on cooling costs and a rainwater recycling system
- The facility was constructed to accommodate 196 buses on opening day and up to 250 articulated buses over time
- Lands and land-related matters for the project are funded 100% under the QuickWins Agreement with the Province
- Design and construction for the project are funded under the Federal-CSIF Contribution Agreement and York Region (50-50 cost share)
- The facility is comprised of four main areas:
 - 1. Administrative Building
 - 2. Storage Garage
 - 3. Repair Garage
 - 4. Bus Wash

Progress Status Update

The Operations, Maintenance and Storage Facility (OMSF) is 100% complete.













3.1 FACILITIES AND TERMINALS PROGRAM

CORNELL TERMINAL

Project Description

- The Cornell Terminal is a planned 11-bay bus terminal located in the City of Markham, at Highway 7 East and Ninth Line – near Markham-Stouffville Hospital (MSH)
- It will connect Viva service with the East Markham local YRT transit routes and future connections with the Durham Transit and GO bus services
- Lands and land-related matters for the project are funded 100% under the QuickWins Agreement with the Province
- Design and construction for the project are funded under the Federal-CSIF Contribution Agreement and York Region (50-50 cost share)



Progress Status Update

Design-Bid-Build Construction

- Value engineering on the 100% design is underway with Issued-for-Tender design targeted to be completed in Q2-2017
- Coordination and consultation with City of Markham is on-going site plan presented to Markham's Development Services Committee in June 2016, and the site plan has been re-submitted for its second review.
- Continuing coordination of design and construction of the future roads network adjacent to the terminal with City of Markham staff and Diamondwood developers group
- Pre-qualification activities for the Design-Bid-Build Construction contract currently underway, with the construction tender targeted for release Q2-2017
- Project expected to be delivered and in service in 2018



3.2 FACILITIES AND TERMINALS PROGRAM

PARK 'n' RIDE FACILITIES

Project Description

- Rapid Transit Park 'n' Ride facilities are being built in support of the Bus Rapidways Transit System in York Region
- The Facilities have been developed based on an integrated Park 'n' Ride strategy for YRT-Viva Region-wide incorporating the Transportation Master Plan updated directions and tying as well as the Viva projects that have been completed or under construction

Davis Drive Park n' Ride

- The carpool lot located at Davis Drive and Highway 404 is owned by the Ministry of Transportation and is expanded to a Park n' Ride facility for York Region Transit (YRT-Viva) and GO Transit
- This facility went in service in late November 2015
- The facility consists of:
 - 200 parking spots
 - Two platforms for GO buses
 - Two platforms for YRT-Viva buses plus a bus layover area and one-two bus shelters for GO and YRT-Viva

The Davis Drive Park n' Ride is complete

 The design and construction for this facility was 100% funded and delivered by GO Transit

Warden Jug Handle Park n' Ride

- Park n' Ride facility will be located at Warden Avenue and Enterprise Drive, and is planned as an on-surface parking facility that is 100% funded by the Region
- Procurement activities for Engineering services are underway – RFP is targeted to be in market in Q2-2017
- Outcome of Engineering services (including geotech investigations, and flood plain analysis) will determine next steps regarding development of the site
- Market sounding to occur in 2017 to accompany technical recommendations

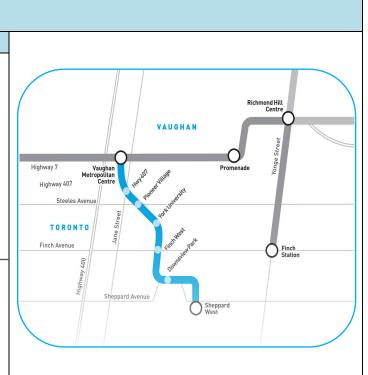


3.3 TORONTO-YORK SPADINA SUBWAY EXTENSION (TYSSE) PROGRAM

SPADINA SUBWAY EXTENSION

Project Description

- This project is an 8.6 km subway extension from the existing Downsview Subway Station to the Vaughan Metropolitan Centre (VMC) area at Highway 7 and West of Jane Street
 - 6.2 km from Downsview Subway Station to Pioneer Village Subway Station – in the City of Toronto => 60% of the subway extension
 - 2.4 km from Pioneer Village Subway Station to Vaughan Metropolitan Centre Subway Station – in York Region => 40% of the subway extension
- Funding of \$3.184 billion for the project, the contribution of York Region is now \$603.8 million – as approved by Council in February 2016
 - \$1.274 billion or 40% of the funding is to be spent in the Region



Tunneling

Two 5.4 metre diameter twin tunnels bored from the Downsview Subway Station to the VMC Subway Station – connecting the existing system to the six new stations, three of which are located in the Region

TTC Project Progress Status (per the TYSSE works report of January 2017)

 Rail and track installation and electrical and systems installation continues as segments become available



Photo by TTC



Subway Stations in York Region: Pioneer Village, Highway 407 and Vaughan Metropolitan Centre (VMC)

Pioneer Village Subway Station

- Subway Station is located on Steeles Avenue, with the north half of the station located in the City of Vaughan
- Station includes a fully accessible subway entrance, a five-bay YRT bus terminal with customer amenities, a TTC bus terminal, a Passenger Pick-Up and Drop-Off (PPUDO) facility, and a commuter parking facility accommodating approximately 1,900 cars

TTC Progress Status Update (per the TYSSE works report of January 2017)

- Construction progress at 95.9% with substantial performance date of end of June 15, 2017
- 90% of footing and foundation in place
- Base layer of pavement is in place
- Work on shop drawings for canopies is ongoing
- Installation of perforated weathering steel panels on the platform side of the smoke baffle ongoing
- Power and electrical works continue in the switchboard room
- Work on elevators and escalators ongoing at all station levels

Highway 407 Subway Station

 Subway Station includes an 18-bay bus terminal for GO Transit and YRT, a PPUDO facility, and a commuter parking lot for approximately 600 cars

TTC Progress Status Update (per the TYSSE works report of January 2017)

- Construction progress at 95.6% with forecast substantial performance date is September 30, 2017
- Architectural, mechanical and electrical installation continues at the station and bus terminal
- Work is progressing on the station wall cladding and false ceiling installation
- Construction of the commuter parking lot and landscaping continues

VMC Subway Station

Subway Station is the terminus of the Spadina Subway Extension and includes the station's entrance building, a direct underground connection to the Viva BRT Station on Highway 7 West, a direct underground tunnel to the SmartCentres Place VMC Bus Terminal and a connection tunnel under Millway Avenue

TTC Progress Status Update (per the TYSSE works report of January 2017)

- Construction progress at 95.3% with forecast substantial completion date of March 31, 2017
- Mechanical, electrical and fire protection installations continue
- Flooring and wall tiling works progressing on the concourse and platform levels
- Permanent power connected to the switchgear in the station and traction power substation completed
- Stairs and escalator support poured in the VIVA entrance marking the last major concrete pour for the site

Viva BRT Concourse

 Viva BRT Concourse – the direct pedestrian access interface between the VMC Subway Station and Viva BRT at Highway 7 and west of Jane Street

Progress Status Update

- Construction completion at 70%
- Completion of concrete raft slab caisson cap on the North and South elevations is complete
- Site service underground conduits installation 80% complete; sanitary line installation 100% complete; backfill West of BRT 60% complete



SMARTCENTRES PLACE VMC (VAUGHAN METROPOLITAN CENTRE) BUS TERMINAL

Project Description

- SmartCentres Place Bus Terminal VMC is a local transit terminal forming part of an integrated transit facilities hub at the terminus of TYSSE in the Vaughan Metropolitan Centre area
- Passengers embarking and disembarking from buses at the Spadina Subway Extension's final station starting in December 2017, will do so at the SmartCentres Place Bus Terminal VMC
- The terminal is a planned 9-bay bus terminal located at the VMC Subway Station designed to accommodate six platforms for YRT-Viva services
- It is located over the tail track of the VMC Subway Station and directly connected to the subway concourse by means of an underground pedestrian tunnel
- Concept for the terminal has been developed jointly with SmartCentres to form an integrated assembly of transit facilities and to be in keeping with the overall master plan for the district
- Lands for the project were 100% funded by TYSSE; and the Design and Construction for the project are funded by TYSSE, York Region and SmartCentres

Land Acquisition Staging and Access

The Region has been managing and coordinating the land acquisitions for TYSSE and YRRTC – with ongoing coordination to ensure access to lands aligns with the target opening date of the terminal (December 2017), which is in sync with the opening of the TYSSE

Progress Status Update

- Final design was completed and the construction contract was awarded Bondfield Construction Company Limited (BCCL) in October 2016
- BCCL mobilized on site first week of December
- Site plan application activities are on-going with City of Vaughan
- Design for the Millway Avenue is underway with the City of Vaughan, with on-going coordination with TYSSE, SmartREIT, and YRRTC
- Key project milestones achieved to date:
 - Foundations almost complete
 - Concrete walls on either side of pavilion have been poured
 - underground ductwork and conduits installed
- Projected completion by December 2017, to be staged with the opening of the TYSSE







3.4 YONGE SUBWAY EXTENSION (YSE) PROGRAM

Project Description

This project relates to a proposed 7.4 km extension of the existing Yonge Subway, from the Finch Station to the Richmond Hill Centre, plus the underground train storage facility North of Richmond Hill Centre – this project is included in the Metrolinx's "Next Wave Projects"

Progress Status Update

- With the environmental assessment approved in 2009 and the conceptual design approved in 2012, this project is now advancing to the preliminary design and engineering study stage
- On June 2, 2016, the Provincial Government announced that it is providing more than \$55.0 million to its transit agency – Metrolinx, to work with the Region, YRRTC, the City of Toronto and the TTC to advance the 15% design and preliminary engineering of the YSE
- On June 23, 2016, Council reaffirmed YSE as the number one priority transit project by endorsing a report which directed Region and YRRTC staff to seek federal funding of \$36.3 million from Public Transit Infrastructure Fund (PTIF), Phase I – in addition to the provincial funding announcement of \$55.0 million
- Staff submitted accordingly to PTIF in October last year, and are currently awaiting confirmation of funding
- A total investment of \$91.3 million, allows for the advancement of 15% design and preliminary engineering work required, for the project to be "procurement-ready" by 2019
- The work program for the 15% design and preliminary engineering of the YSE is approved in the 2017 Multi-Year Capital Budget of YRRTC – and will enable the procurement of the construction activities by 2019
- In collaboration with the Region, YRRTC continues to advocate for provincial and federal funding in the amount of \$4.0 billion (in 2016 dollars) estimated for the construction of the YSE







4.0 PROCUREMENT ACTIVITIES

All tables express values exclusive of taxes.

4.1 AWARDED CONTRACTS – NEW

Procurement activities for Q1 2017 were for a total of nearly \$400K, primarily driven by:

Facilities & Terminals Direct purchases for the SmartCentres Place VMC Bus

The below table identifies a *Categorized Summary of YRRTC Contract Awards* – a total of 4 contracts (please see details in Appendix 1):

Category		Total
Property	Total (\$)	\$49,425.00
Property	Count	1
Construction	Total (\$)	\$100,000.00
Construction	Count	1
Facilities & Tourningle	Total (\$)	\$236,453.79
Facilities & Terminals	Count	2
Total (\$)		\$385,878.79
Total Count		4

4.2 AMENDED CONTRACTS – EXISTING

In Q1, total increases to existing contracts were for \$25 million – primarily driven by the increase of approx. \$16M to the Newmarket-Tay Hydro and Alectra/Powerstream Utility Relocations contract for the Yonge St. Bus Rapidway in the Town of Newmarket (please see details in Table 1 of Appendix 2).

In addition, 13 existing contracts were extended (please see details in Table 2 of Appendix 2); and 16 existing contracts were closed off – (please see details in Table 3 of Appendix 2).

Category	Activities	Q1-2017
BRT Property	Closed	11
	Date Changes	4
	Increased Amounts	\$ 6,536.30
BRT Construction	Closed	5
	Date Changes	6
	Increased Amounts	\$ 24,955,266.69
Communications	Closed	-
	Date Changes	1
	Increased Amounts	-
Subway	Closed	-
	Date Changes	1
	Increased Amounts	-
Preliminary Engineering	Closed	-
	Date Changes	1
	Increased Amounts	-
Total Closed		16
Total Date Changes		13
Total Increased Amounts		\$24,961,802.99

The table below identifies a *Categorized Summary of YRRTC Contract Amendments*:

* Closed – refers to contracts closed during the period.

** Date Changes – refers to total number of contracts extended for the period.

*** Increased Amounts – refers to increases to existing contracts for the period – due to contingencies and/or added scope.

As at Q1-2017, with the procurement activities related to existing and new contracts as well as soon-to-be executed agreements, total financials for program are \$3.279 billion out of the funding availability of \$3.479 billion.

- Metrolinx Capital Program of \$1.784 billion \$1.729 billion or approximately 96% committed
- Region Capital Program of \$1.695 billion \$1.575 billion or approximately 93% committed



4.3 PROCUREMENT ACTIVITIES IN PROGRESS, NEW CONTRACT AWARDS

Category	Estimated Project Start Period	Total	
Corporate	Q2, Q3-2017	3	
BRT Property	Q2-2017	1	
BRT Construction	Q2-2017	3	
Subways	Q2-2017	1	
Facilities & Terminals	Q2-2017	2	
Total		10	

The table above identifies a Categorized Summary of *YRRTC Procurement Activities in Progress* – a total of 10 contracts (please see details in Table 1 of Appendix 3) in the works.

4.4 UPCOMING & PLANNED PROCUREMENT ACTIVITIES, NEW CONTRACT AWARDS

Upcoming procurements scheduled over the next 90 days, with potential cumulative contract awards valued at nearly \$40.7 million. Significant procurement activities include:

Regional Capital Program

- Cornell Bus Terminal Construction
- YSE Preliminary Engineering

The following table provides a *Summary of YRRTC Upcoming Procurements* that have not yet been advertised, categorized by the anticipated project start date (please see details in Appendix 4):

Catagori	Estimated Value	Estimated	d Project St	art Period
Category	Estimated value	Q2-2017	Q3-2017	Q4-2017
Corporate (1)	\$100,001 to \$500,000		1	
BRT Property	\$50,001 to \$100,000	4		
(5)	\$100,001 to \$500,000	1		
	\$50,001 to 100,000	1		
BRT Construction (7)	\$1,000,001 to \$5,000,000	5		
(7)	>\$5,000,000	1		
Cubure	\$25,001 to \$50,000	1		
Subways	\$50,001 to \$100,000	1		
(3)	>\$5,000,001	1		
Facilitias Q Tarminala	\$25,001 to \$50,000	1		
Facilities & Terminals	\$100,001 to \$500,000		1	
(3)	>\$5,000,000	1		
Grand Total (19)		17	2	0



5.0 FINANCIAL UPDATES

5.1 CAPITAL EXPENDITURES SUMMARY

= YRRTC is the program manager for rapid transit infrastructure that has a total funding of \$3.479 billion. By 2020/2021, the Region will see the project delivery of:

- 34.6 km of dedicated bus rapidways with 41 stations along Highway 7, Yonge Street and Davis Drive
- 8.6 km of Spadina Subway extension to Highway 7 and west of Jane Street with three subway stations in York Region
 Pioneer Village, Highway 407 and Vaughan Metropolitan Centre
- One Operations, Maintenance & Storage Facility at Headford Business Park
- Two Bus Terminals at the Vaughan Metropolitan Centre and Cornell Community
- Six Park 'n' Ride Facilities
- Fifty-Three 60-foot articulated vehicles

Current Capital Program – \$3.479 billion:

The total value of the capital programs being delivered carries a value of \$3.479 billion, with the Region's contribution at \$764.8 million and the remainder funded by senior levels of Government.

- Federal = 12% or \$400.4 million
- Provincial = 66% or \$2.3 billion
- York Region = 22% or \$764.8 million

Above funding of the capital programs includes the executed agreements of the \$67.6 million from the QuickWins Contribution Agreement, the \$1.755 billion from the Metrolinx Master Agreement and the \$170.0 million from the Canada Strategic Infrastructure Fund (CSIF).

Capital expenditures were approximately \$48.3 million this quarter, bringing total expenditures to \$2.411 billion since inception of the Capital Programs. The main drivers of the expenditures are:

- Construction activities for the Bus Rapidways and Stations (BRT) Program \$26.8 million
- Construction activities for SmartCentres Place VMC Bus Terminal \$3.7 million
- Construction of the Toronto-York Spadina Subway Extension (TYSSE) \$17.8 million

Summary of Capital Expenditures – Q1-2017 and Inception To-Date

Program	Expenditures Year-to-Date	Expenditures Inception to-Date	Total Budget *	Budget Remaining	% Remaining
BRT Rapidways and Stations *	26,832,004	1,133,942,072	1,784,207,363	650,265,291	36%
BRT Facilities & Terminals	3,599,650	158,159,994	219,897,220	61,737,226	28%
BRT Vehicles - viva Buses	-	46,637,016	46,637,017	-	Completed
Toronto-York Spadina Subway Extension (TYSSE)	17,809,377	1,065,834,063	1,329,244,670	263,410,607	20%
Yonge Subway Extension (YSE) - Conceptual Design	-	4,093,890	4,308,188	214,298	5%
Yonge Subway Extension (YSE) - Planning & PE	71,443	71,443	91,300,000	91,228,557	100%
Rapidway Transit Initiatives	33,524	2,282,512	3,165,909	883,397	28%
Total	\$48,345,998	\$2,411,020,990	\$3,478,760,367	\$1,067,739,377	31%

* Budget is net of Municipal and 3rd Party Recoveries, and that includes the TYSSE contractor delay claims of \$160.0M

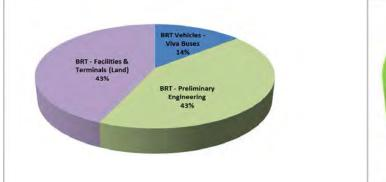


5.2 QUICKWINS CONTRIBUTION AGREEMENT – \$67.6 MILLION

A total of \$105.6 million was announced as *QuickWins* funding. Under this provincial announcement, this funding consisted of a \$67.6 million in funds advanced and an additional contribution of \$38.0 million – which was subsequently transferred and included in the Metrolinx Master Agreement of \$1.755 billion.

QuickWins Project Components – per Capital Budget

Funding Sources





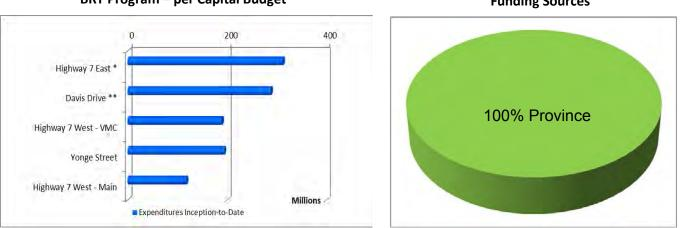
Program	Expenditures Year-to-Date	Expenditures Inception-to-Date	Total Budget
Enterprise Dr. (PE & Construction)	-	19,038,130	
Davis Drive (PE)	-	1,652,933	<u> </u>
Highway 7 West - VMC (PE)	-	660,347	
Highway 7 West - Main (PE)	-	6,918,831	<i></i>
Yonge Street (PE)	-	590,827	22Z
BRT Facilities & Terminals (Land)	16,338	28,401,979	~~~~
BRT Vehicles - viva Buses	-	9,357,200	11T.
Total	\$16,338	\$66,620,248	\$67,600,000

5.3 METROLINX MASTER AGREEMENT - \$1.755 BILLION

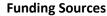
Funding 100% of the Bus Rapidways and Stations (BRT) Program in York Region – as per 'The Big Move' announcement for transportation infrastructure plan in the Greater Toronto and Hamilton Area (GTHA), the Metrolinx Master Agreement of \$1.755 billion includes:

- \$38.0 million in funding remaining from the original *QuickWins* announcement of \$105.6 million
- \$85.0 million for the Provincial 'CSIF' funding announcement
- \$1.4 billion announcement, plus escalation to Year 2021





BRT Program – per Capital Budget



The expenditures versus this funding agreement for the first quarter of 2017 were \$26.6 million – bringing the total expenditures to \$1.105 billion since the inception of the program – approx. 35% of the rapidways completed.

- Highway 7 East (H3) rapidway – from Bayview Ave. to South Town Centre, in service since August 2014
- Davis Drive (D1) BRT rapidway – from Yonge St. to Hwy. 404, in service since December 2015
- Highway 7 West, Vaughan Metropolitan Centre (H2-VMC) rapidway – East of Jane St. segment is now complete and in service Q1-2017; the West of Jane St. segment will be completed and in service by Spring 2018, soon after the opening of the Toronto-York Spadina Subway Extension (TYSSE)

Project	Expenditures Year-to-Date	Expenditures Inception-to-Date	Total Budget
Highway 7 East *	260,417	312,595,993	(///
Davis Drive **	979,442	288,207,023	////
Highway 7 West - VMC	2,421,048	189,577,653	
Yonge Street	13,006,603	194,021,078	
Highway 7 West - Main	9,804,287	117,941,541	
Enterprise Dr.	122,610	2,480,992	1111
Total	\$26,594,406	\$1,104,824,280	\$1,755,000,000

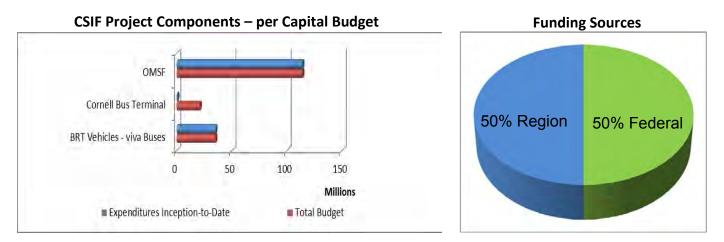
* Year-to-date and Inception-to-date Expenditures still reflect Municipal and 3rd Party Works which are in the process of being reimbursed ** Year-to-date and Inception-to-date Expenditures still reflect Municipal and 3rd Party Works which are in the process of being reimbursed and acquisition costs for surplus lands where a work programto dispose-sell is underway



5.4 FEDERAL CSIF CONTRIBUTION AGREEMENT – \$170.0 MILLION

The Federal Canada Strategic Infrastructure Fund (CSIF) Contribution Agreement – valued at \$170.0 million, was executed on March 15, 2011 – a 50-50 contribution partnership between the Federal Government and the Region.

Distribution of Funding by Project Component – \$170.0 million:



With the acquisition of the 39 buses (60-foot articulated vehicles) and the completion of (OMSF), two of the three project components within the CSIF Contribution Agreement are now closed. The last project component – Cornell Terminal, is scheduled to be completed by Spring 2018. Year-to-date expenditures include design, procurement and program management activities.

For the first quarter in 2017, expenditures were \$0.1 million, bringing the total expenditures to \$149.7 million since inception of the program – as illustrated in the table below:

Project	Expenditures Year-to-Date	Expenditures Inception-to-Date	Total Budget*	Budget Remaining	% Remaining
Operations, Maintenance and					
Storage Facility (OMSF)	-	113,970,815	113,970,815	-	Completed
Cornell Bus Terminal	95,937	627,411	20,898,810	20,271,399	97%
BRT Vehicles - viva Buses (39)	-	35,130,375	35,130,375	-	Completed
Total	\$95,937	\$149,728,601	\$170,000,000	\$20,271,399	12%

* Budget is net of Municipal and 3rd Party Recoveries

5.5 TORONTO-YORK SPADINA SUBWAY EXTENSION PROGRAM – \$1.3 BILLION

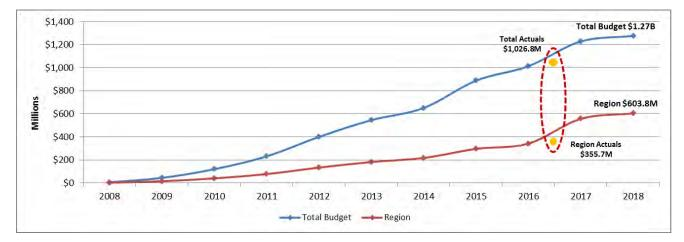
The total budget committed by the funding partners towards Toronto-York Spadina Subway Extension (TYSSE) is \$3.184 billion, of which \$1.3 billion worth of assets (40.04%) are being built in York Region:

York Region's commitment to TYSSE Construction is now \$603.8 million

Summary of Capital Expenditures – Q1-2017 and Inception To-Date

Project	Expenditures Year-to-Date	Expenditures Inception-to-Date	Total Budget	Budget Remaining	% Remaining
York Region - Capacity Buy-In	-	20,000,000	29,980,000	9,980,000	33%
York Region - viva Concourse	3,712,658	10,670,202	13,957,397	3,287,195	24%
York Region - Downsview &					
Others	(6,751)	8,381,789	10,364,803	1,983,013	19%
York Region - Subway					
Construction	14,103,470	355,671,631	603,832,030	248,160,399	41%
Province - Subway Construction	-	392,031,640	392,031,640	0	0%
Government of Canada -					
Subway Construction	(0)	279,078,800	279,078,800	-	
Total	\$17,809,377	\$1,065,834,063	\$1,329,244,670	263,410,607	20%





5.6 YONGE SUBWAY EXTENSION PROGRAM

Expenditures to date are:

	Expenditures	Expenditures		Budget	%
Project	Year-to-Date	Inception-to-Date	Total Budget	Remaining	Remaining
Conceptual Design	-	4,093,890	4,308,188	214,298	5%
Planning & PE	71,443	71,443	91,300,000	91,228,557	100%
Construction	-	-	-	-	-
Total	\$71,443	\$4,165,332	\$95,608,188	\$91,442,855	96%

5.7 OPERATING EXPENDITURES SUMMARY

For the first quarter in 2017, Gross Operating Expenditures and Net Operating Expenditure are \$4.5 million and (\$4.2) million respectively.

- Net Operating Expenditures of (\$4.2) million driven by timing of recognition of financing cost (Revenues):
 - \$3.6 million of Operating Recoveries for YRRTC and York Region staff and administrative costs from the Metrolinx Capital Program and Regional Capital Program
 - \$5.1 million of Revenues from Development Charges and Federal Gas Tax offsetting the Debt Principal and Interest Payments which are primarily for the TYSSE

Operating Expenditures (\$ Millions)	Total Operating Expenditures \$	Regional Operating Expenditures \$	Metrolinx Operating Expenditures \$
YRRTC Staff & Administration	2.8	0.6	2.1
York Region Staff & Administration	1.3	0.1	1.2
Net Financing Costs	0.4	0.4	0.0
Gross Operating	4.5	1.1	3.4
Recoveries from Capital Projects	(3.6)	(0.3)	(3.4)
Revenues from Development Charges & Federal Gas Tax	(5.1)	(5.1)	0.0
Net Operating - Tax Levy	(4.2)	(4.2)	0.0

YRRTC Operating Expenditures, Q1-2017



6.0 COMMUNICATIONS

6.1 GOVERNMENT RELATIONS

- Work to secure funding sources for priority vivaNext projects per YRRTC's 10-Year Business Plan is underway.
 Current identified priorities, with an estimated value of \$5.8 billion, are:
 - Capital Funding and Preliminary Engineering dollars for the Yonge Subway Extension
 - Future rapidway segments on Highway 7 from Highway 50 to Helen Street and Unionville Station to 9th Line
 - Future rapidway segment on Yonge Street from 19th Avenue to Mulock Drive

6.2 COMMUNITY ENGAGEMENT

- Community Liaison staff continue to work with community stakeholders (i.e. businesses, property owner's, residents, Chambers of Commerce) informed along the corridors
- Business support program continues to be deployed in the Town of Newmarket, Town of Richmond Hill and City of Vaughan. A comprehensive Spring campaign is now under development to be deployed in June
- An extensive outreach program to assist businesses with the social media profiles using "Google maps" was launched in 2017 and continues throughout the year as required



- In the first quarter of the year, the public outreach team and community liaisons participated in a number of community events including:
 - Newmarket Homeshow
 - Newmarket "touch a truck" event at the Regional Works Yard
 - Newmarket Smart Commute Bike to Work day
 - Newmarket Chamber of Commerce Education for Businesses
 - Newmarket Condominium Outreach
 - Vaughan Community Clean-up
 - Vaughan Concerts in the Park
 - Vaughan Condominium Outreach
 - Richmond Hill Community Clean-Up



- Banners were installed along the Viva corridors to emphasize the benefits of transit and these are changed out seasonally
- VivaNext continues to engage audiences in conversation to increase the total reach and connections through social media channels, results are reflective of the engagement and project activities during each quarter
- In the first quarter of 2017, YRRTC made approximately 130,703 in accumulative connections
- Throughout the construction season, vivaNext continues to use every opportunity to educate and engage their audiences to ensure our stakeholders receive relevant and timely communications about the work being undertaken along the Regional corridors. As crews wrap up the work in the fall in preparation for winter, notification of work and our outreach program continues to be an effective tool to keep people informed
- Engagement on social media (Twitter, YouTube, Facebook and blog) continues to be an effective communication tool, with a number of followers sharing views and comments

Measure / Statistics	Q1-2017	Q2-2017	Q3-2017	Q4-2017
Visitors to vivanext.com	21,124			
Page views to vivanext.com	15,439			
Followers on Twitter	2,725			
Friends on Facebook	2,079			





Subscription for updates on the vivaNext website (www.vivanext.com) were as follows:

Subscribers	Q1-2017
Highway 7 - Markham	1,336
Highway 7 - Vaughan	1,723
Davis Drive - Newmarket	1,573
Yonge Street – Richmond Hill & Newmarket	4,113
Spadina Subway Extension	1,210
Yonge Subway Extension	1,964
E-Newsletter	5,971



Community Liaisons

Vaughan - Highway 7 West



Michelle Goland Tel: 905.886.6767 Ext. 71051 Cell: 416.797.5653 Email: michelle.goland@york.ca

Vaughan - Bathurst & Centre



Laura Black Tel: 905.886.6767 Ext. 71181 Cell: 905.716.7663 Email: laura.black@york.ca

Yonge Street - Newmarket



Sophia Bittar Tel: 905.886.6767 Ext. 71116 Cell: 905.806.0713 Email: sophia.bittar@york.ca

Yonge Street - Richmond Hill



Leslie Pawlowski Tel: 905.886.6767 Ext.71357 Cell: 905.505.1430 Email: leslie.pawlowski@york.ca



Sindiswa Moyo Tel: 905.886.6767 Ext.71062 Cell: 289.338.6733 Email: sindiswa.moyo@york.ca



APPENDIX 1: AWARDED CONTRACTS

Table 1 – Awarded Contracts

The following table provides a full breakdown by *Category - YRRTC Procurement* awarded for the period of this report – Q1-2017.

Category	Tender Type	Description	RFX No.	Vendor	Awarded Value
BRT Property (1)	IT – Invitation to Tender	Professional Surveyor Services for Y-ALL Yonge Street, Town of Richmond Hill, Town of Newmarket	IT-17-006-RT	J.D. Barnes Limited	\$ 49,425.00
BRT Construction (1)	RFQ – Direct Purchase	H2 West Telus Utility Relocations	RFQ-17-064-RT	Telus Communications Inc.	\$100,000.00
Facilities &		Scaffolding Services at VMC Bus Terminal	RFQ-17-012-RT	Tower Scaffold Services Inc.	\$45,500.00
Terminals (2)	RFQ – Direct Purchase	Permanent Power connection for VMC SmartREIT Bus Terminal	RFQ-17-022-RT	Alectra Utilities Corporation	\$190,953.79
Total (4)					\$385,878.79



APPENDIX 2: CONTRACT VALUE INCREASES, EXTENSIONS & CLOSURES

Table 1 – Contract Value Increases, Existing

The following table provides a full breakdown by *Category - YRRTC Existing Contract Increases Amended* for the period of this report – Q1-2017.

Category	RFX No.	Vendor	Increase Value
BRT Property (1)	Property RFQ-16-048-RT Black & McDonald Limited		\$6,536.30
	RFQ-15-042-RT	Bell Canada	\$971,945.00
	RFQ-15-040-RT	Bell Canada	\$1,934,850.00
	RFQ-15-041-RT	Bell Canada	\$1,934,850.00
	RFQ-15-037-RT	Rogers Communications Inc.	\$2,075,381.00
BRT Construction	RFQ-15-038-RT	Rogers Communications Inc.	\$1,547,268.00
(10)	RFQ-15-039-RT	Rogers Communications Inc.	\$326,141.11
	RFQ-15-044-RT	Hydro One	\$270,514.58
	RFQ-15-035-RT	Alectra Utilities Corporation	\$9,500,000.00
	RFQ-15-036-RT	Alectra Utilities Corporation	\$2,950,000.00
	RFQ-15-043-RT	Newmarket-Tay Power Distribution Ltd	\$3,444,317.00
Total (11)			\$24,961,802.99

Table 2 – Contracts Extensions, Existing

Category	RFX No.	Vendor
Subway	-	•
(1)	RFQ-13-061-RT	Toronto Transit Commission
	RFP-12-016-RT	S2S Environmental Inc
BRT Property	RFQ-16-014-RT	Pattison Sign Group
(4)	RFQ-16-048-RT	Black & McDonald Limited
	RFQ-16-049-RT	Spectra Advertising
Preliminary Engineering (1)	RFQ-14-052-RT	Cole Engineering Group Ltd.
BRT Construction (6)	CC-10-057-RT	Kiewit-Ellis Don A Partnership
	RFQ-13-019-RT	Rogers Communications Inc.
	RFQ-13-100-RT	Bell Canada
	RFQ-13-004-RT	Bell Canada
	RFQ-13-043-RT	Rogers Communications Inc
	IT-16-001-RT	Tristar Electric Inc.
Communications (1)	RFQ-14-029-RT	Innovus corporation
Total (13)		



Table 3 – Contracts Closures

Category	RFX No.	Vendors
	PT-10-022-RT	Tulloch Geomatics Inc.
	PT-12-025-RT	Stilescape Inc
	RFP-11-152-RT	Cole Engineering Group Ltd.
	IT-14-011-RT	Cushman & Wakefield Ltd.
	IT-14-10-RT	Cushman & Wakefield Ltd.
BRT Property (11)	RFQ-15-059-RT	S2S Environmental Inc
(11)	RFQ-15-047-RT	Lloyd & Purcell Ltd
	RFQ-16-015-RT	Spectra Advertising
	RFQ-16-014-RT	Pattison Sign Group
	RFQ-16-003-RT	Appraisal Group Inc.
	RFQ-13-010-RT	Kevin Manuel Architect Limited
	RFQ-11-065-RT	Rogers Cable Communications Inc.
	RFQ-11-038-RT	AECOM Canada Ltd
BRT Construction	RFQ-12-071-RT	Newmarket-Tay Power Distribution Ltd
(5)	RFQ-13-025-RT	Bell Canada
	RFQ-15-027-RT	Bell Canada
Total (16)		



APPENDIX 3: PROCUREMENT ACTIVITIES IN PROGRESS, NEW CONTRACT AWARDS

Table 1 – Procurement Activities in Progress, New Contract Awards

The following table provides a breakdown of Procurement Activities in Progress for the period of this report -

Q1-2017, whereby a solicitation has been advertised, but no award has yet been issued.

Category	ory RFX No. Description		Estimated Project Start Period
	RFQ-16-061-RT	Process Monitor for OE Procurement	Q2-2017
Corporate (3) –	RFP-17-001-RT	Engineering and Advisory Services – Program Management	Q3-2017
	RFP-17-002-RT	Engineering and Advisory Services - Technical Advisory & Construction Oversight	Q3-2017
BRT Property (1)	RFQ-17-014-RT	Y2.1 Environmental Services (Grand Genesis)	Q2-2017
BRT Construction (3)	RFQ-17-015-RT	H2-WE Enbridge Utility Relocations	Q2-2017
	RFQ-17-016-RT	H2-WE Bell Utility Relocations (Design and Construction)	Q2-2017
-	RFQ-17-030-RT	vivaNext Health and Safety Audit	Q2-2017
Subway (1)	RFP-17-007-RT	Contractor for ITS Systems at Pioneer Village Station, Hwy 407 Station and Vaughan Metropolitan Centre Bus Terminal (RFPQ-16- 050-RT)	Q2-2017
Facilities &	RFPQ-17-004-RT	Cornell Terminal Construction Pre-Qualification	Q2-2017
Terminals (2)	RFQ-17-031-RT	Consultation for the Park and Ride Facilities	Q2-2017
Total (10)			

4: UPCOMING & PLANNED PROCUREMEN ACTIVITIES, NEW CONTRACT AWARDS

Table 1 – Upcoming Procurement, New Contract Awards

The following table provides a full breakdown by *Upcoming & Planned Procurement Activities* for the period of this report – Q1-2017.

Category	Estimated Value	RFX No.	Description	Estimated Project Start Period
		IT-17-032-RT	Professional Surveyor Services H2WE - Hwy7, Centre St., Bathurst	Q2-2017
BRT Property (5)	\$50,001 to \$100,000	IT-17-033-RT	YALL TLI Extensions	Q2-2017
		RFQ-17-034-RT	H2VMC:2006 Highway 7 Pylon Reinstatement	Q2-2017



	-	RFQ-17-035-RT	H2VMC: 2006 Highway 7 Light Standard Reinstatement	Q2-2017
	\$100,001 to \$500,000	PT-17-036-RT	Y2.1 and Y2.2 Appraisal Services for 2019 property requirements	Q2-2017
BRT Construction (7)	\$50,001 to \$100,000	RFP-17-011-RT	Design/Inspection of Low Impact Development Stormwater Management Facility (Y3.2) at 17250 Yonge St.	Q2-2017
		RFQ-17-024-RT	H2 East Bell Utility Relocations (Design and Construction)	Q2-2017
	\$1,000,001 to \$5,000,000	RFQ-17-025-RT	H2 East Rogers Utility Relocations (Design and Construction)	Q2-2017
		RFQ-17-026-RT	H2 West Rogers Utilities Relocation (Design and Construction)	Q2-2017
		RFQ-17-028-RT	H2 West Powerstream (Construction)	Q2-2017
		RFQ-17-029-RT	H2 West Powerstream (Forced Underground)	Q2-2017
	>\$5,000,001	RFQ-17-027-RT	H2 East Powerstream (Construction)	Q2-2017
Subways (3)	\$25,001 to \$50,000	RFQ-17-021-RT	YSE Project Governance and Management Deliberations (KPMG)	Q2-2017
	\$50,001 to \$100,000	RFQ-17-010-RT	Development of Statement of Work for Yonge North Subway Extension	Q2-2017
	>\$5,000,001	RFP-17-008-RT	Preliminary Engineering for Yonge Subway Extension	Q2-2017
Corporate (1)	\$100,001 to \$250,000	RFP-17-009-RT	YRRTC External Coaching Services	Q3-2017
Facilities & Terminals (3)	\$25,001 to \$50,000	RFQ-17-013-RT	Light Pole Reinstatement at Operations, Maintenance & Storage Facility	Q2-2017
	\$100,001 to \$500,000	RFP-17-018-RT	Warden Park & Ride Engineering Services	Q3-2017
	>\$5,000,001	IT-17-005-RT	Construction for Cornell Terminal	Q2-2017
Total (19)				