
LSRCA 2017 Budget Presentation



December 1, 2016

Mike Walters, Chief Administrative Officer











Today's Presentation

- **Our Shared Geography**
- Aligning Our Vision
- Accomplishments
- The Path Ahead
- **Leveraging Your Funds**
- 2017 Budget



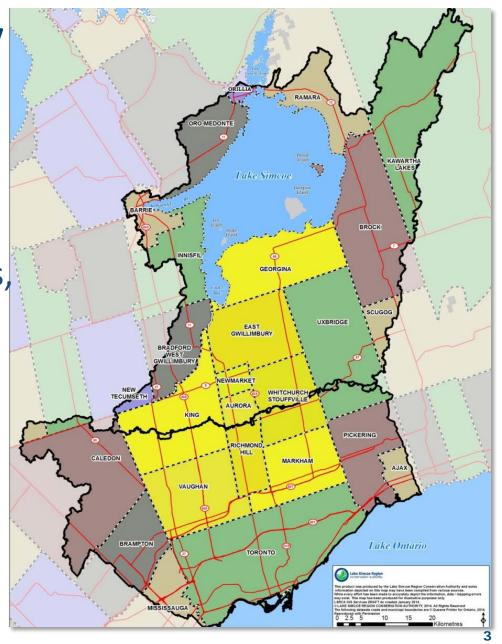
Lake Simcoe Region Conservation Authority

Our Shared Geography

York Region Facts:

(within the Lake Simcoe Watershed)

- Shoreline 72.4km (24%),
- Approx. 1,470km of streams,
- More than 400km² of forest and wetlands,
- A total of 367_{km²} in agricultural production,
- Estimated 100km² of built-up urban area.



Aligning Our Vision



Safer, Healthier, Livable Watershed



Improved Knowledge and Increased Certainty



Connected and Engaged Watershed Community



A Stronger and more Valued Organization

We Share a Vision for:

A thriving environment that inspires and sustains us for generations to come

York Region's Core Strategic Priority Areas





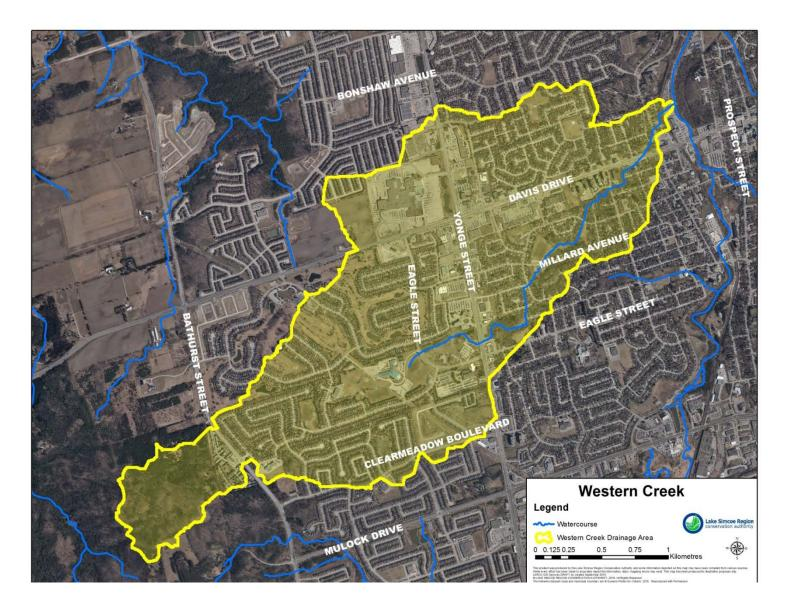






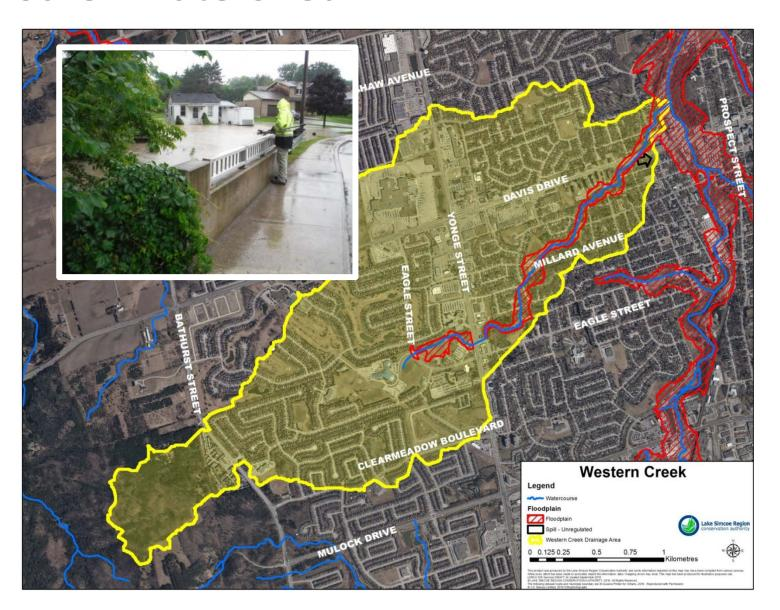


Safer Watershed





Safer Watershed





Safer Watershed

- Monitoring Station,
- Maintenance of existing facilities,
- Policy to ensure impacts of new development are mitigated,
- Identified and initiated retrofit opportunities.














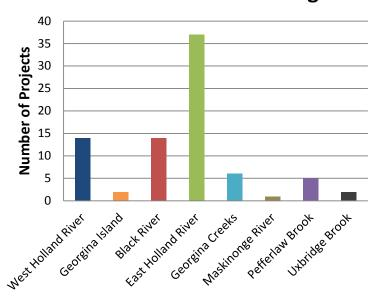
Healthier Watershed

- A total of 81 restoration projects were completed costing slightly more than \$2.8 million in the Region;
- Represents a return of approximately \$5 for every \$1 spent (\$424,000)

Type of Projects Completed



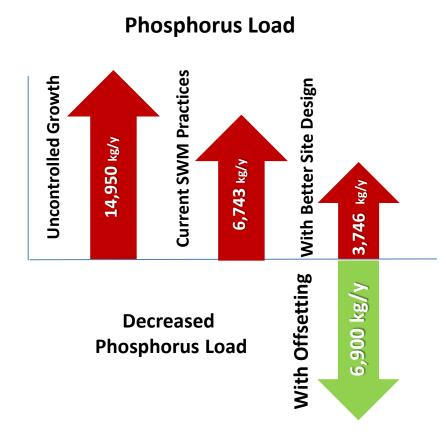
Projects Completed By Subwatershed In York Region





Safer, Healthier, Livable Watershed

- New Stormwater Guidelines
- Better Site Design involves more than just Low Impact Development Practices
- Proposed Lake Simcoe
 Phosphorus Offset Program
- Developing a new Urban
 Stormwater Restoration
 Program (Province, BILD, & our member Municipalities)





Safer, Healthier, Livable Watershed

- Continue to maintain and build new trails to provide recreation opportunities – goal: to link Lake-to-Lake
- LSRCA owns, manages or holds easement over approximately 2,425 ha (5,992 ac) of green space across the watershed,
- 966 ha (2,388 ac) is within York Region.




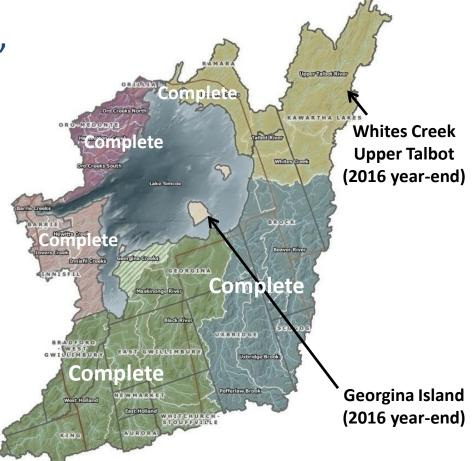


Improved Knowledge and Understanding

By year-end, we'll have completed all Subwatershed Plans

Together with our partners, we're completing 80% + of our deliverables annually







Improved Knowledge and Understanding

Launching our Data Portal – information available 24/7



Data Portal



HOME RIVER LEVELS CLIMATE LAKE CONDITIONS WATER QUALITY BIOLOGICALS Select your parameter. Available stations will populate in the table to the right. Select a station within the table to reveal popular graph below. On the Multi-Graph bar below, you can select Favorites, Recently Clicked and Nearby Stations from there. Clicking on that station's graph will bring you to the zoom and download pop-up window. Data formats includes CSV, WaterML2.0, ~ Plain Text, HTML and JSON. Discharge (Q) Station Name Station Timestamp Value Minder Gravenhurst) Christian Queen Elizab Discharge (Q) + Island Number Black River - Washago 02EC002 09/20/16 1:00 pm 3.862 cumec Hawkestone Creek - Hawkestone 02EC020 09/12/16 10:30 am 0.127 cumec Bunkers Creek - Innisfil 1.50112 0.023 cumec Hotchkiss Creek - Innisfil LS0203 09/20/16 1:30 pm 0.018000000000000002 tawasaga cumec Orillia Bay Schomberg River - Schomberg 02EC010 09/20/16 1:35 pm 0.03 cumec Bobcay geon Lovers Creek - Hurst LS0111 09/20/16 1:35 pm 0.266 cumec lingwood Black River - Baldwin 02EC008 09/20/16 1:45 pm 0.518 cumec Beaverton Beaver River - Beaverton 02EC011 09/20/16 12:45 pm 0.185 cumec Lake Simcoe Barrie Uxbridge Brook - Uxbridge 0.128 cumec Lindsay 02FC021 09/20/16 1:30 pm Angus Whites Creek - Reg 23 Alcona Omemee Maskinonge River - Glenwoods 09/20/16 1:30 pm =0 006941695463404296 1.50105 cumec E Holland River - Vandorf LS0106 Alliston

N Schomberg - 5th & 5th

LS0703

09/20/16 1:35 pm

0.029 cumec



Engaged Community

- New summer camp program with York Region District School Board Summer Institute
- Launched full day Kindergarten programming
- **Grew** our Aquatic Plants Program
- **Hosted** 13 tree planting events
- **Attended** 5 fairs/festivals
- **Greened** 2 school yards through RainScaping Program





- Finalizing the transfer of Review for Stormwater Environmental Compliance Approval from the MOECC in 2016,
- Developing the LSRCA Asset Management Plan,
- New responsive design website was launched: with enhanced features.





Our Path Ahead Is Clear

We continue to implement our strategic plan

We anticipate:

- Phosphorus Offsetting
- New Urban Restoration Program
- Natural Heritage & Greenspace Strategy

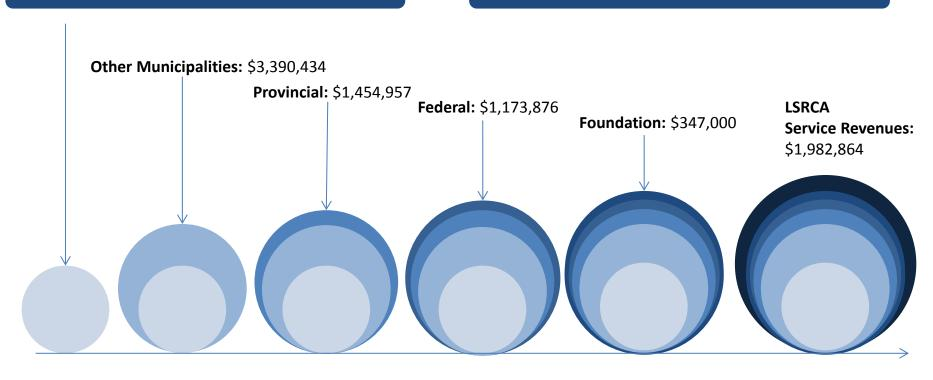


Leveraging Your Funds – 2016 Forecast

York Region Investment: \$6,342,914



Other Partners' Investment: \$8,349,131





Total Investment: \$14,692,045

2017 York Region Proposed Budget

(In \$000s)	Operating	Capital	Other*	Total
2016 Approved Base	\$2,630	\$2,307	\$264	\$5,201
2017 Change	\$121	\$54	\$-224	\$-49
2017 Base Envelope	\$2,751	\$2,361	\$40	\$5,152

*Other York Region funding consists of:

2016

- Forgivable Loan (\$224,000)
- York Natural Planting Partnership (\$40,000)

2017

York Natural Planting Partnership (\$40,000) to be based on actuals

2017 Special Capital Programs

Program (in \$000s)	York Region 2016	York Region 2017	Other Municipalities	Total Program Value
Natural Hazard Mapping	53	54	51	105
Natural Heritage Mapping	64	70	42	112
Flood Forecasting	113	115	64	179
Watershed Monitoring	398	409	241	650
Lake Simcoe Protection Plan	147	152	89	241
Watershed special studies (LEAP)	628	317	227	544
Urban Restoration	0	317	227	544
Conservation Area Mgmt. Plan	73	75	60	135
Program Information	90	93	130	223
Conservation Moraine Coalition	5	5	5	10
Basin Wide Initiatives	222	227	136	363
Subwatershed Implementation	288	294	194	488
Forestry Management	115	121	0	121
Streambank Erosion	44	44	0	44
Conservation Area Maintenance	67	68	109	177
TOTALS	\$2,307	\$2,361	\$1,575	\$3,936

Thank you

For More Information about the LSRCA visit

www.lsrca.on.ca