Capital Planning and Delivery Update

Transportation Services Presentation to **Committee of the Whole**

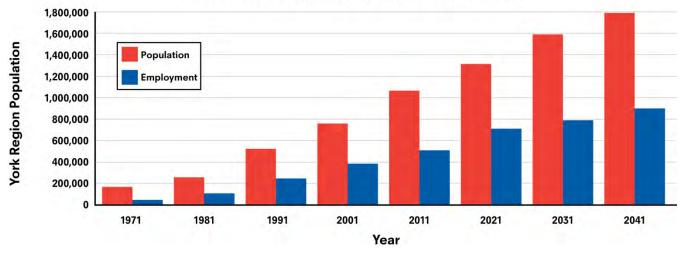
Salim Alibhai Thursday, October 1, 2015



Population and Employment Growth







York Region is growing rapidly

Traffic Congestion is top of mind for York Region residents

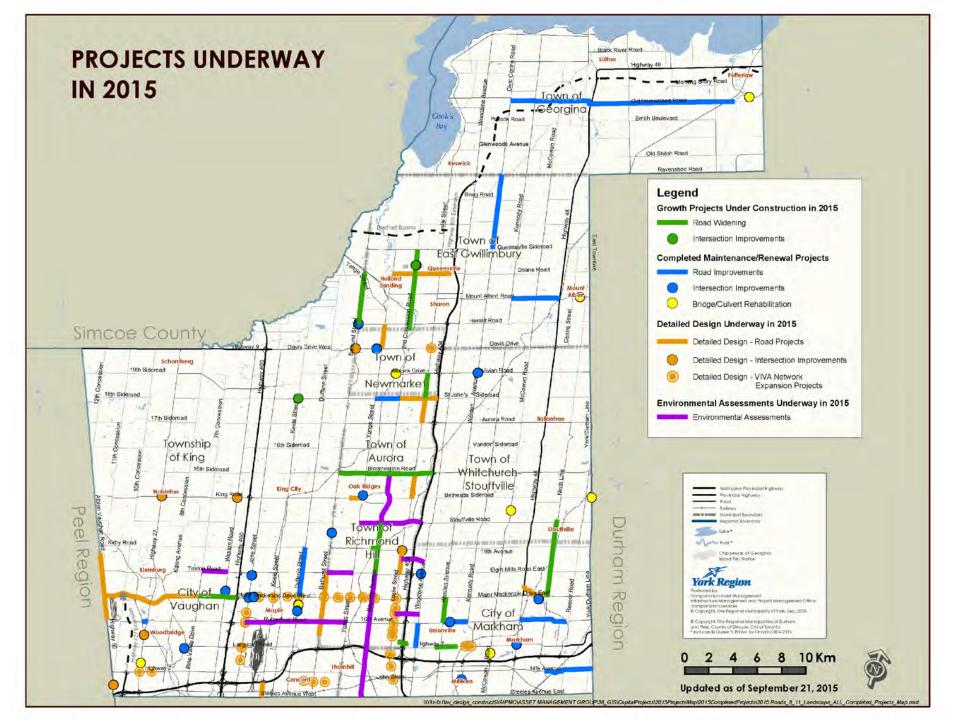


With continued growth comes increasing congestion

\$1.5 Billion 10-Year Roads Capital Budget



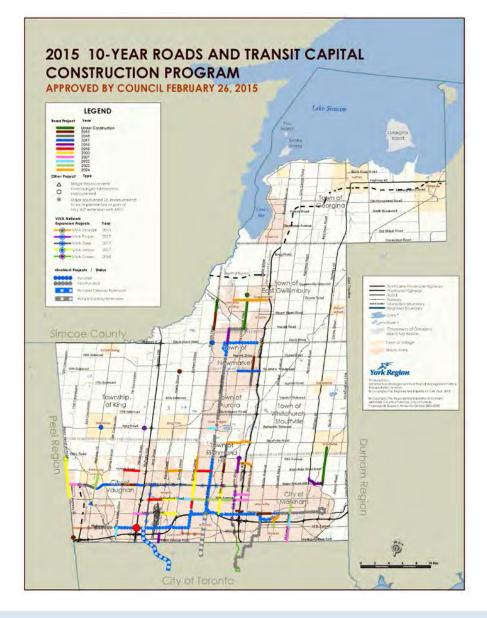
Funds Growth Program and the State of Good Repair Program



\$1.2 Billion Growth Program



Improve capacity of the Regional Road network



Numerous growth projects are planned for the next 10 years

Growth Project Phases and Timeline

Growth projects take 8 to 10 years from start to finish

	Planning	Environmenta Assessment	Detailed Design + PROPERTY ACQUISITION	Construction + UTILITY RELOCATION
	1 YEAR	2 YEARS	2 to 3 YEARS	3 to 4 YEARS
• 8 to 10 YEARS				

In 2015, staff are working on over 40 growth projects

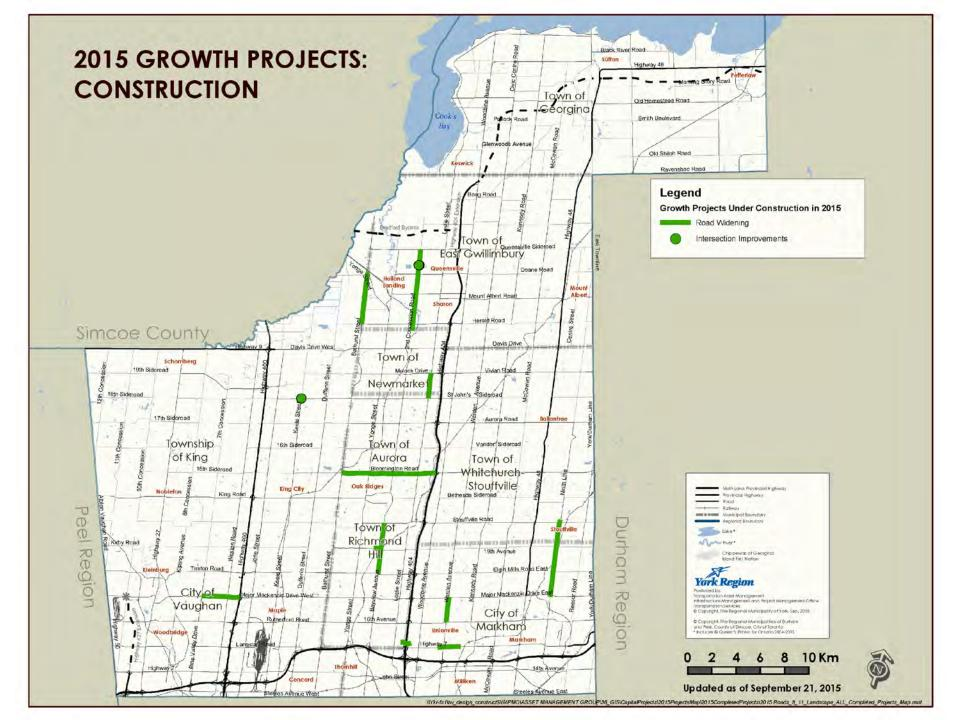
Growth Program - Construction



nvironmental ssessment etailed esign

Construction

and he a



Bloomington Road Bathurst Street to Highway 404







Ninth Line Major Mackenzie Drive to Rupert Avenue









Bathurst Street 1km North of Morning Sideroad to Highway 11

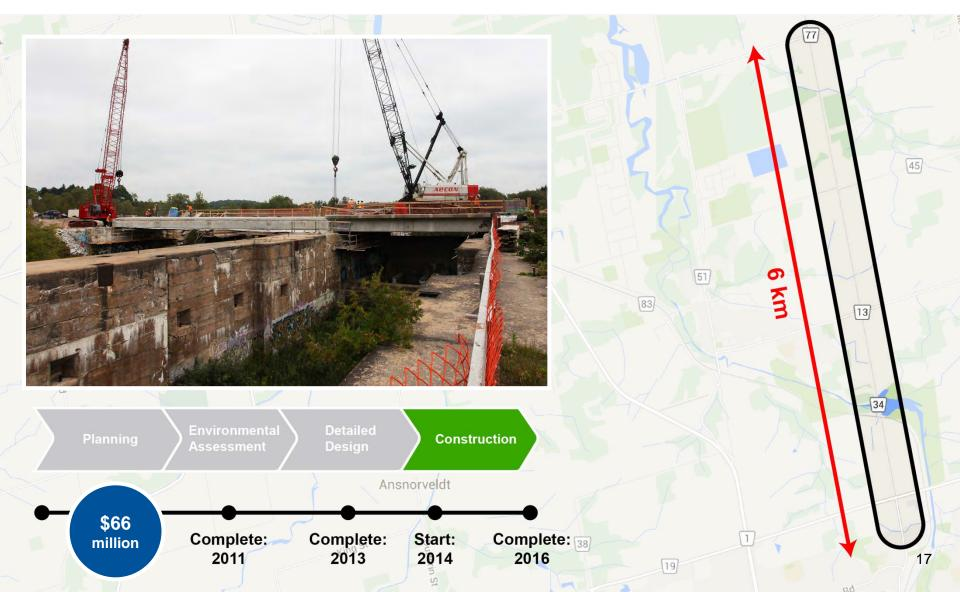






2nd Concession/Main Street North Bristol Road to Queensville Sideroad

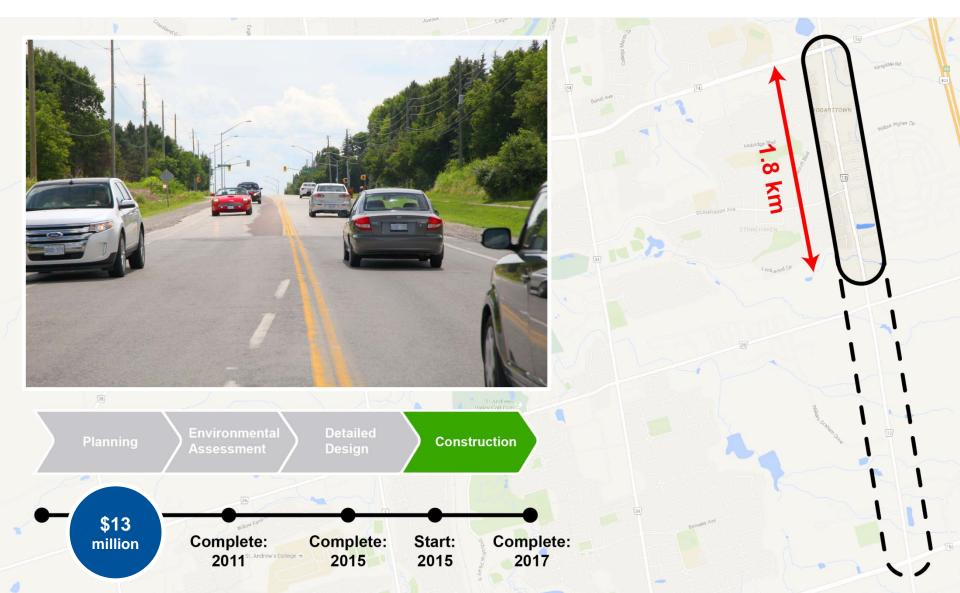






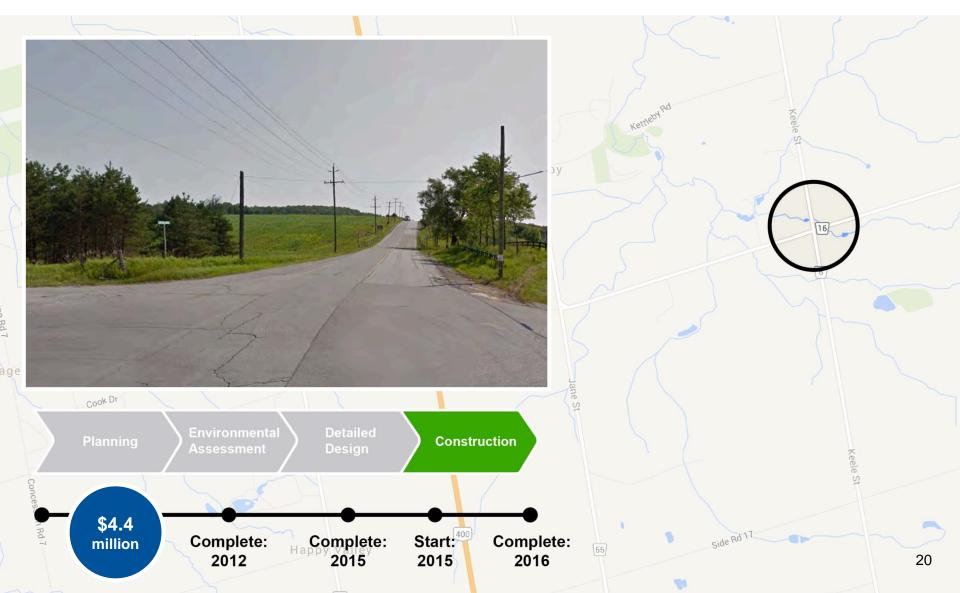
Leslie Street Broughton Lane to Mulock Drive





Roundabout Keele Street and Lloydtown-Aurora Road

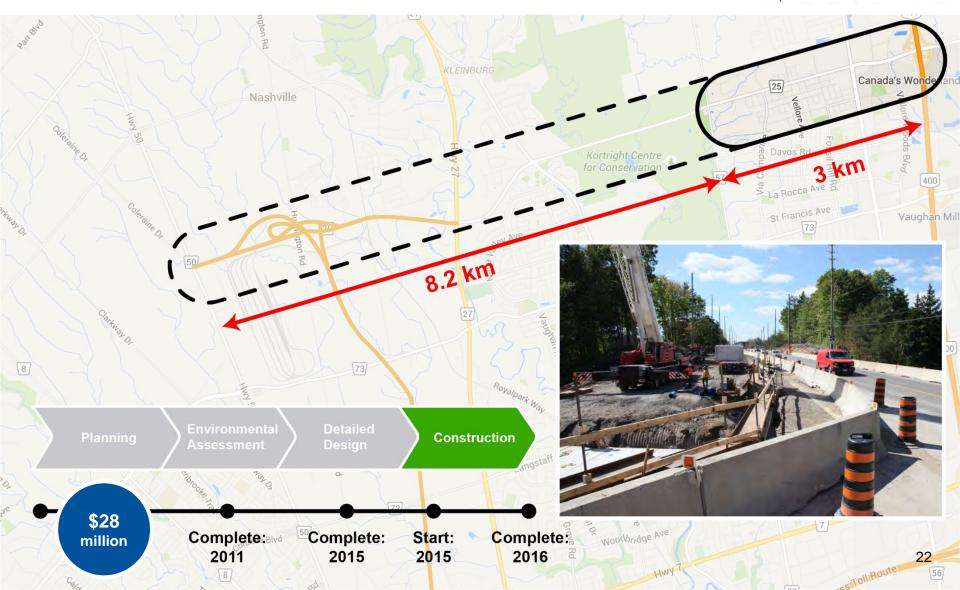






Major Mackenzie Drive Pine Valley Drive to Highway 400

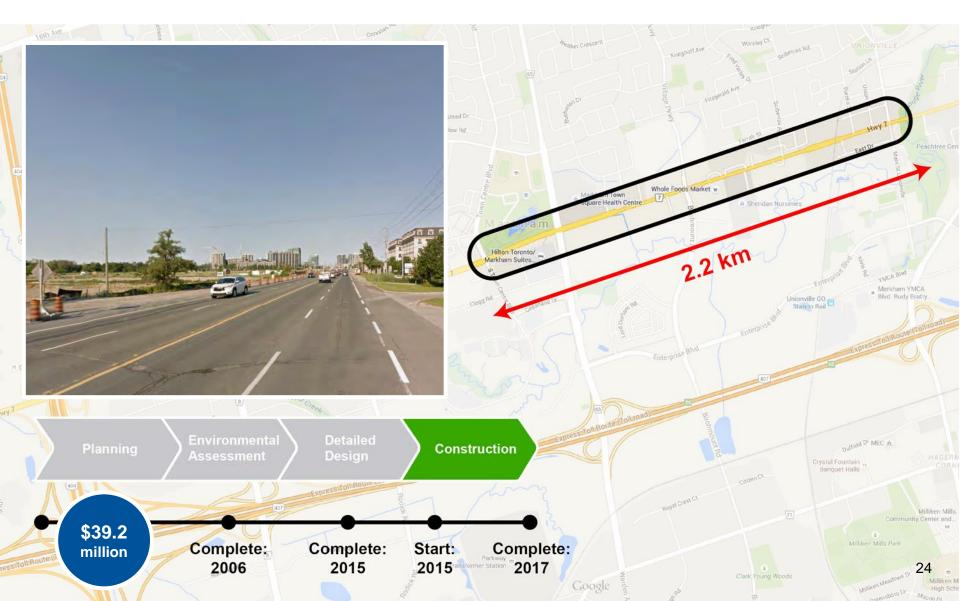






Highway 7 Town Centre Boulevard to Sciberras Road







Bathurst Street Green Lane to 1km north of Morning Sideroad

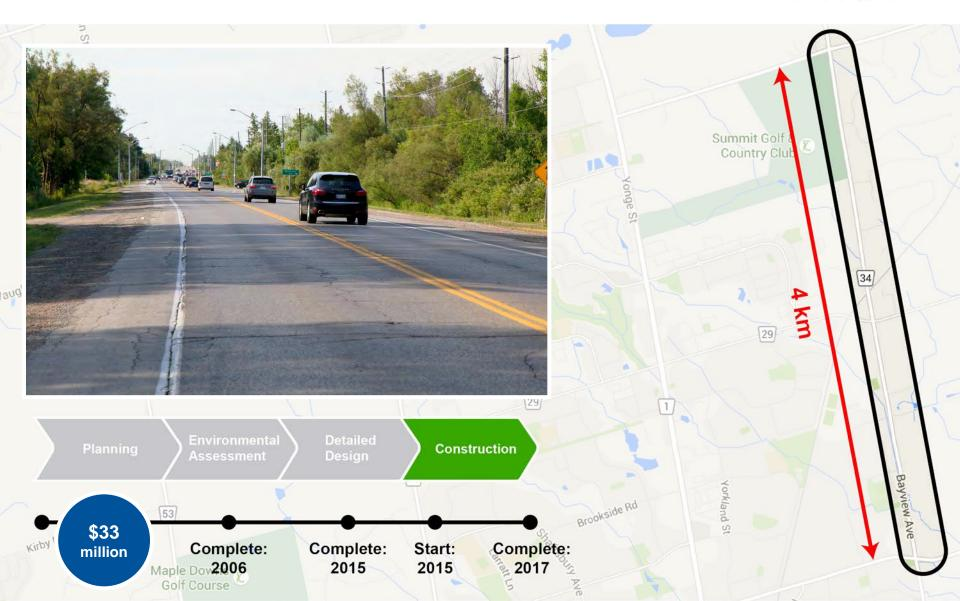






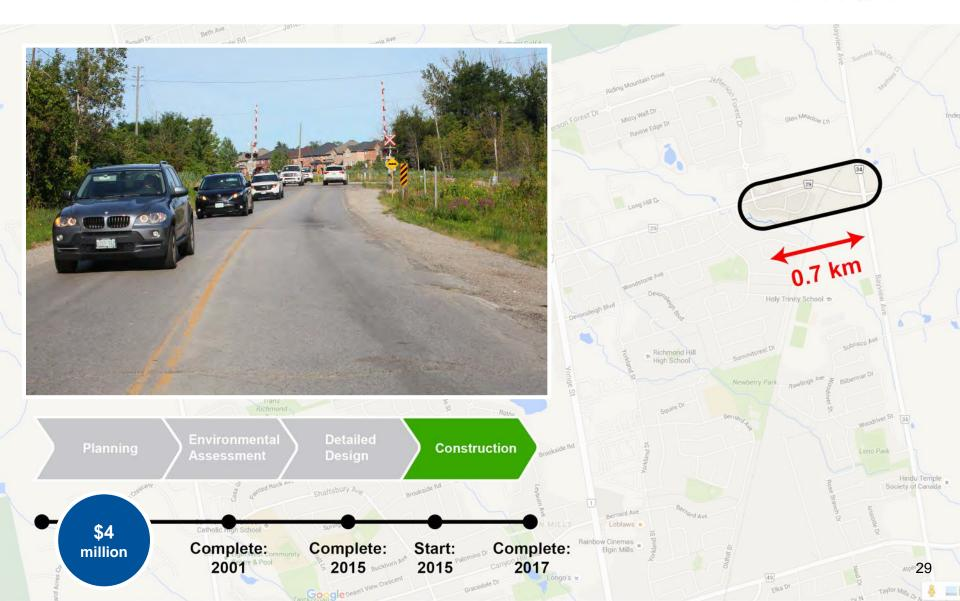
Bayview Avenue Elgin Mills Road to Stouffville Road





19th Avenue Linda Margaret Crescent to Bayview Avenue





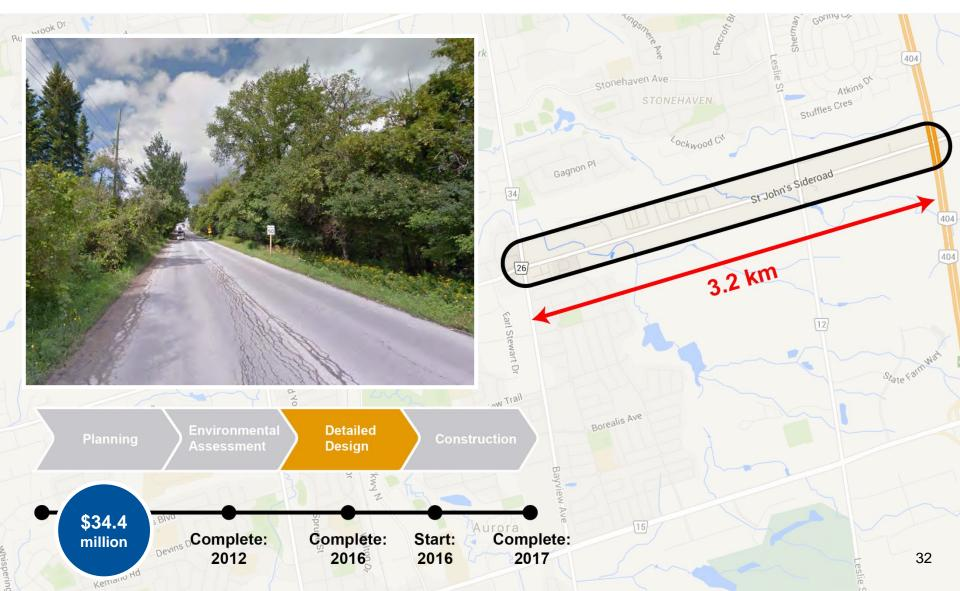
Growth Program - Detailed Design





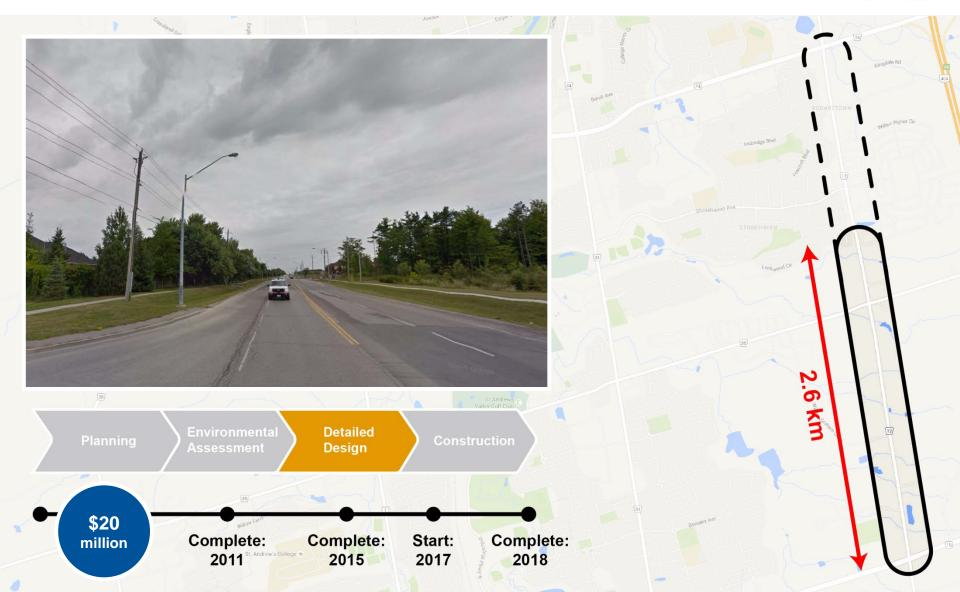
St. John's Sideroad Bayview Avenue to Highway 404





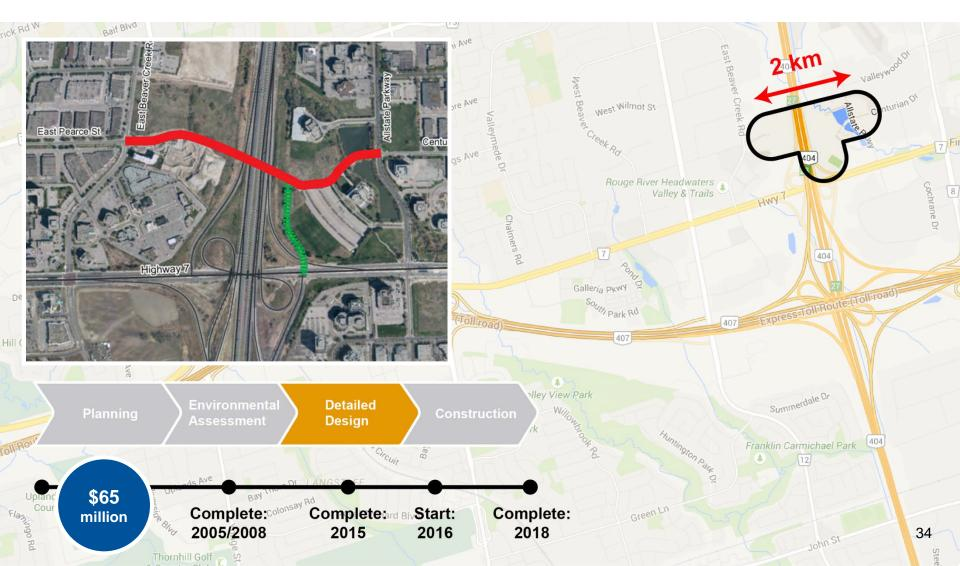
Leslie Street Wellington Street to Broughton Lane





Highway 404 Midblock Crossing North of Highway 7 and Northbound Off Ramp Extension







Highway 50 at Gore Road

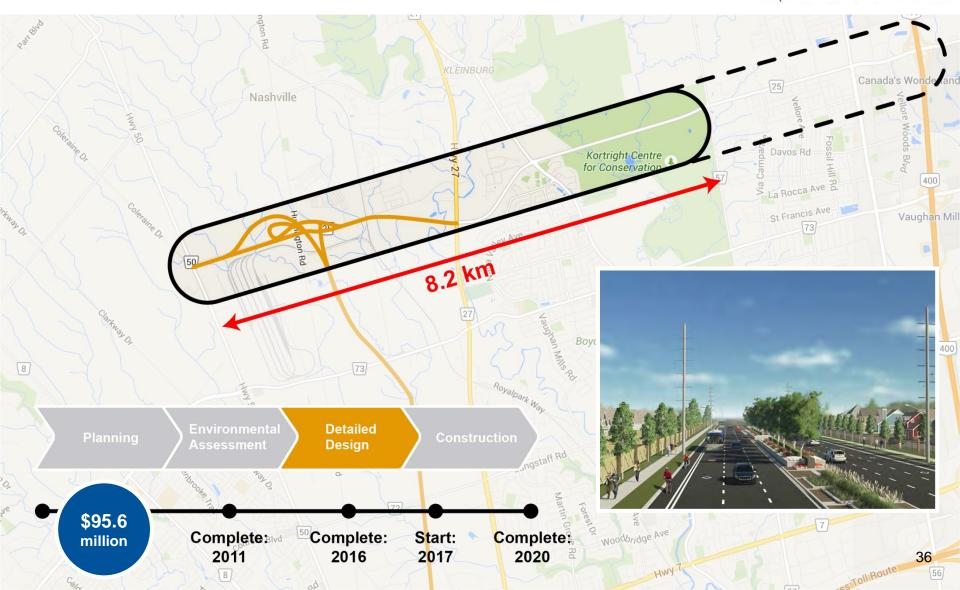


VAUGHAN



Major Mackenzie Drive Highway 50 to Pine Valley Drive





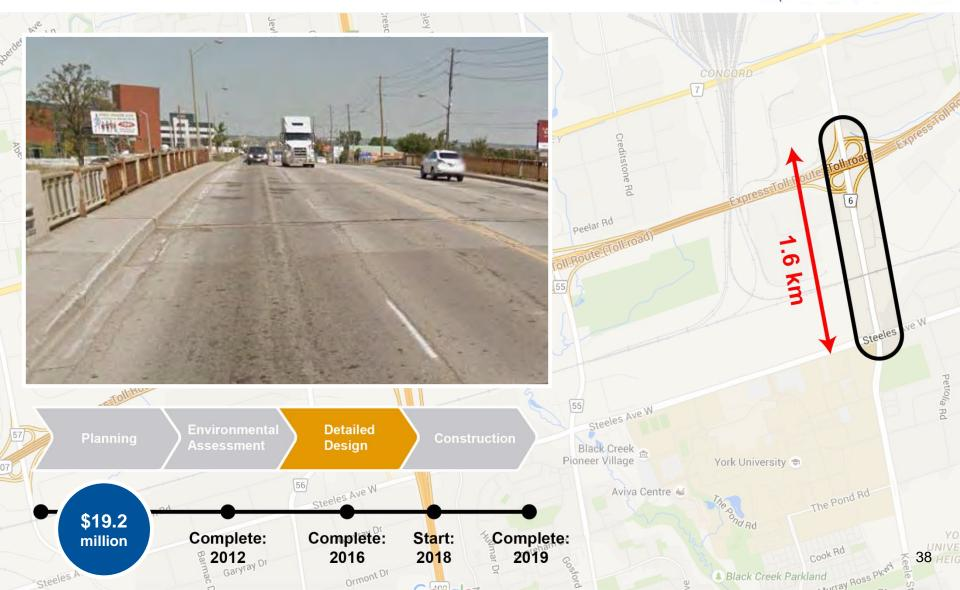
Highway 27 – CP Bridge Replacement south of Rutherford Road





Keele Street Steeles Avenue to Highway 407



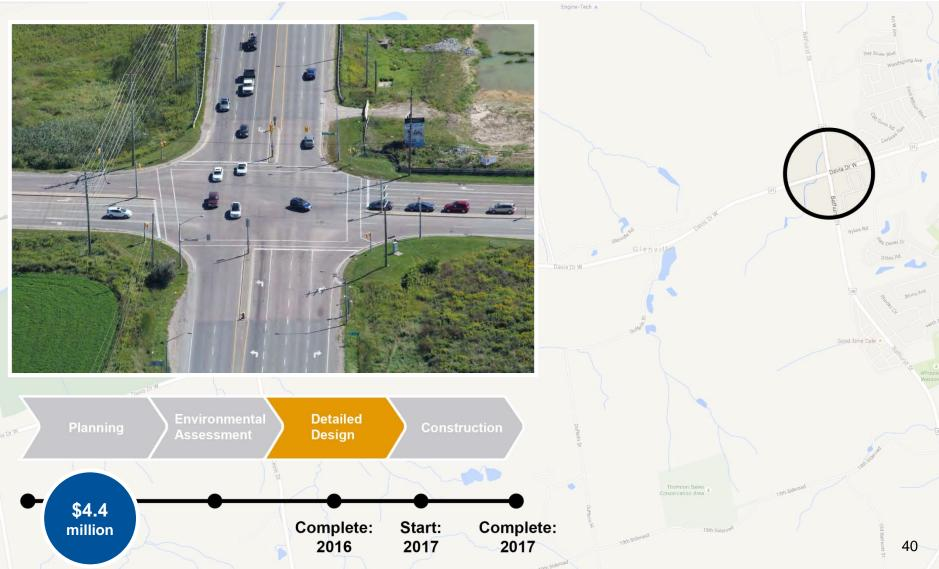


vivaNext Expansion Program Purple, Orange, Yellow, Silver and Green VIVANext



Intersection Improvements Bathurst Street and Davis Drive





Intersection Improvements King Road at Highway 27 King Road at Weston Road





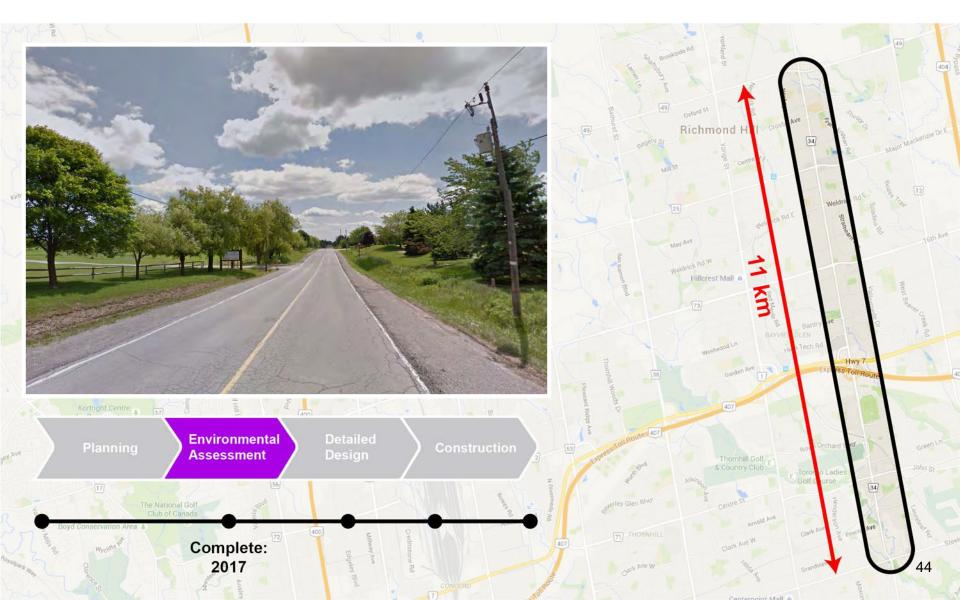
Environmental Assessment

Environmental Assessment



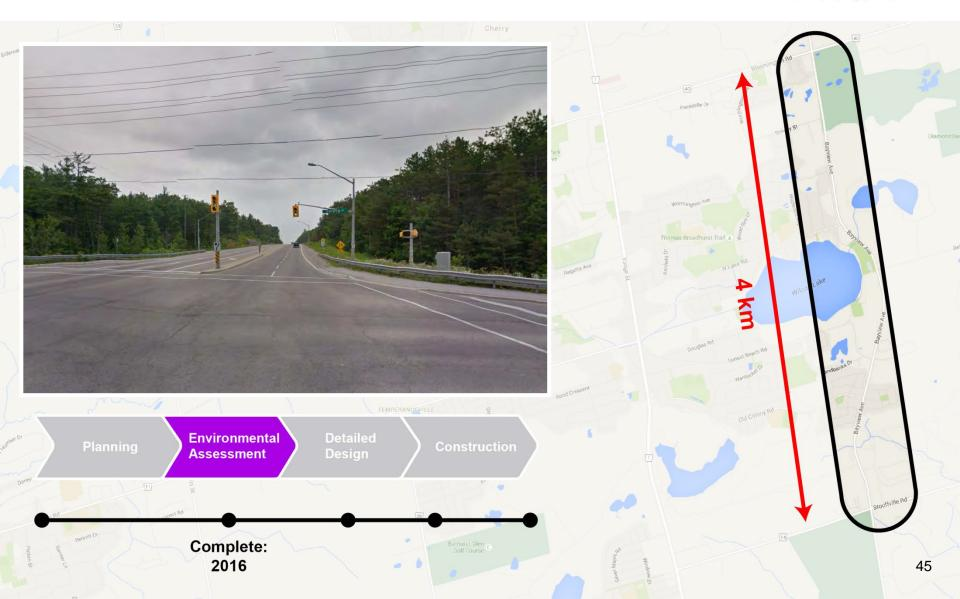
Bayview Avenue Steeles Avenue to Elgin Mills Road





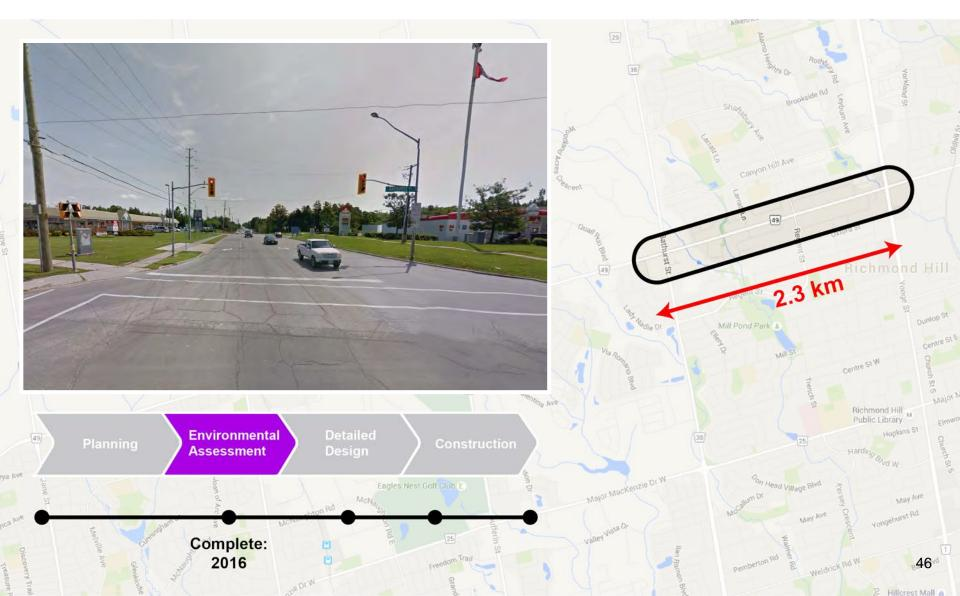
Bayview Avenue Stouffville Road to Bloomington Road





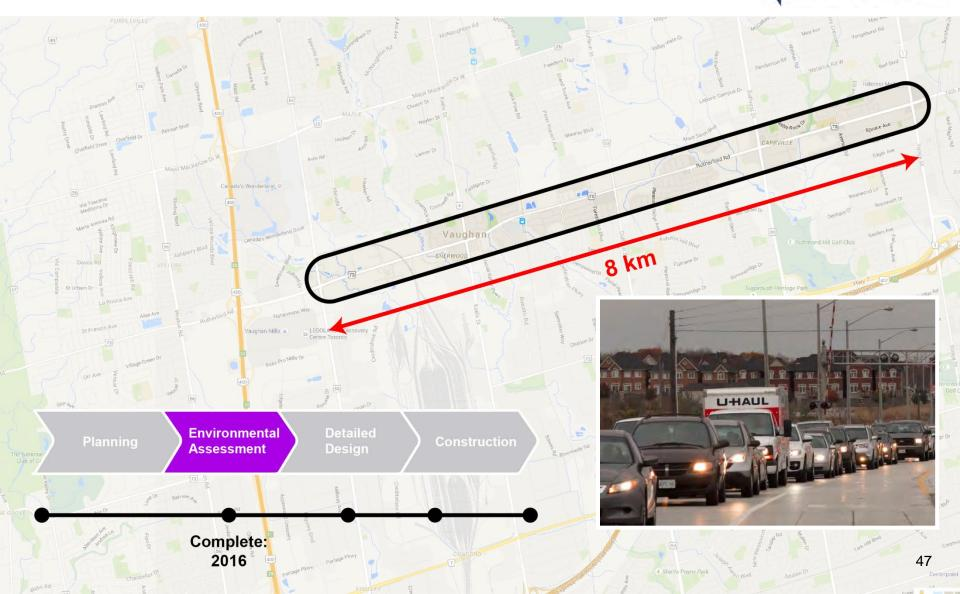
Elgin Mills Road Bathurst Street to Yonge Street





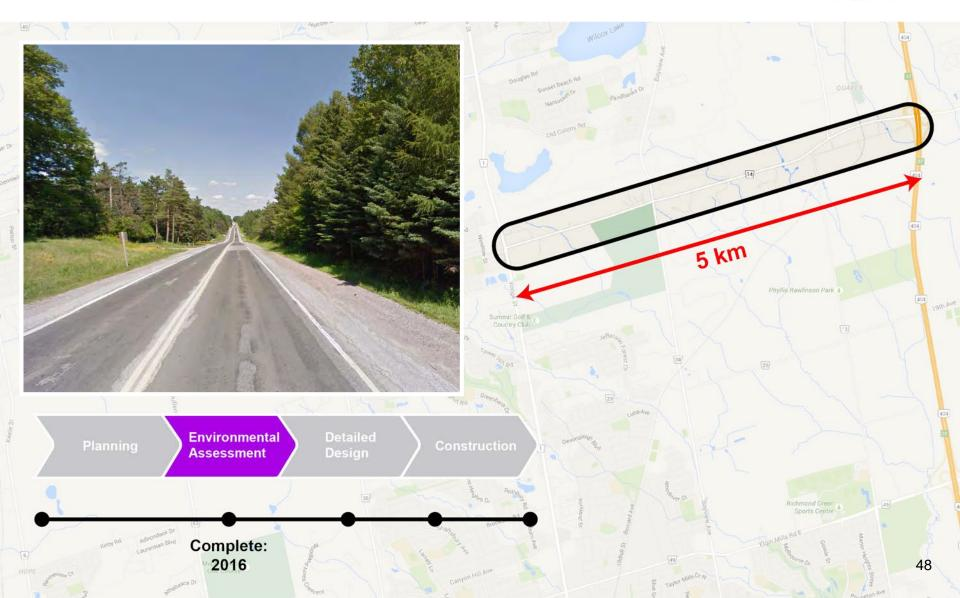
Rutherford Road / Carrville Road Jane Street to Yonge Street





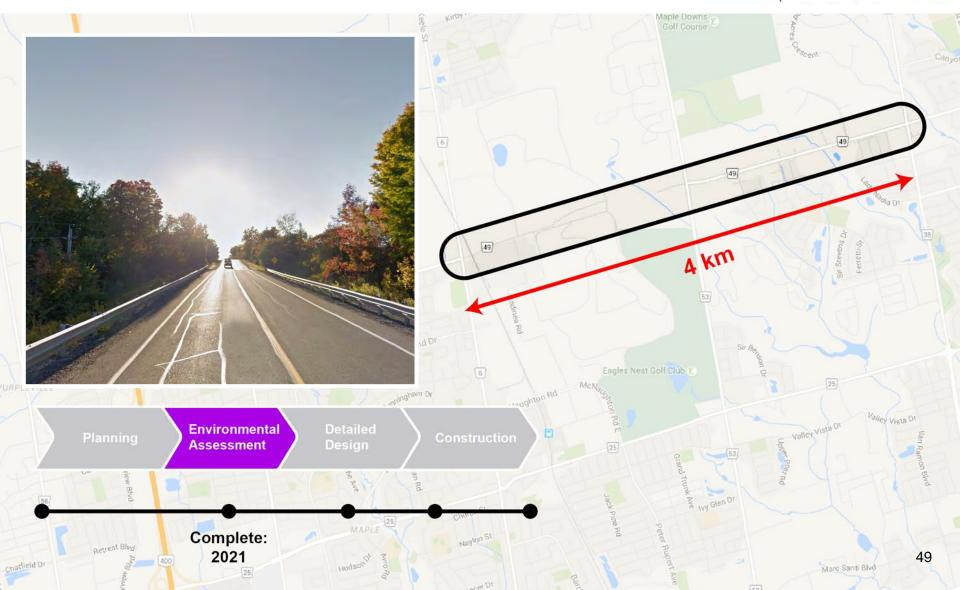
Stouffville Road Yonge Street to Highway 404

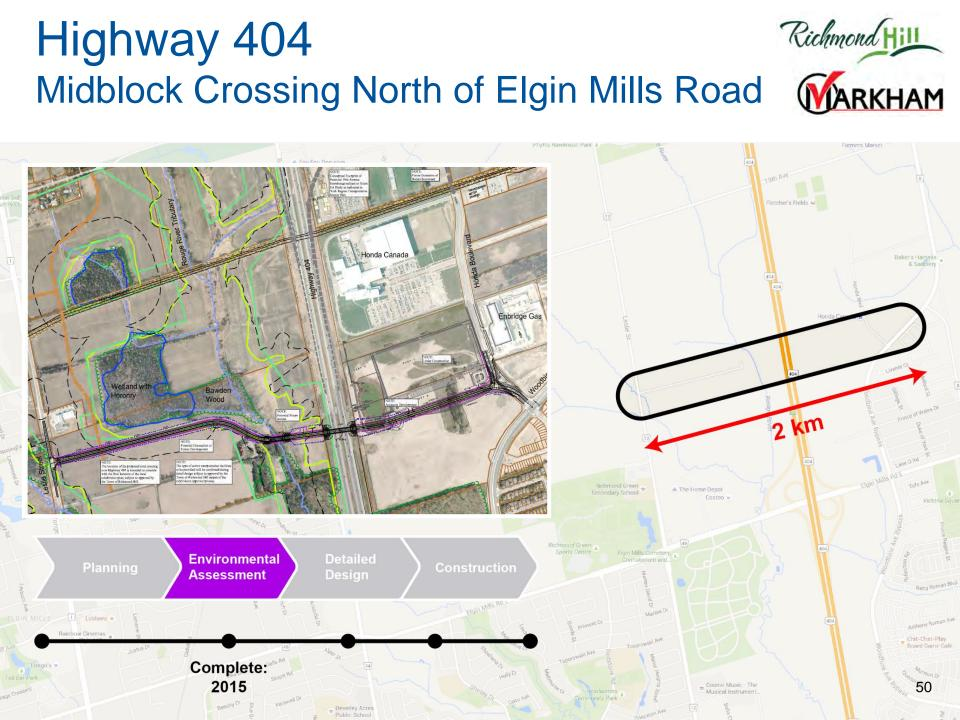




Teston Road Pine Valley Drive to Weston Road

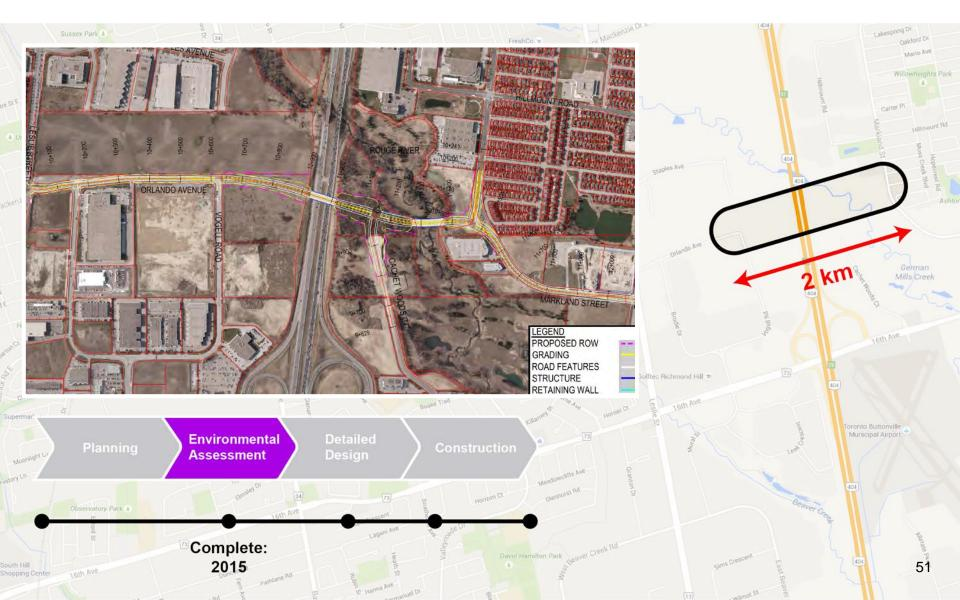






Highway 404 Midblock Crossing North of 16th Avenue





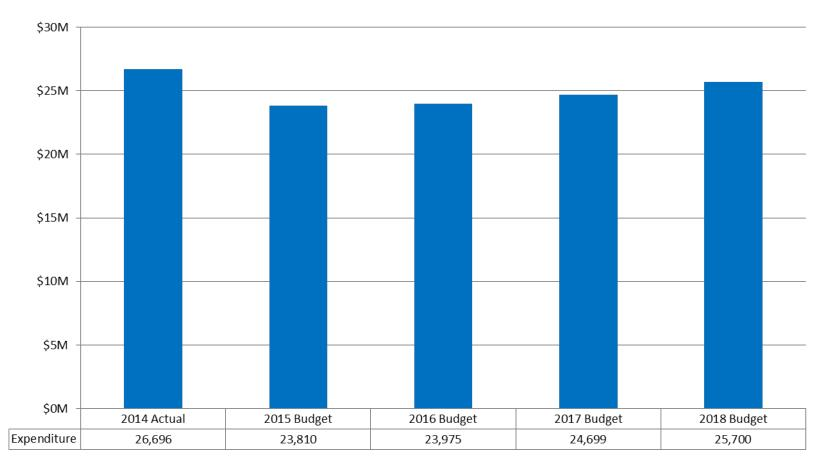
\$270 Million State of Good Repair Program



Maintain and renew roads, bridges, large culverts and traffic signals


Spending on Maintenance and Renewal Remains Consistent

Spending on State of Good Repair Program – 2014 to 2018



Pavement Preservation

- Mount Albert Road Kennedy Road to Highway 48
- St John's Sideroad Yonge Street to Bayview Avenue
- Rutherford Road CP Railway to west of Highway 27
- Bathurst Street / Green Lane West
 Intersection



\$1.4 million

Road Rehabilitation

\$16.6 million


- Woodbine Avenue: Highway 7 to 16th Avenue
- 16th Avenue: Warden Avenue to Kennedy Road
- Old Homestead Road: Warden Avenue to Station Road
- 16th Avenue: Highway 48 to Donald Cousens Parkway

- Warden Avenue: Queensville Sideroad to Ravenshoe Road
- Dufferin Street: North of Major Mackenzie Drive to Kirby Road
- 14th Avenue: Ninth Line to York/Durham Line




Crack Sealing, Guiderail Improvement, Road Patching and Emergency Repairs





Bridge and Culvert Rehabilitation

- Dufferin Street, 700m south of Major Mackenzie Drive
- Mount Albert Road, 600m east of Centre Street
- Mulock Drive, 1.3km east of Yonge Street
- Highway 27, 700m north of Highway 7
- McCowan Road, 700m north of Highway 407
- Pefferlaw Road, 1.6km west of Lake Ridge Road
- York/Durham Line, 1.9km north of Stouffville Road
- McCowan Road, 1km north of Stouffville Road
- Major Mackenzie Drive, 1.6km east of Islington Avenue
- Highway 7, 2.13km east of Warden Avenue
- Bayview Avenue, 0.8km north of Steeles Avenue



\$2.7 million

Traffic Control Signal/ Intersection Improvements

- Jane Street south of Major Mackenzie Drive
- Warden Avenue and Vivian Road
- Dufferin Street at Royal Crest Academy
- Jane Street at Ahmadiyya Baitul Islam Mosque
- Kennedy Road at Milliken Mills High School South Access
- Village Parkway/Country Estates Drive and 16th Avenue
- Donald Cousens Parkway and Delray Drive
- Elgin Mills Road and Duke of York/Prince Regent
- Bathurst Street and Tower Hill Road
- Weston Road and Chatfield Drive/Retreat Boulevard
- Davis Drive and Eagle Street
- Islington Avenue and Hayhoe Lane
- Highway 7 and Main Street
- Major Mackenzie Drive at Melville Avenue
- Yonge Street at North Lake Road/Aubrey Avenue
- School Zone Flashers two locations
- Flashing Beacons two locations



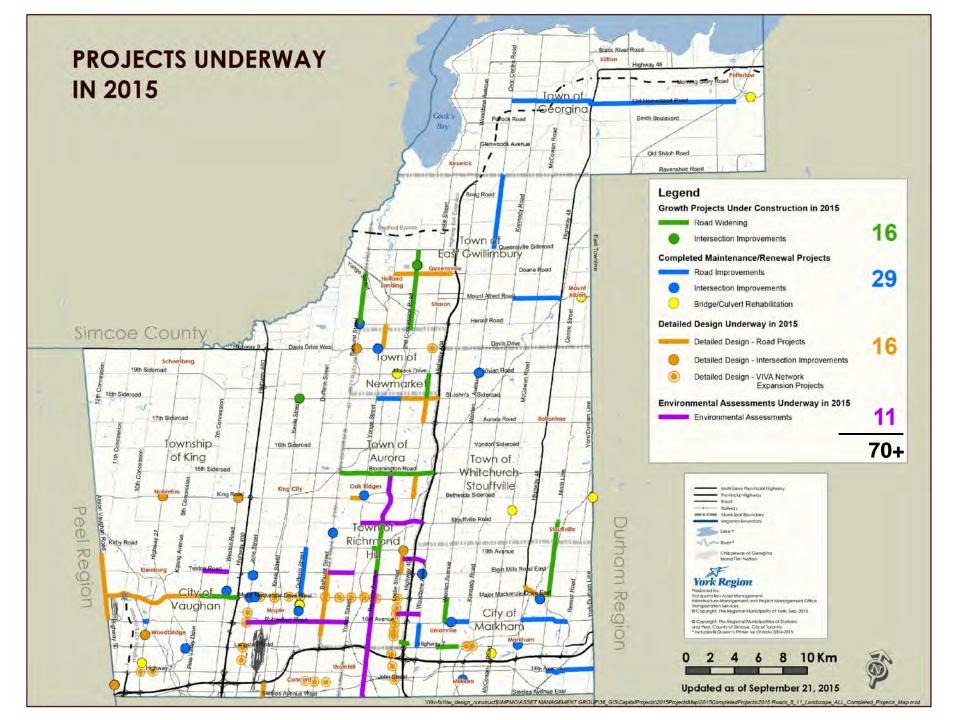
\$2.4 million

Zebra Markings

- Dufferin Street at Dufferin Hill/Apple Blossom
- Woodbine Avenue at Church Street
- Green Lane East at Harry Walker Parkway
- Bayview Avenue at the Real Canadian
 Superstore
- Ninth Line at Tier's Gate/White's Hill
- Warden Avenue at Commercial Entrance
 north of Steeles
- Leslie Street at Elgin Street
- Leslie Street at Gorham Street
- Leslie Street at Leslie Valley Drive/Ringwell
 Drive
- Leslie Street at Jacarandah Drive/Stellar Drive
- Leslie Street at Srigley Street/Stackhouse Road
- Leslie Street at Wayne Drive

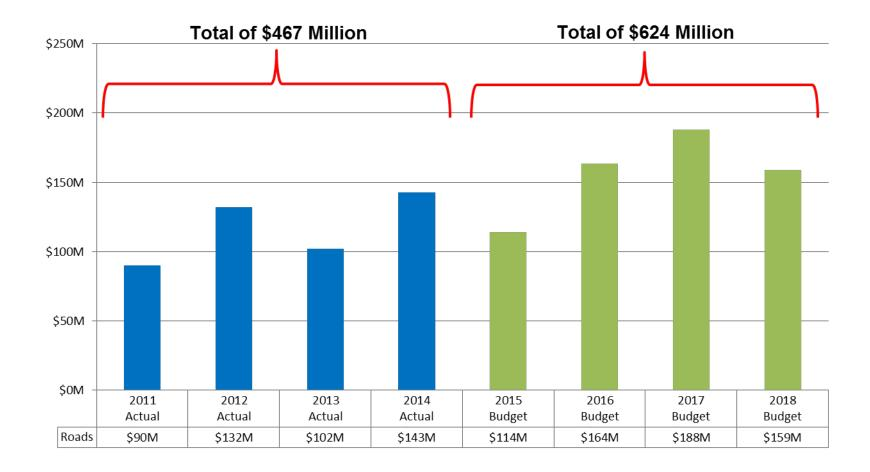


\$0.8 million



Increase in Road Improvements Budget

Overall Spending on Roads 2011 to 2018



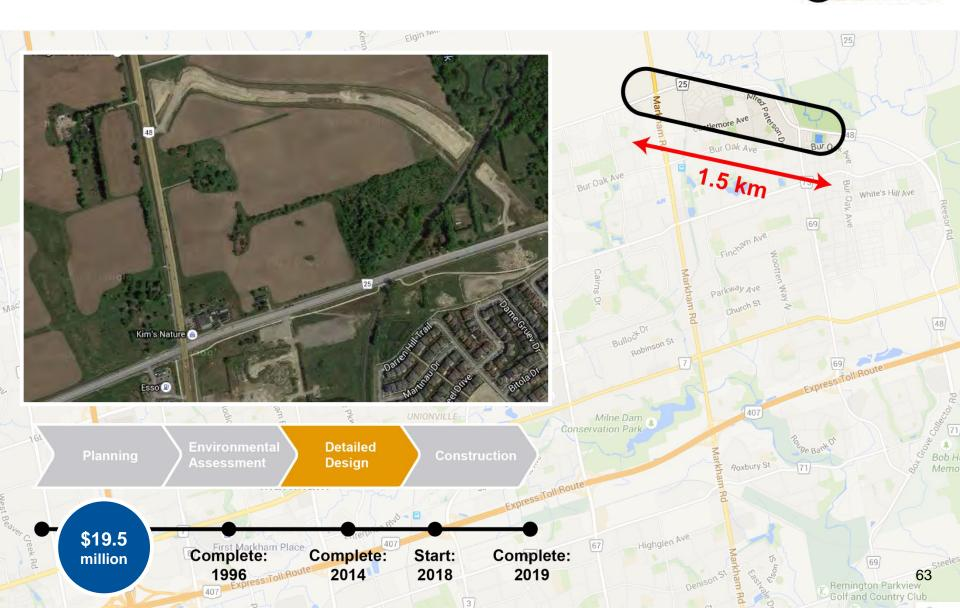
Salim Alibhai, P.Eng.

Director, Capital Planning and Delivery Transportation Services

1-877-464-9675 ext. 75229 salim.alibhai@york.ca



Donald Cousens Parkway Extension Major Mackenzie Drive to Highway 48



Yonge Street Davis Drive to Green Lane

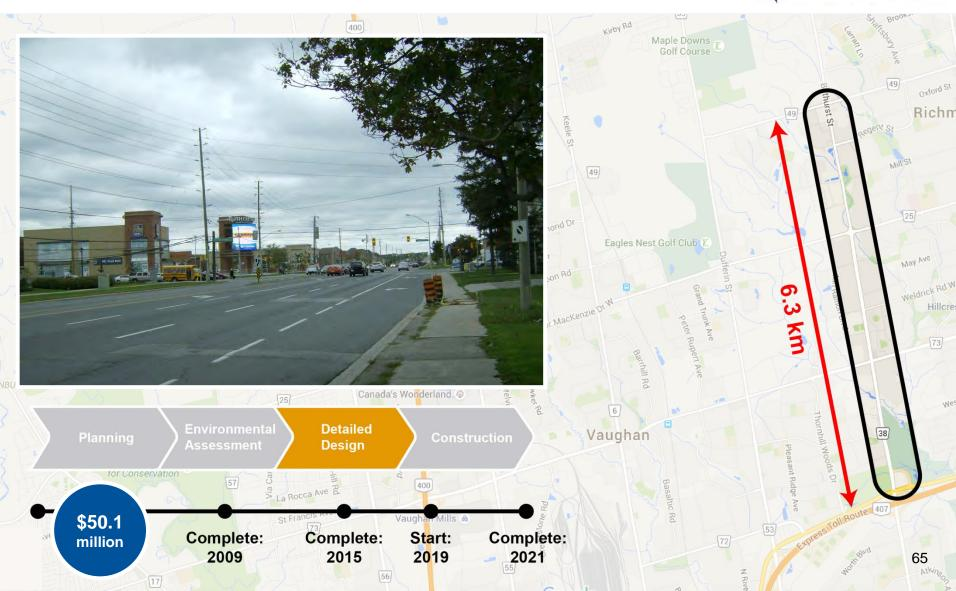






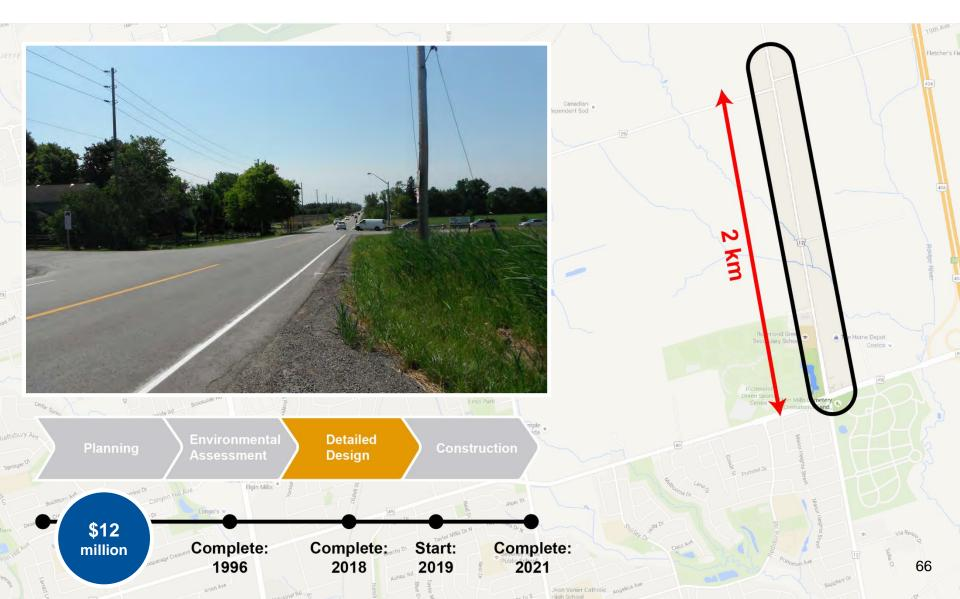
Bathurst Street Highway 7 to Elgin Mills Road





Leslie Street Elgin Mills Road to 19th Avenue





Highway 50 Rutherford Road to Albion-Vaughan Road/Mayfield Road

Region of Peel





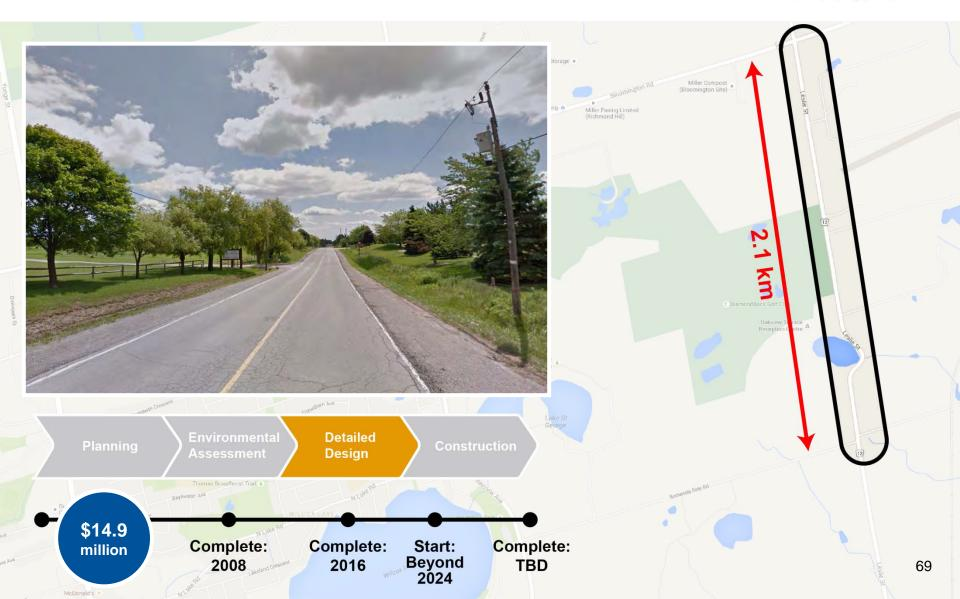
Doane Road Yonge Street to Highway 404





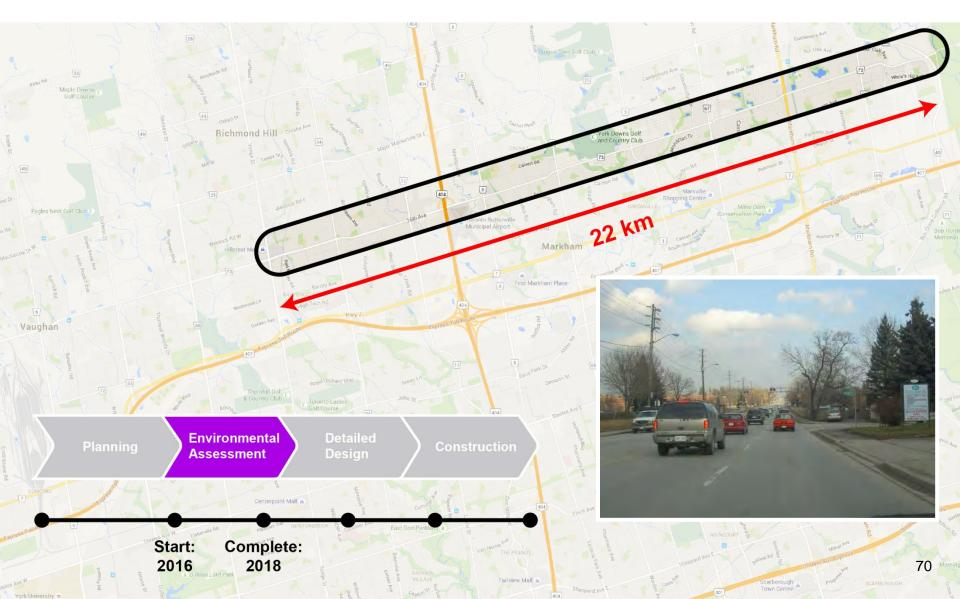
Leslie Street Bethesda Sideroad to Bloomington Road





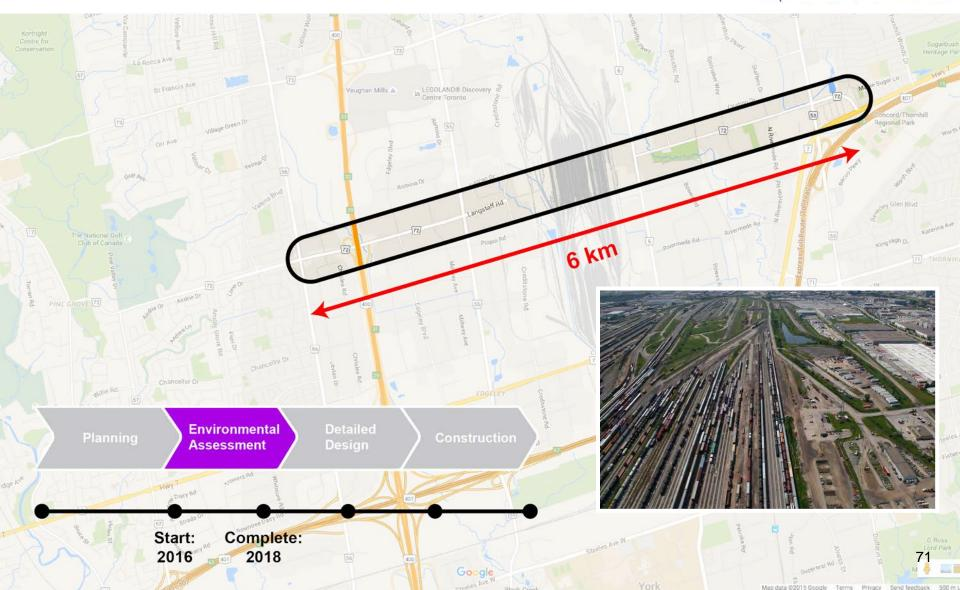
16th Avenue Yonge Street to Reesor Road





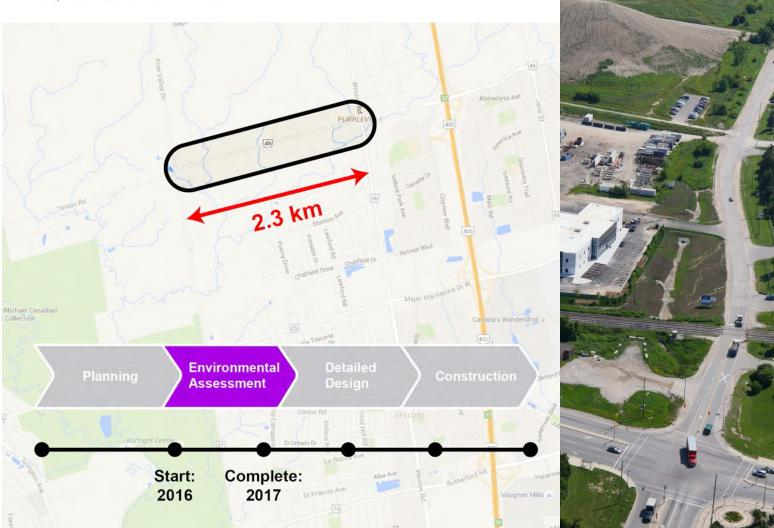
Langstaff Road Weston Road to Highway 7





Teston Road Keele Street to Bathurst Street





States and