

MAP 6 **ENVIRONMENTALLY** SIGNIFICANT AREAS and AREAS of NATURAL and SCIENTIFIC INTEREST

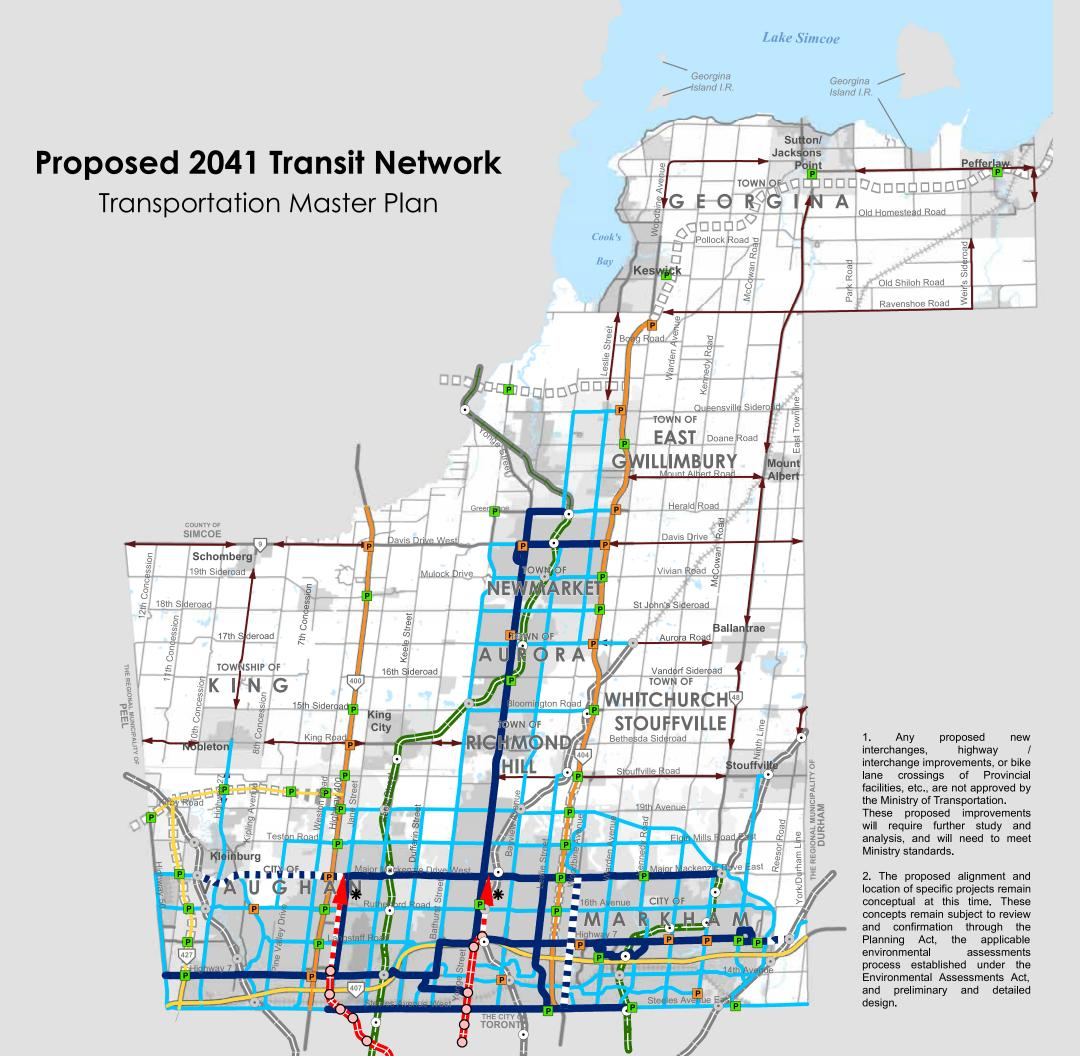






Produced by: Geographic Information Services Branch Office of the Chief Administrative Officer © Copyright, The Regional Municipality of York, April 2016

© Copyright, The Regional Municipalities of Durham and Peel, County of Simcoe, City of Toronto © Queen's Printer for Ontario 2003-2013, Includes Greenbelt and Oak Ridges Moraine Boundaries and Water Features



Thursday, May 12, 2016

Rapid Transit Corridor

■ ■ ■ Rapid Transit Subject to Further Study

Frequent Transit Network

Highway Bus Service (YRT/Viva, GO)

Transitway

Rural Bus Connections

Subway Extension

Potential Subway Extension to be Determined by Future Study

Future Subway Station

GO Train, 15-min Two Way All Day

GO Train, Two Way All Day Service

GO Train, Rush Hour Service

Existing GO Station

Potential GO Station

Existing Commuter Lots

Potential Commuter Lots

Note:

Special Study Area

BASE MAP INFORMATION

Provincial Freeway

Provincial Highway

Road

HHHH Railway



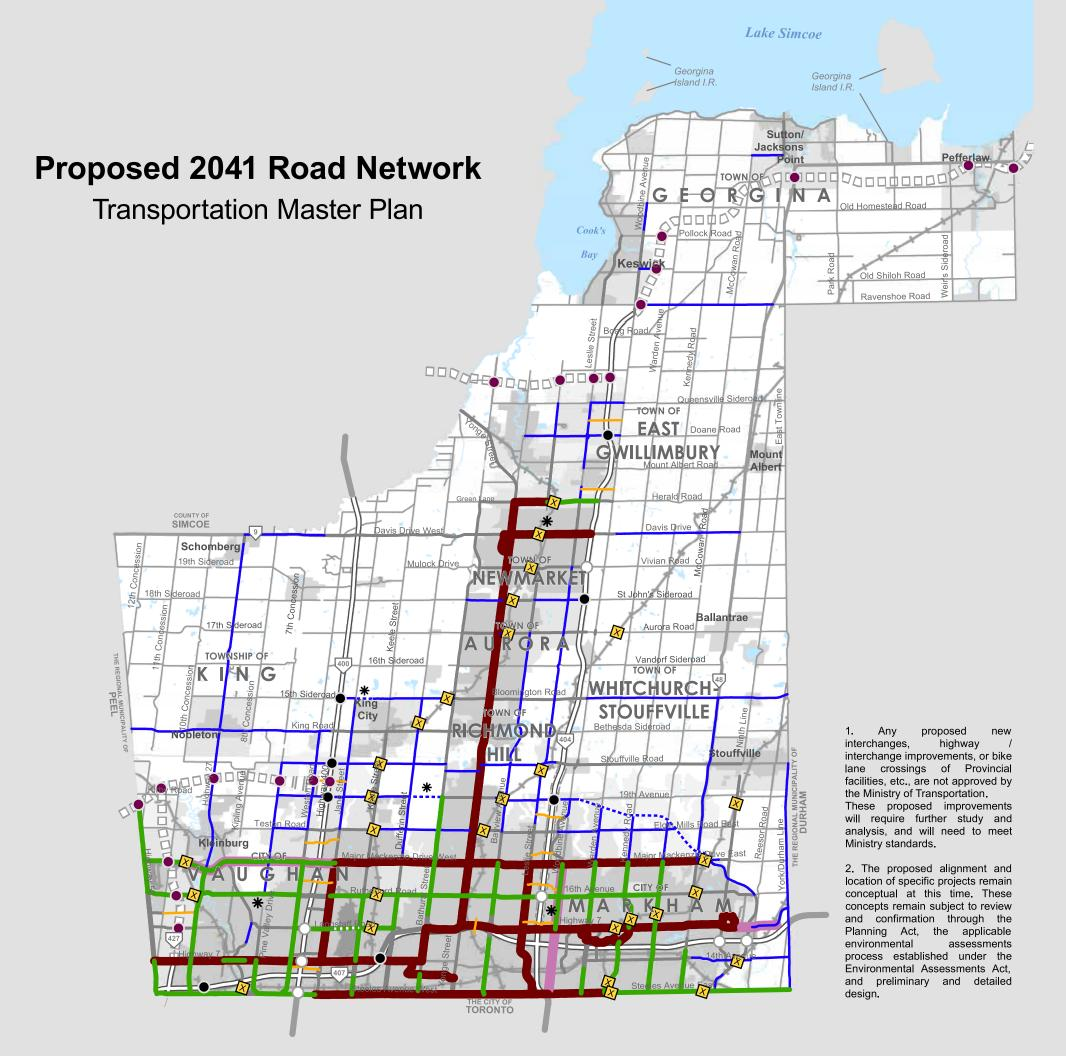






Produced by: Infrastructure Management & PMO Branch Transportation Services © Copyright, The Regional Municipality of York,

© Copyright, The Regional Municipalities of Durham and Peel, County of Simcoe, City of Toronto © Queen's Printer for Ontario 2003-2010. Includes Greenbelt and Oak Ridges Moraine Boundaries and Water Features



Thursday, May 12, 2016

4 Lane Network

Proposed Future 4 Lane Widening

Existing 4 Lane Road

Proposed New 4 Lane Road

6 Lane Network

Proposed Future 6 Lane Widening

Existing 6 Lane Road

Proposed New 6 Lane Road

Note:

* Special Study Area

Interchange Improvements (to be confirmed by MTO)

- Future Interchange on Existing Freeway
- Future Interchange on Future Freeway
- Other Interchange Improvement

Other Improvements

Rapid Transit

Rapid Transit Subject to Further Study

Midblock Crossing

Proposed Grade Separation (Road Classification Study to identify grade separations on collector roads)

BASE MAP INFORMATION

Provincial Freeway

Provincial Highway

Road

Railway



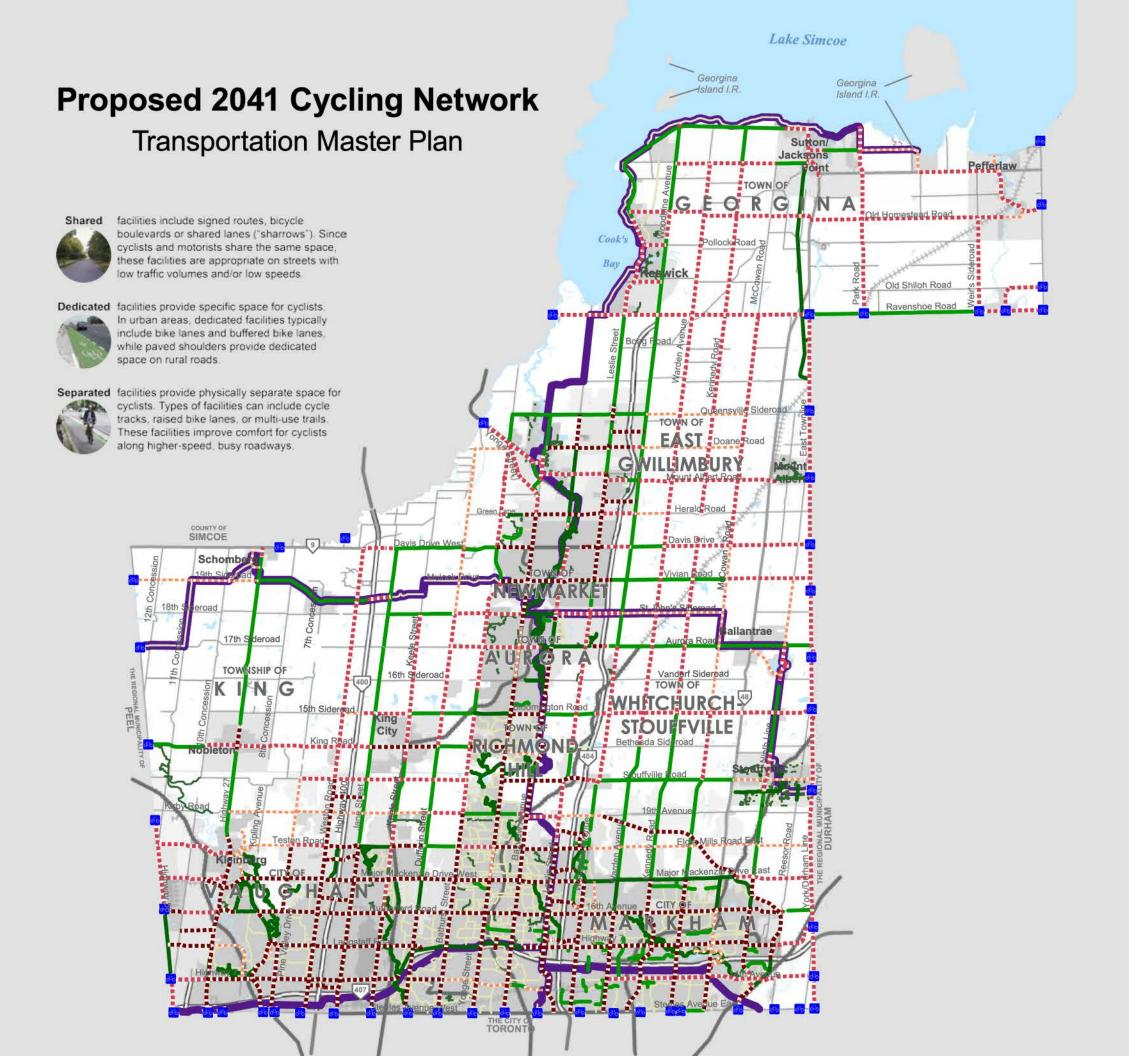






Produced by: Infrastructure Management & PMO Branch Transportation Services © Copyright, The Regional Municipality of York, May 2016

© Copyright, The Regional Municipalities of Durham and Peel, County of Simcoe, City of Toronto © Queen's Printer for Ontario 2003-2010. Includes Greenbelt and Oak Ridges Moraine Boundaries and Water Features



Thursday, May 12, 2016

Existing Cycling Network

- Shared Facility
- Dedicated Facility
- Separated Facility

Proposed Cycling Facilities

- Local Cycling Route of Regional Significance
- --- Dedicated
- · Separated
- Conceptual Region-Wide Trail System
- External Connection

GO Rail

Rapid Transit / GO Corridor

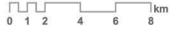
BASE MAP INFORMATION

Provincial Freeway

Provincial Highway

Road

***** Railway



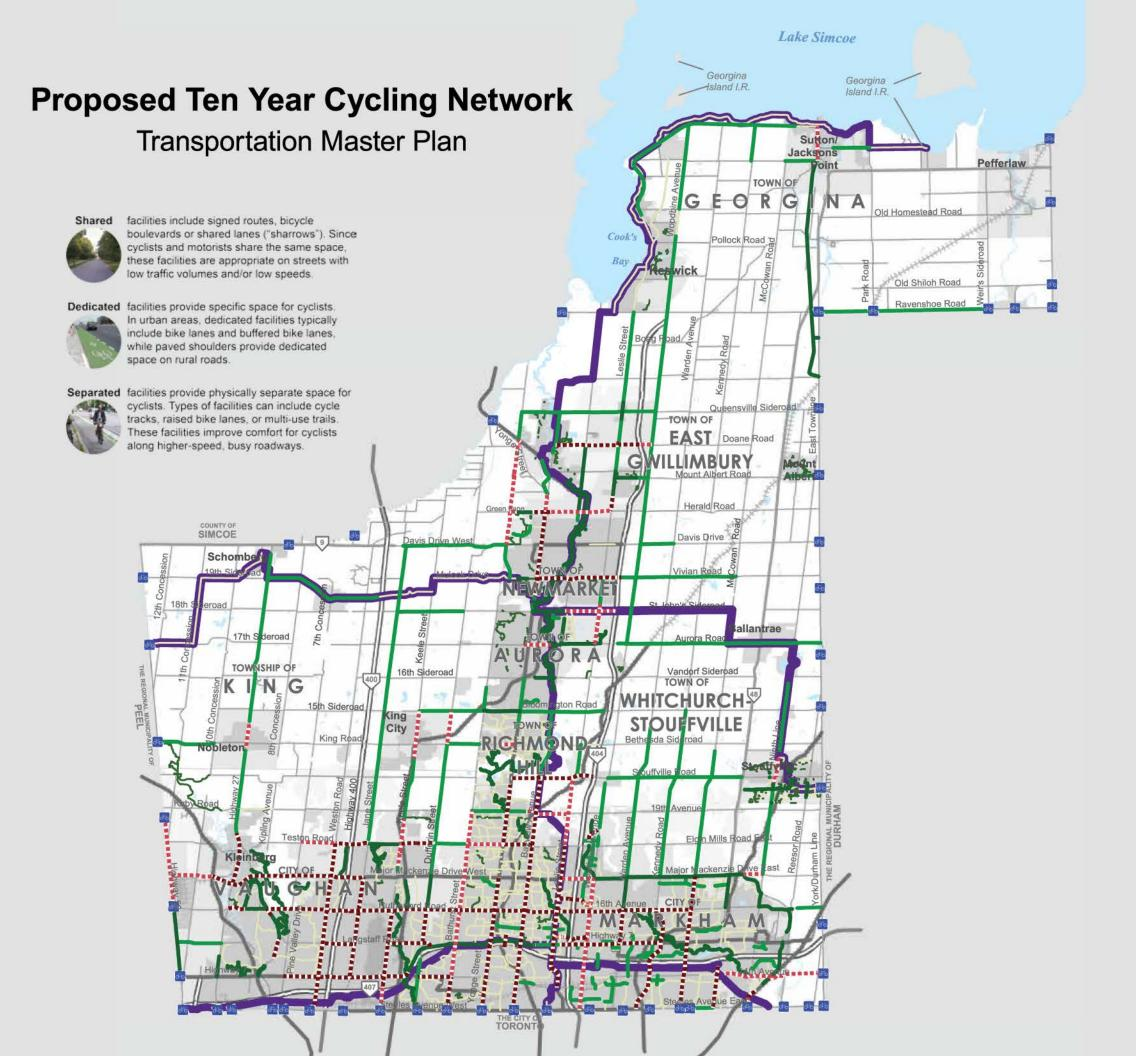






Produced by: Infrastructure Management & PMO Branch Transportation Services © Copyright, The Regional Municipality of York, May 2016

© Copyright, The Regional Municipalities of Durham and Peel, County of Simcoe, City of Toronto © Queen's Printer for Ontario 2003-2010, Includes Greenbelt and Oak Ridges Moraine Boundaries and Water Features



Thursday, May 12, 2016

Existing Cycling Network

- Shared Facility
- Dedicated Facility
- Separated Facility

Proposed Cycling Facilities

- Local Cycling Route of Regional Significance
- •••• Dedicated
- · Separated
- Conceptual Region-Wide Trail System
- External Connection

GO Rail

BASE MAP INFORMATION

Provincial Freeway

Provincial Highway

Road

***** Railway









Produced by: Infrastructure Management & PMO Branch Transportation Services © Copyright, The Regional Municipality of York, May 2016

© Copyright, The Regional Municipalities of Durham and Peel, County of Simcoe, City of Toronto © Queen's Printer for Ontario 2003-2010, Includes Greenbelt and Oak Ridges Moraine Boundaries and Water Features