Amendment 1 to the Official Plan for the Regional Municipality of York

File 19OP-2009-001

As approved by the Ontario Municipal Board through orders issued December 13, 2012 and March 5, 2013

AMENDMENT 1 TO THE OFFICIAL PLAN FOR THE REGIONAL MUNICIPALITY OF YORK

PART A - THE PREAMBLE

1. Purpose of the Amendment:

This Amendment expands the Urban Area of the Town of East Gwillimbury to provide opportunities for urban growth to the year 2031.

2. Location:

This urban expansion is within the Town of East Gwillimbury as shown on attached Figures 1 to 8, being excerpts from Maps 1 to 6, Maps 8 and 11 of the York Region Official Plan – December 2009 (as amended through Ontario Municipal Board Decision of December 13, 2012).

3. Basis:

Places to Grow, The Growth Plan for the Greater Golden Horseshoe requires that Regional population and employment forecasts prescribed through Schedule 3 to the Growth Plan be allocated to local municipalities. Further the Growth Plan requires that comprehensive municipal reviews undertake land budget analysis to justify urban expansions.

Regional population and employment forecasts and land budget was received and endorsed by Regional Council in January 2009. Population and employment forecasts were confirmed when the Draft York Regional Official Plan was released for public review and comment in June 2009.

The updated York Region Official Plan was adopted in December 2009 with Table 1 to the Plan identifying the population and employment forecasts to 2031 allocated to local municipalities.

A refined Regional land budget analysis, endorsed by Regional Council in March 2010, has resulted from ongoing discussions with local municipalities regarding land supply, the reduction in the total employment numbers to 780,000 and refinement of land takeouts for environmental features and non-developable lands within white belt areas. Further, urban expansion is not permitted into either the Protected Countryside of the Greenbelt Plan Area or into the Oak Ridges Moraine Conservation Plan Area.

The land budget analysis has indicated that additional urban land designations are required in each white belt community to meet the 2031 growth forecasts.

The Ministry of Municipal Affairs and Housing has advised that that designation of proposed urban expansions in the white belt communities requires a public review and amendment process separate from the Official Plan.

This Proposed Amendment provides for identification of an urban expansion area in the Town of East Gwillimbury consistent with the growth management work undertaken by the Region and the Town of East Gwillimbury as well as amending policies that referred to future urban expansion and the definition of New Community Area which referred to asterisks on Map 1.

PART B - THE AMENDMENT

All of the Amendment entitled PART B - THE AMENDMENT, consisting of the attached Figures 1 to 8 being excerpts from Maps 1 to 6, Map 8, and Map 11 of the York Region Official Plan – December 2009 (as amended through Ontario Municipal Board Decision of December 13, 2012), constitutes Amendment 1 to the Official Plan for the Region of York.

The Official Plan for the Region of York is hereby amended by the following:

- That Map 1 Regional Structure as shown on Figure 1 following is amended by designating the lands outlined in black and coloured pink within the Town of East Gwillimbury as Urban Area and continuing to identify lands within the subject lands as part of the Regional Greenlands System and a Regional Corridor.
- 2. That Map 2 Regional Greenlands System as shown on Figure 2 following is amended by designating the lands outlined in black and coloured pink within the Town of East Gwillimbury as Urban Area and continuing to identify lands within the subject lands as part of the Regional Greenlands System.
- 3. That Map 3 Environmentally Significant Areas and Life Science Areas of Natural and Scientific Interest as shown on Figure 3 following is amended by designating the lands outlined in black and coloured pink within the Town of East Gwillimbury as Urban Area.
- 4. That Map 4 Key Hydrologic Features as shown on Figure 4 following is amended by designating the lands outlined in black and coloured pink within the Town of East Gwillimbury as Urban Area and continuing to identify Wetlands and Permanent or Intermittent Streams within the subject lands.

- 5. That Map 5 Woodlands as shown on Figure 5 following is amended by designating the lands outlined in black and coloured pink within the Town of East Gwillimbury as Urban Area and continuing to identify Woodlands and Conservation Areas/Regional Forest within the subject lands.
- 6. That Map 6 Wellhead Protection Areas as shown on Figure 6 following is amended by designating the lands outlined in black and coloured pink within the Town of East Gwillimbury as Urban Area and continuing to identify lands within the subject lands as part of the Wellhead Protection Area.
- 7. That Map 8 Agricultural and Rural Areas as shown on Figure 7 following is amended by deleting the lands hatched in black from the Agricultural Area in the Town of East Gwillimbury.
- 8. That Map 11 Transit Network as shown on Figure 8 following is amended by designating the lands outlined in black and coloured pink within the Town of East Gwillimbury as Urban Area and continuing to identify Regional Rapid Transit Corridors and Regional Transit Priority Network and Existing Commuter Rail Line within the subject lands.

EXCERPT FROM MAP 1

REGIONAL STRUCTURE

Regional Centre

Regional Corridor Subway Extension

Urban Area

Towns and Villages

Regional Greenlands System (Schematic, See Map 2 for details)

Oak Ridges Moraine Conservation Plan

Oak Ridges Moraine Boundary

Natural Core Area Designation

Natural Linkage Area Designation

Countryside Area Designation / Hamlet

Greenbelt Plan

Greenbelt Plan Area Boundary

Greenbelt Protected Countryside / Hamlet

Holland Marsh Specialty Crop Area

Area Subject to the Lake Simcoe Protection Plan

Parkway Belt West Plan

Ministers Decision on ORMCP Designation Deferred

Provincial Highways Existing

Controlled Access Highway

Under Construction

Planned Corridors - Transportation

Proposed - EA Approved

Conceptual - Alignment Not Defined

Municipal Boundary

Regional Boundary

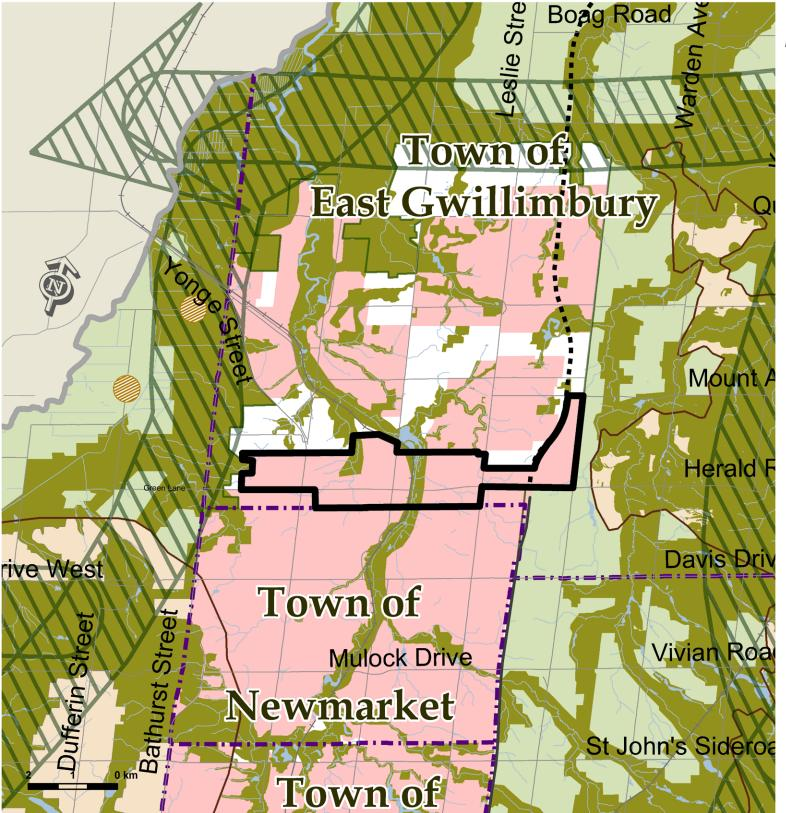
Note: For detailed land use designations outside of the Urban Area, Towns & Villages and Natural Core and Natural Linkage Areas of the Oak Ridges Moraine Conservation Plan see Map 8 - Agricultural and Rural Area





Produced by: Geographic Information Services Branch Office of the Chief Administrative Officer © Copyright, The Regional Municipality of York, April 2016

© Copyright, The Regional Municipalities of Durham and Peel, County of Simcoe, City of Toronto © Queen's Printer for Ontario 2003-2010, Includes Greenbelt and Oak Ridges Moraine Boundaries and Water Features



EXCERPT FROM MAP 2

REGIONAL GREENLANDS **SYSTEM**



Regional Greenlands System



Greenlands System Vision



Urban Area



Towns and Villages



Hamlet



Oak Ridges Moraine Conservation Plan



Oak Ridges Moraine Boundary



Oak Ridges Moraine Plan Area



Greenbelt Plan Area Boundary



Greenbelt Protected Countryside / Hamlet



Area Subject to the Lake Simcoe Protection Plan

Provincial Highways



Existing

Controlled Access Highway

Under Construction



Municipal Boundary



Regional Boundary

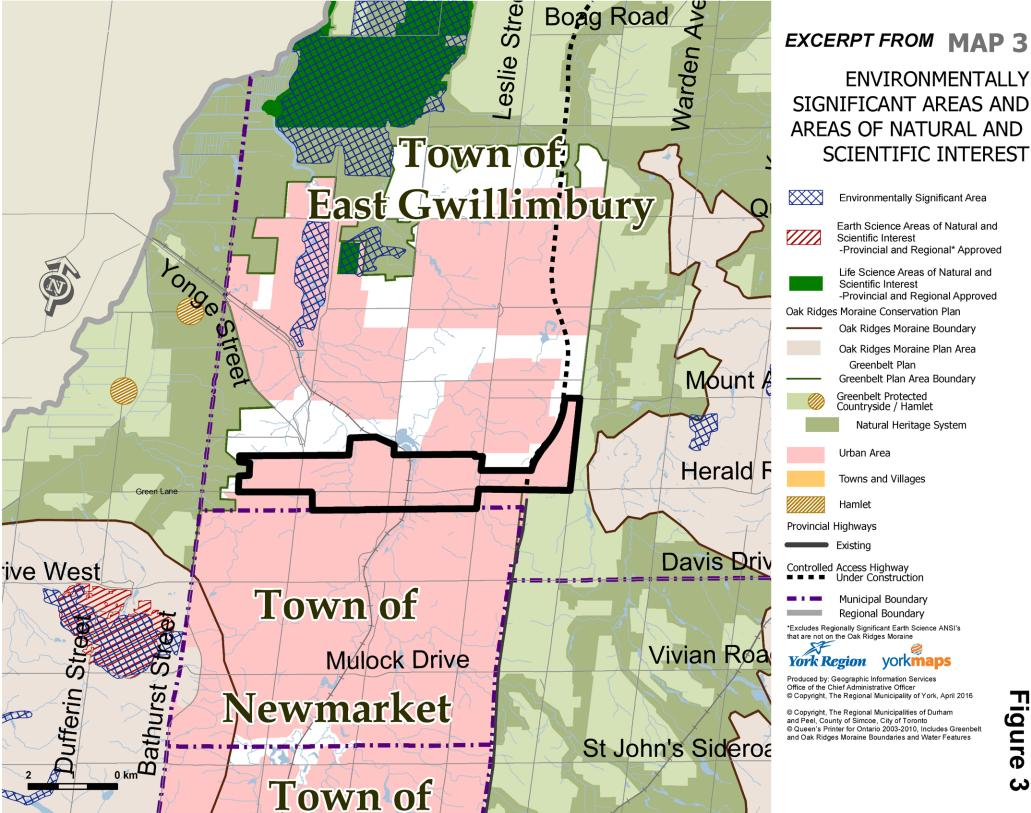
*The Greenlands System Vision identified on Map 2 of this Plan is intended to conceptually identify, with broad arrows, the general location of corridors within and beyond the Region that will perform major linkage functions on a Regional scale and will be further assessed as part of ongoing planning initiatives





Produced by: Geographic Information Services Office of the Chief Administrative Officer © Copyright, The Regional Municipality of York, April 2016

© Copyright, The Regional Municipalities of Durham and Peel, County of Simcoe, City of Toronto © Queen's Printer for Ontario 2003-2010, Includes Greenbelt and Oak Ridges Moraine Boundaries and Water Features



EXCERPT FROM MAP 4

KEY HYDROLOGIC FEATURES

Provincially Significant and Provincial Plan Area Wetlands

Other Evaluated Wetlands

Kettle Lake

Permanent or Intermittent Stream*

Oak Ridges Moraine Conservation Plan

Oak Ridges Moraine Boundary

Oak Ridges Moraine Plan Area

Greenbelt Plan

Greenbelt Plan Area Boundary

Greenbelt Protected Countryside / Hamlet

Natural Heritage System

Urban Area

Towns and Villages

////// Hamlet

Provincial Highways

Existing

Controlled Access Highway

■ ■ ■ Under Construction

Municipal Boundary

Regional Boundary

* to be confirmed through application of the policies of this plan



Produced by: Geographic Information Services
Office of the Chief Administrative Officer
© Copyright, The Regional Municipality of York, April 2016

© Copyright, The Regional Municipalities of Durham and Peel, County of Simcoe, City of Toronto © Queen's Printer for Ontario 2003-2010, Includes Greenbelt and Oak Ridges Moraine Boundaries and Water Features

EXCERPT FROM MAP 5 **WOODLANDS**

Woodlands

Conservation Area / Regional Forest

Provincial Park/ Nature Reserve

Rouge Park

Oak Ridges Moraine Conservation Plan

Oak Ridges Moraine Plan Area

Greenbelt Plan Area Boundary

Greenbelt Protected Countryside / Hamlet

Natural Heritage System

Towns and Villages

Municipal Boundary

Regional Boundary



Produced by: Geographic Information Services Office of the Chief Administrative Officer © Copyright, The Regional Municipality of York, April 2016

and Peel, County of Simcoe, City of Toronto © Queen's Printer for Ontario 2003-2010, Includes Greenbelt and Oak Ridges Moraine Boundaries and Water Features

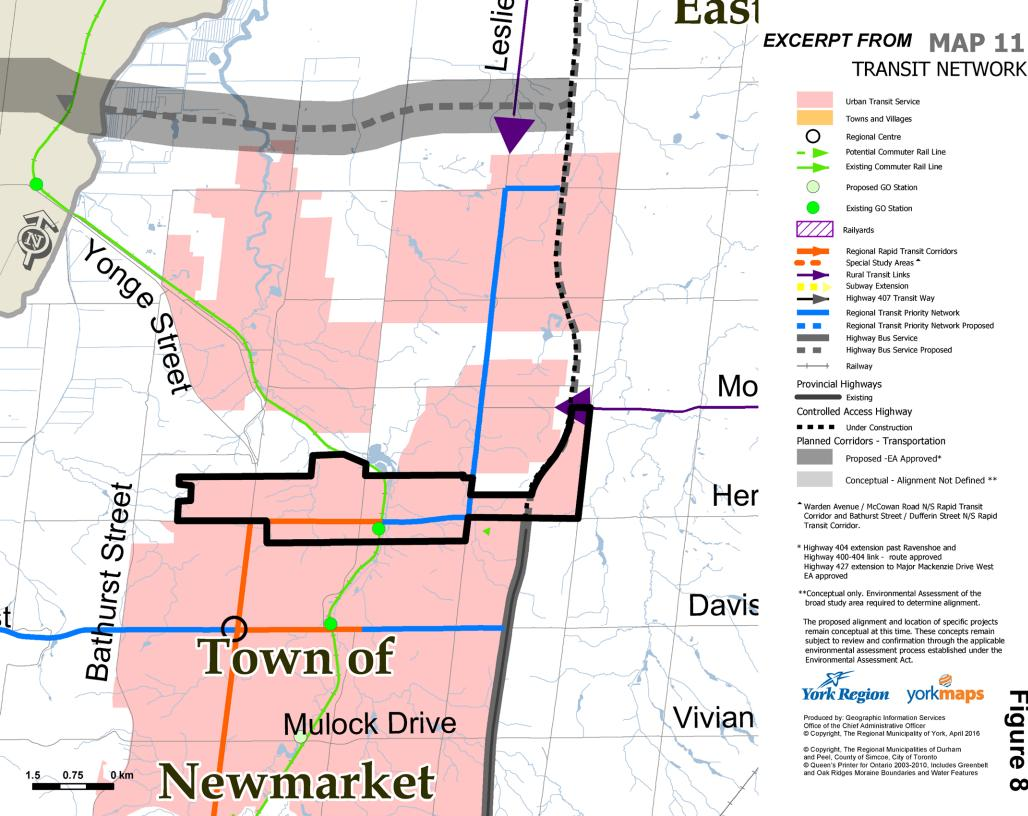


Figure ∞