# Environment and Land Tribunals Ontario

#### Ontario Municipal Board

 655 Bay Street, Suite 1500

 Toronto ON
 M5G 1E5

 Telephone:
 (416) 212-6349

 Toll Free:
 1-866-448-2248

 Fax:
 (416) 326-5370

 Website:
 www.elto.gov.on.ca

## **VIA EMAIL**

June 6, 2012

Denis Kelly, Clerk Regional Municipality of York 17250 Yonge Street Newmarket, Ontario L3Y 6Z1

Dear Mr. Kelly:

### RE: OMB Case & File No. PL101237 Regional Municipality of York File No. D05.2009.002 Regional Official Plan Amendment No. 2 (ROPA 2) to the Official Plan of the Regional Municipality of York Appeal under Subsection 17(24) of the *Planning Act* by Sustainable Vaughan

## Subsection 17(30) of the Planning Act provides;

(30) If all appeals under subsection (24) in respect of all or part of the decision of council are withdrawn and the time for filing appeals has expired, the secretary of the Municipal Board shall notify the clerk of the municipality that made the decision and,

(a) the decision or part of the decision that was the subject of an appeal is final, and

(b) the plan or part of the plan that was adopted and in respect of which all appeals have been withdrawn comes into effect as an official plan or part of an official plan on the day the last outstanding appeal has been withdrawn.

I am writing to advise that the appeal by Sustainable Vaughan was withdrawn by letter dated May 22, 2012

There are no outstanding appeals in this matter, and the above noted case and file is now closed.

Yours truly, ome Mandinski -10-

JOANNE HAYES SECRETARY

- c: Scott Morrison, OMB Coordinator, Ministry of Municipal Affairs & Housing, Municipal Programs and Education Branch
  - Sybelle von Kursell, Senior Planner, Ministry of Municipal Affairs & Housing, Central Services Office

Email distribution list attached as Attachment "1" to this letter

# Tribunaux de l'environnement et de l'aménagement du territoire Ontario

Commission des affaires municipales de l'Ontario 655 rue Bay, suite 1500 Toronto ON M5G 1E5 Téléphone: (416) 212-6349 Sans Frais: 1-866-448-2248 Télécopieur: (416) 326-5370 Site Web; www.elto.gov.on.ca



#### Email Distribution List

Adam Brown Alexander Suriano Amber Stewart Antonio Dimilta Barbara Jeffrey Barbara Montgomerv Barnet Kussner Barry Horosko Bob Boxma Bobby Bhoola Brent Duguid Catherine A. Lyons Catherine M. Conrad Caterina Facciolo Chris Barnett Christel Higgs Christopher Tanzola Claudia A. Storto Daniel A. Artenosi David Bronskill David Charezenko **David Donnelly** David Klacko David Maclachlan Deborah Firestone Don Sinclair **Donald Hindson** Draga Barbir Eric Sherbert Esther Armchuk-Ball Gabe Szobel Hainalka Hartwick Howard Freidman lain Donnell Ira T. Kagan J. Marandi Jane Pepino Jason Park Jeffrey L. Davies Jeffrey Streisfield Jennifer Drake Jessica Smuskowitz Jim Okawa Joanna Wice John A.R. Dawson John M. Alati John McGovern John Taglieri

adam@shermanbrown.com alexanders@davieshowe.com amber@amberstewartlaw.com adimilta@richmondhill.ca barbara.jeffrey@york.ca Barbara.Montgomery@york.ca bkussner@weirfoulds.com bhorosko@bratty.com bob.boxma@ontario.ca bobby@ballantryhomes.com bduguid@casselsbrock.com clyons@goodmans.ca cconrad@markham.ca cfacciolo@bratty.com cbarnett@davis.ca chiggs@blg.com ctanzola@mccarthy.ca Claudia.Storto@vaughan.ca dartenosi@mccarthy.ca dbronskill@goodmans.ca David.Charezenko@iplancorp.com david@donnellylaw.ca dklacko@blg.com dmaclachlan@mac.com deborahfirestone@hotmail.com dsinclair@eastgwillimbury.ca donald@cattanach.ca dbarbir@barbirandassociates.com esherbert@markham.ca earmchuk-ball@newmarket.ca gabe.szobel@york.ca hhartwick@eastowillimbury.ca hbrplanning@bellnet.ca idonnell@donnellandassociates.com ikagan@ksllp.ca jmarandi@bellnet.ca jpepino@airdberlis.com jason.park@fmc-law.com jeffd@davieshowe.com jeffrey@landplanlaw.com jdrake@goodmans.ca jessica.s@shermanbrown.com iim@vvzed.com jwice@richmondhill.ca jdawson@mccarthy.ca iohna@davieshowe.com mcgovern@ricegroup.ca john@lormelhomes.com

Josephine Matera Judy Bates Ken Hare **Kimberly Beckman** Larry Swern Laura Bisset Leemor Valin Leo Longo Lyn Townsend Maria Gatzios Mark Flowers Mark A. Piel Mary Padula Matthew Maslow Michael Melling Neil G. Davis Patricia Foran Patrick Devine Priva Subramanian Quentin Hanchard Quinto Annibale Randal Dickie Richard R. Arblaster Roger Beaman **Roslyn Houser** Steven Ferri Sandra Malcic Sarah F. Baldwin Satinder Rai Shawn Nastke Shavlagh McLaren Signe Leisk Stephen D'Agostino Stephen Kitchen Stephen Waque Steven A. Zakem Susan Rosenthal Tara Jakic Tim Williams Tom Halinski Val Shuttleworth Vito Pacifico W. Thomas Barlow Warren Mar

jmatera@airdberlis.com jbates@goodmans.ca ken.hare@ontario.ca kimb@davieshowe.com rosestone@live.ca lbisset@davis.ca leemor@donnellylaw.ca llongo@airdberlis.com lyn.townsend@ltownsend.ca maria@gatziosplanning.com markf@davieshowe.com mark.piel@fmc-law.com mpadula@trebnet.com matthewm@davieshowe.com michaelm@davieshowe.com Neil.Davis@DavisWebb.com pforan@airdberlis.com patrick.devine@fmc-law.com priva@donnellylaw.ca ghanchard@trca.on.ca gannibale@loonix.com rdickie@pmgplanning.ca rick@arblasterlaw.com rbeaman@thomsonrogers.com rhouser@goodmans.ca sferri@loonix.com sandra.malcic@york.ca sbaldwin@larkinassociates.com sustainablevaughan@gmail.com Shawn.Nastke@vork.ca mclarens@mmm.ca sleisk@casselsbrock.com sdagostino@thomsonrogers.com skitchen@king.ca swaque@blg.com szakem@airdberlis.com susanr@davieshowe.com tjakic@blg.com tim@shermanbrown.com thalinski@airdberlis.com vshuttleworth@eastgwillimbury.ca pacifico@bellnet.ca tbarlow@fasken.com wmar@aurora.ca

# Amendment 2 to the Official Plan for the Regional Municipality of York

File 19OP-2009-002

As modified September 2010

# AMENDMENT 2 TO THE OFFICIAL PLAN FOR THE REGIONAL MUNICPALITY OF YORK

#### PART A - THE PREAMBLE

#### 1. <u>Purpose of the Amendment:</u>

This Amendment expands the Urban Area of the City of Vaughan and deletes two Hamlet designations within the urban expansion area to provide opportunities for urban growth to the year 2031.

2. Location:

This urban expansion is within the City of Vaughan as shown on attached Figures 1 to 8, being excerpts from Maps 1 to 6, Maps 8 and 11 of the York Region Official Plan – December 2009.

### 3. <u>Basis:</u>

Places to Grow, The Growth Plan for the Greater Golden Horseshoe requires that Regional population and employment forecasts prescribed through Schedule 3 to the Growth Plan be allocated to local municipalities. Further the Growth Plan requires that comprehensive municipal reviews undertake land budget analysis to justify urban expansions.

Regional population and employment forecasts and land budget was received and endorsed by Regional Council in January 2009 and population and employment forecasts were confirmed when the Draft York Regional Official Plan was released for public review and comment in June 2009.

The updated York Region Official Plan was adopted in December 2009 with Table 1 to the Plan identifying the population and employment forecasts to 2031 allocated to local municipalities.

A refined Regional land budget analysis, endorsed by Regional Council in March 2010, has resulted from ongoing discussions with local municipalities regarding land supply, the reduction in the total employment numbers to 780,000 and refinement of land take-outs for environmental features and non-developable lands within white belt areas. Further, urban expansion is not permitted into either the Protected Countryside of the Greenbelt Plan Area or into the Oak Ridges Moraine Conservation Plan Area. The land budget analysis has indicated that additional urban land designations are required in each white belt community to meet the 2031 growth forecasts.

The Ministry of Municipal Affairs and Housing has advised that that designation of proposed urban expansions in the white belt communities requires a public review and amendment process separate from the Official Plan.

This Proposed Amendment provides for:

- identification of urban expansion areas in the City of Vaughan,
- the addition of a new policy that recognizes that the Proposed GTA West Corridor location may impact the urban expansion area to the west of Highway 400.
- the deletion of two Hamlet designations within the urban expansion area consistent with the growth management work undertaken by the Region and the City of Vaughan, and
- the redesignation of lands at the north-east corner of Weston Road and Teston Road to "Urban Area". These lands are currently developed as an estate residential development, but are to be included in the urban boundary as part of the City of Vaughan Official Plan, 2010.

## PART B - THE AMENDMENT

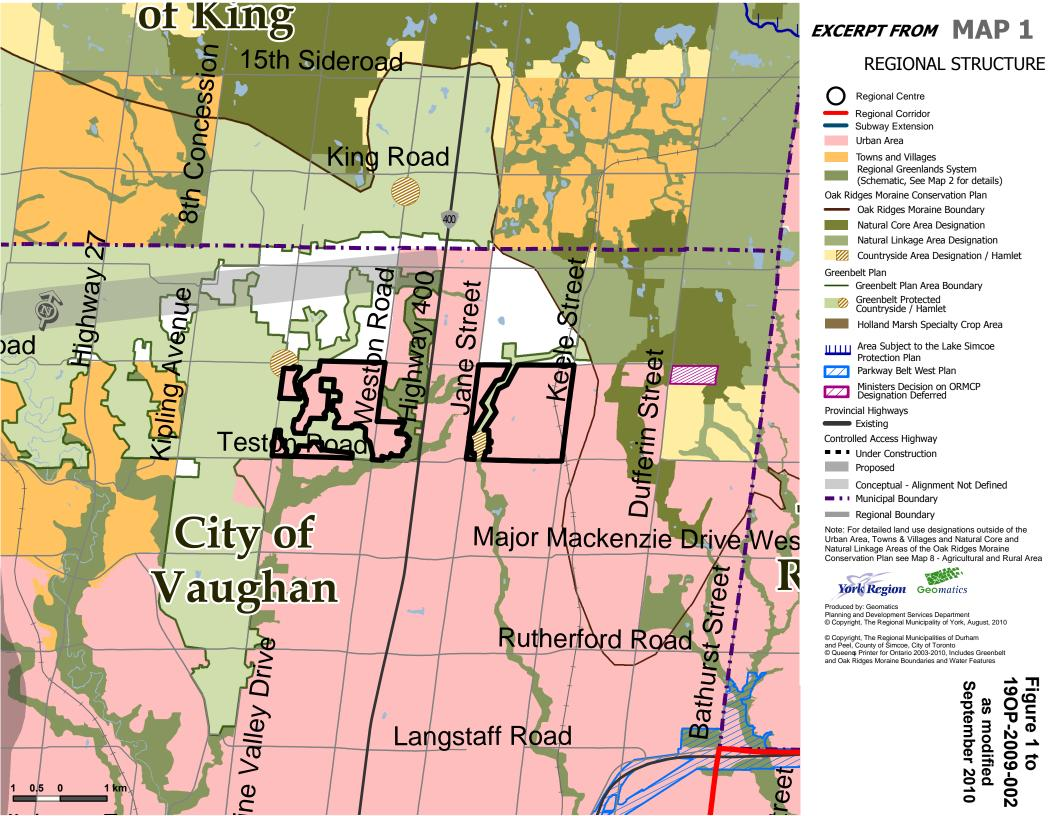
All of the Amendment entitled PART B - THE AMENDMENT, consisting of the attached Figures 1 to 10 being excerpts from Maps 1 to 6, Map 8, and Map 11 of the York Region Official Plan – December 2009, constitutes Amendment 2 to the Official Plan for the Region of York.

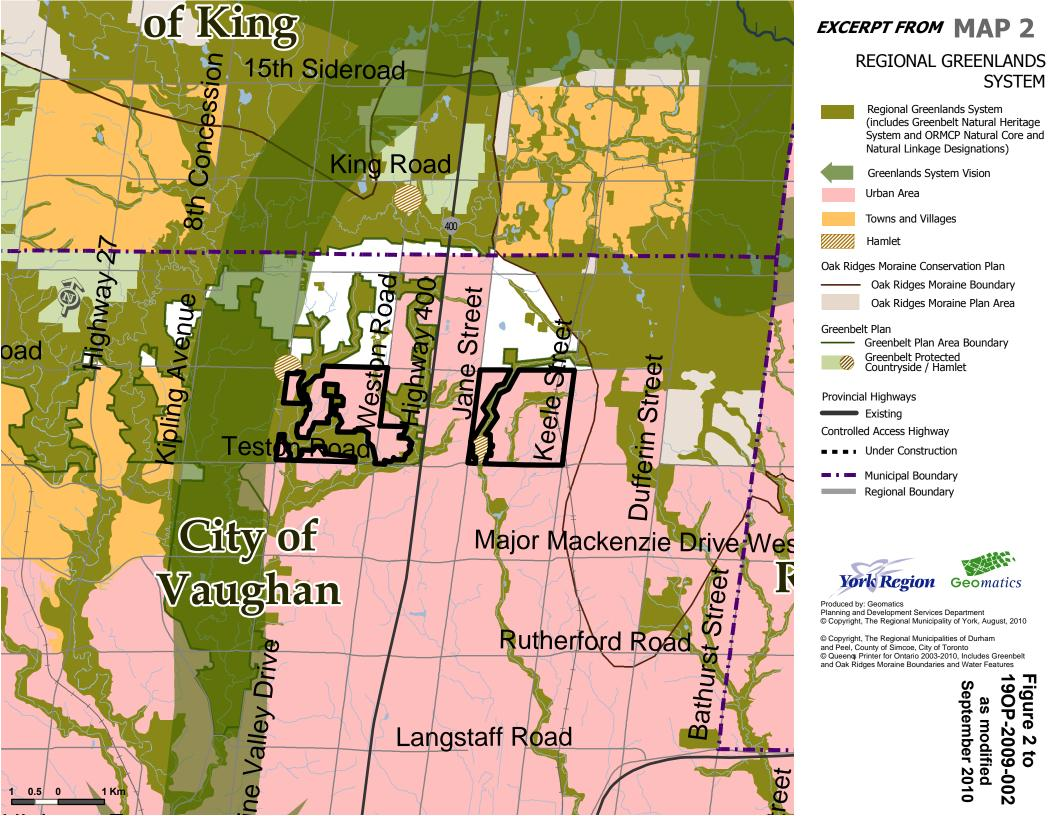
The Official Plan for the Region of York is hereby amended by the following:

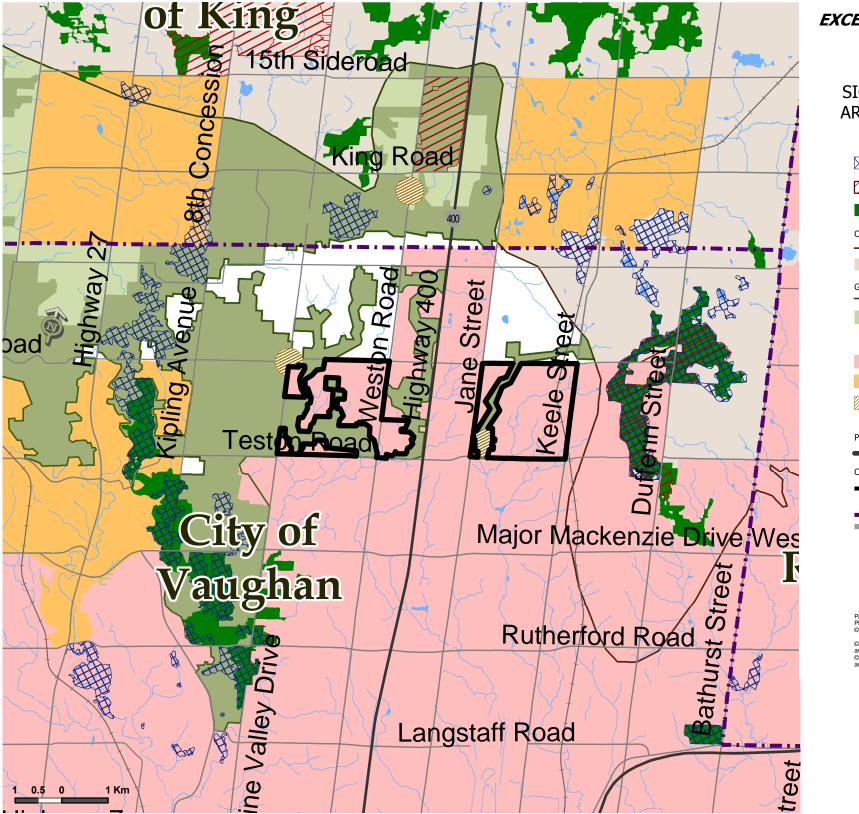
- 1. The addition of a new Policy 7.2.60 as follows, with renumbering of subsequent policies:
  - "7.2.60 That within Lot 29 and Lot 30 Concession 6, City of Vaughan, implementing local Official Plans and Secondary Plans for the lands shall include policies to protect the Future GTA West Transportation Corridor, to the satisfaction of the Province. These policies may include provisions for the phased release of lands, without amendment to this Plan, if such release does not preclude or predetermine the implementation of the transportation facilities within the Corridor."
- 2. That Map 1 Regional Structure as shown on Figure 1 following is amended:
  - (a) By deleting the Hamlet identifications from the lands outlined in black; and,
  - (b) By designating the lands outlined in black and coloured pink within the City of Vaughan as Urban Area.

- 3. That Map 2 Regional Greenlands System as shown on Figure 2 following is amended:
  - (a) By deleting the Hamlet identifications from the lands outlined in black; and,
  - (b) By designating the lands outlined in black and coloured pink within the City of Vaughan as Urban Area and continuing to identify lands in the area as part of the Regional Greenlands System within the subject lands.
- 1. That Map 3 Environmentally Significant Areas and Life Science Areas of Natural and Scientific Interest as shown on Figure 3 following is amended:
  - (a) By deleting the Hamlet identifications from the lands outlined in black; and,
  - (b) By designating the lands outlined in black and coloured pink within the City of Vaughan as Urban Area.
- 2. That Map 4 Key Hydrologic Features as shown on Figure 4 following is amended:
  - (a) By deleting the Hamlet identifications from the lands outlined in black; and,
  - (b) By designating the lands outlined in black and coloured pink within the City of Vaughan as Urban Area and continuing to identify Wetlands and Permanent or Intermittent Streams within the subject lands.
- 3. That Map 5 Woodlands as shown on Figure 5 following is amended:
  - (a) By deleting the Hamlet identification from the lands outlined in black; and,
  - (b) By designating the lands outlined in black and coloured pink within the City of Vaughan as Urban Area and continuing to identify Woodlands within the subject lands.
- 4. That Map 6 Wellhead Protection Areas as shown on Figure 6 following is amended:
  - (a) By deleting the Hamlet identifications from the lands outlined in black; and,
  - (b) By designating the lands outlined in black and coloured pink within the City of Vaughan as Urban Area.
- 5. That Map 8 Agricultural and Rural Areas as shown on Figure 7 following is amended:
  - (a) By deleting the Hamlet identifications from the lands outside of the Greenbelt Plan; and,
  - (b) By deleting the lands hatched in black from the Agricultural Area in the City of Vaughan and
  - (c) By deleting the lands cross -hatched in black from the Rural Area in the City of Vaughan
- 6. That Map 11 Transit Network as shown on Figure 8 following is amended by designating the lands outlined in black, hatched and coloured pink within the City of Vaughan as Urban Area and continuing to identify the Existing Commuter rail network and Proposed Go Station within the subject lands.

Po7 - Planning Committee\2010\September\ROPA 1, 2 and 3\ROPA 2\Proposed ROPA 2 - Vaughan Urban Expansion text as revised Sept 2010.doc







# EXCERPT FROM MAP 3

# ENVIRONMENTALLY SIGNIFICANT AREAS AND AREAS OF NATURAL AND SCIENTIFIC INTEREST



© Copyright, The Regional Municipalities of Durham and Peel, County of Simcoe, City of Toronto © Queens, Printer for Ontario 2003-2010, Includes Greenbelt and Oak Ridges Moraine Boundaries and Water Features

> Figure 3 to 19OP-2009-002 as modified September 2010

