Ballantrae Water

Ballantrae Long-Term Water Supply Class Environmental Assessment

PUBLIC CONSULTATION CENTRE #2 April 24, 2017



Study Background

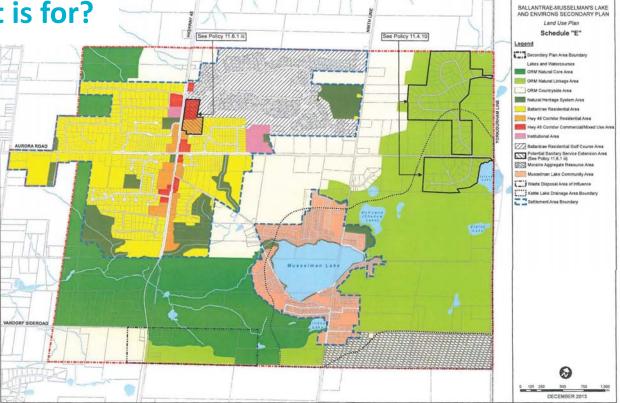
Are you wondering what this Class Environmental Assessment is for?

Town of Whitchurch-Stouffville Official Plan Amendment (OPA-136)

The Region is reviewing OPA-136, which proposes to increase the longterm population within the Ballantrae and Musselman Lake Settlement Areas from 5,900 residents to 6,230.

Regional Water Supply

The Region must determine how best to supply water to this projected growth.



OPA-136 Proposed Land Use Plan (source: Town of Whitchurch-Stouffville) Provided for information purposes only



Study Area

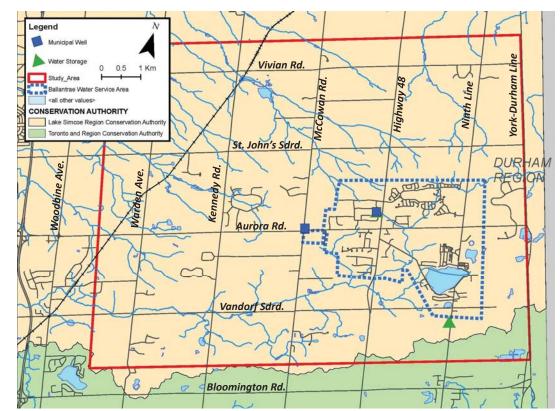
The Class EA Study Area extends beyond the Water Service Area.

Service Area

The Ballantrae Water Service Area includes the Regional Well facilities, the Elevated Tank, and the area containing all currentlyserviced residents.

Class EA Study Area

The Class EA Study Area includes the Service Area <u>plus</u> an assessment of the lands that *could potentially be impacted* by any new infrastructure requirements.



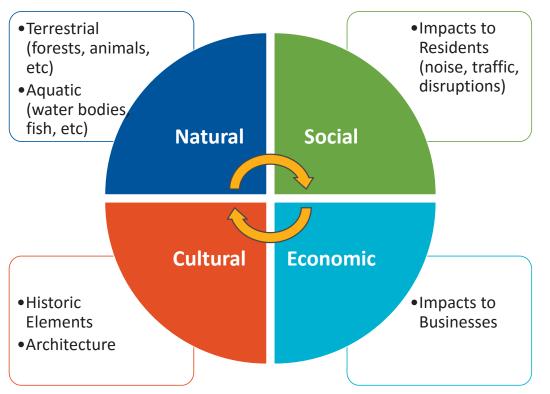
Class EA Study Area





Class EA Process Explained

The Class EA Process ensures that the environment is protected.



Public Consultation

Through the Class EA Process, there are several opportunities for you to provide input:

- Notice of Commencement (June 2016)
- Public Consultation Centres:
 - PCC #1: November 2016
 - PCC #2: Tonight
- Notice of Completion (Fall 2017)

We need you to participate in the process!



Where We Are

We are nearing the completion of Phase 2.

Identify the Problem

There is not enough supply for the proposed growth

Identify Alternative Solutions

Several viable alternative solutions are being considered.

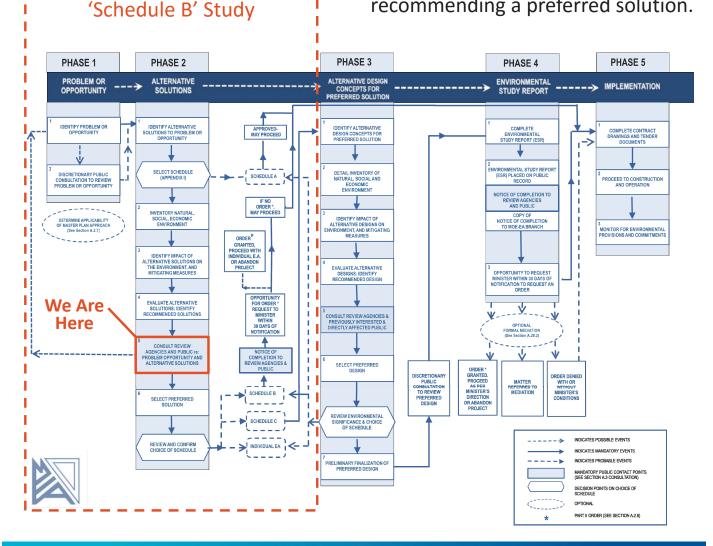
Extent of Present

Inventory of the Environments

We have considered how the solutions could impact the environment.

Evaluate and Rank the Alternatives

We have generated a ranking of the potential alternatives, and are recommending a preferred solution.





Summary of Previous PCC

Public Consultation Centre #1 was held November 21, 2016

Purpose of PCC #1:

- Explain the Class EA Process
- Define the Problem Statement
- Identify Long-List of Alternatives
- Present the Review of the Environments
- Present the Potential Impacts on the Environments

Attendance:

- Approximately 50 Attendees; 25 Formally singned-in
- Region and Town Staff attended, as did Mayor Altmann and a representative from LSRCA
- Primarily interested residents, with some developer representation



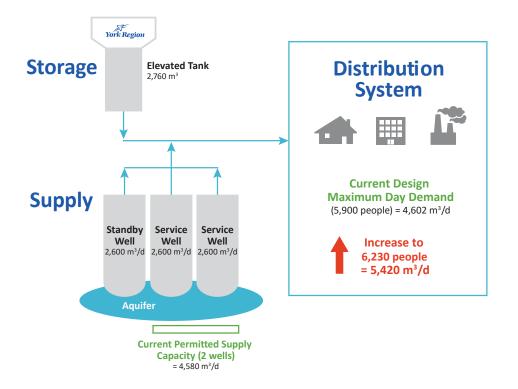
Key Issues/Concerns:

- Concern regarding a "shortage of water", or sustainability of the aquifer
- Concern about growth in general (most wanted less; some wanted more)
- Impacts to existing private wells



Existing Water Supply System

What facilities currently exist? What do we need for the future?



Current Water System Capacity

The supply infrastructure is the responsibility of the Region, and currently consists of:

- 3 Supply Wells (2 Service, 1 Standby)
- 1 Elevated Tank
- Capacity for 5,900 residents and businesses

Required Future Water Supply Capacity

To service the projected growth to 6,230 residents, the water supply capacity needs to be increased slightly, to 5,420 m³/day.



Class EA Problem Statement

Environmental Assessments must have clear Problem Statements.

There is growth proposed for Ballantrae/Musselman Lake.

There is insufficient supply capacity to service the future growth.

The Class EA Process will assess the water supply alternatives. Amendment No. 136 (OPA 136) to the Town of Whitchurch-Stouffville Official Plan (Ballantrae-Musselman Lake and Environs Secondary Plan) proposes to increase the population of Ballantrae-Musselman Lake. Regional approval of the Amendment is pending.

The Firm Capacity of the municipal water supply and the existing water storage volume are not adequate to meet the long-term water supply requirements of the community, based on York Region's current design criteria.

Servicing the proposed growth may require an increase in the water supply and storage volumes, and also the Permit to Take Water maximum daily water taking. For this, a Schedule B Class EA is required.



Other Studies & Reports

This Class EA must also consider input from the following documents.



Places to Grow

This Provincial Policy establishes growth within the Greater Golden Horseshoe Area (including York Region).


	O . D. M
L :	Oak Ridges Moraine
I .	Conservation Plan
	Conservation Plan

Oak Ridges Moraine Conservation Plan

The ORMCP places some environmental restrictions on infrastructure projects, recognizing the sensitivity of the lands within the Oak Ridges Moraine.



Whitchurch-Stouffville OPA-136 This OPA establishes the base servicing requirements that the Region will have to provide should the OPA ultimately be approved.



York Region 2016 Water/Wastewater Master Plan

This recently-updated Master Plan establishes the water supply and servicing strategy for all communities within the Region.



Alternative Solutions

What are the possible solutions to address the future water supply needs?

- 1. Do Nothing: Permit the growth, but do not increase the supply.
- **2. Limit Community Growth:** Limit growth to the capacity of the existing supply.
- **3. Implement Water Conservation:** 'Stretch' the water supply by using less.
- 4. Expand the Existing Well Sites: Provide an additional well, or bigger pumps.
- 5. Develop a New Well, on a New Site: Establish a third well site, and a new groundwater treatment process.

- 6. Rely on Private Wells: Permit new development to be serviced by private wells
- 7. Develop a New Surface Water Supply: Build a treatment plant .
- 8. Extend a Nearby Water System: Pipe water in from Stouffville or Newmarket.
- **9. Water Reclamation or Re-Use:** Reduce reliance on the Regional water supply by encouraging adoption of "grey-water" systems.



Alternatives Not Carried Forward

Two of the Alternatives Identified are <u>not</u> being carried forward.

7. Develop a New Surface Water Supply

- Musselman Lake is the closest water body;
- It is a 'Kettle' lake, with no inlets or outlets;
- This alternative would require stringent regulatory and environmental approvals;
- There would be operational challenges related to merging a surface-water supply with a groundwater supply;
- This would require a separate treatment process, which had significant financial considerations.

This alternative will not be carried forward in the EA at this time.

9. Water Reclamation or Re-Use

- This would require treatment equipment installed in private homes;
- Some of the household water use (irrigation, toilet flushing) could come from these "grey water" systems, reducing the demand on the municipal system;
- This can be considered as an optional component of an overall "Water Conservation" strategy.

This alternative will be considered as part of Alt. 3.



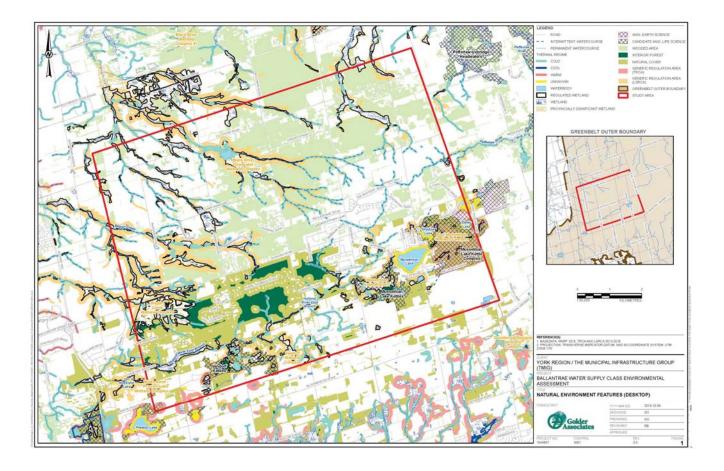


Natural Environment

The Study Area contains numerous natural environment features.

- Numerous creek tributaries, lakes, and ponds
- Oak Ridges Moraine
- Greenbelt Planning Area
- Designated Greenlands system
- Meadows, forests, woodlands

- Provincially-significant wetlands
- Areas of natural scientific interest
- Warm, cool, and coldwater fish species
- Species at risk and Supporting Habitat





Cultural Heritage

There are four known cultural heritage resources on two existing sites.

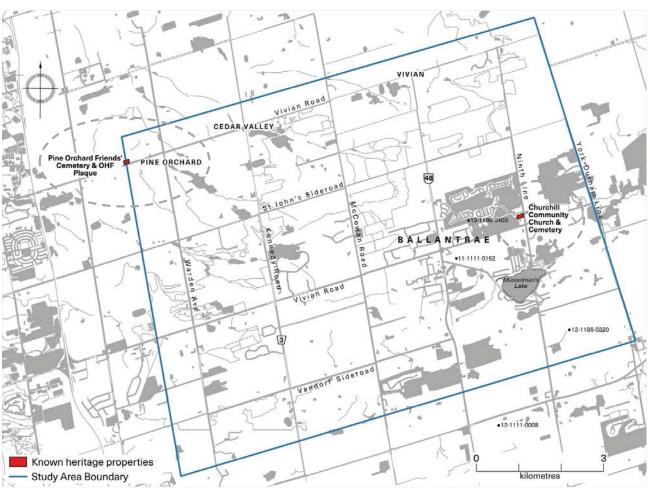
#15336 Ninth Line

- Churchill Community Centre (a congregational church, c. 1841)
- Churchill Cemetery

#2684 Vivian Road

- Pine Orchard Friends' Cemetery (a pioneer cemetery, *c.1814*)
- Ontario Heritage Foundation Plaque on the Pine Orchard Union Church

Other potential cultural heritage resources may also exist.







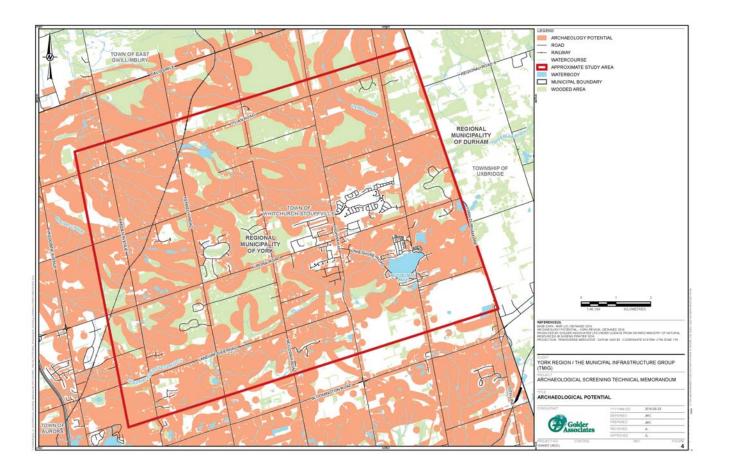
Archaeology

Whitchurch Township was established in 1792, and has high archaeological potential.

York Region's Archaeological Potential Model indicates much of the study area exhibits archaeological potential for the identification of pre-contact Aboriginal and historical Euro-Canadian archaeological resources.

Confirmed Archaeological Sites There are 26 Registered Sites within the Study Area:

- 13 pre-contact Aboriginal
- 10 historical Euro-Canadian
- 3 of unknown cultural affiliation





Geotechnical

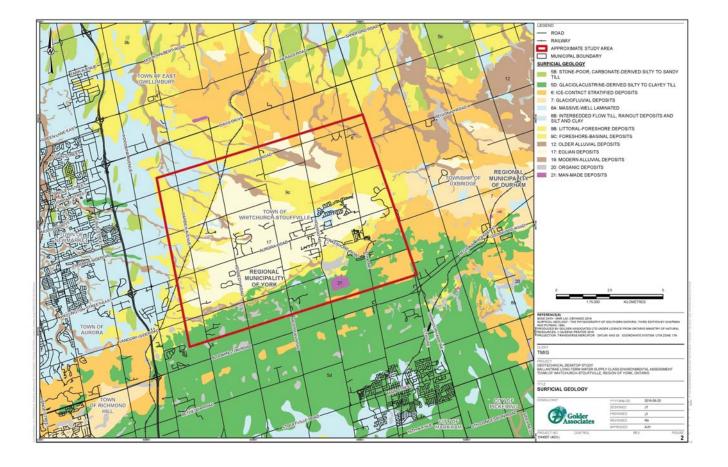
Subsurface conditions were reviewed to assess potential construction challenges.

Surficial Geology

- Mostly silt, sand and gravel deposits
- Sand and clay found in the N-W portion of the Study Area
- Silt and clay till present in the South of the Study Area

Glacially-Derived Till

- Retreating glaciers have deposited boulders, which may have to be removed to build new infrastructure (like watermains).
- Could have cost impacts.







Hydrogeology

Hydrogeology deals with the movement of groundwater in the soil and rocks.

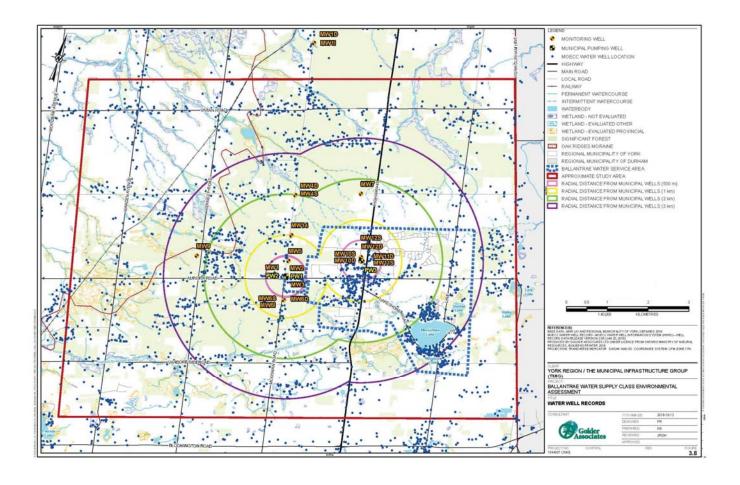
Municipal Supply Wells

The Region currently operates three municipal supply wells on two sites:

- Wells 1 and 2 are at Aurora Road and McCowan Road
- Well 3 is on Highway 48

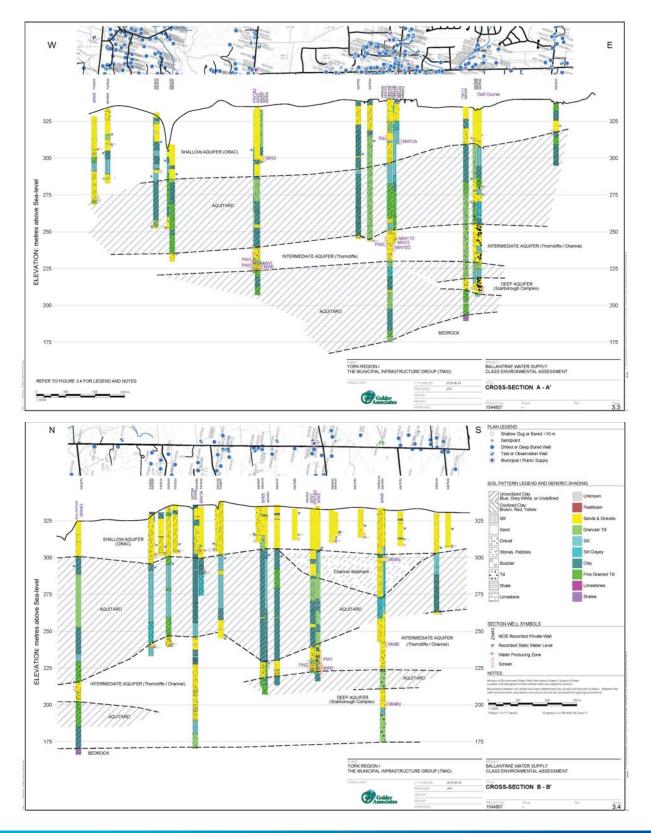
Other Permitted Users

- Seven other Permits To Take
 Water in the Study Area, issued by the MOECC.
- Hundreds of private wells within the Study Area.





Hydrogeology





Environmental Impacts

How solutions could impact the environment

Technical, policy, and financial impacts will also be considered in the overall recommendation.

		Alternative 1: Do Nothing	Alternative 2: Limit Community Growth	Alternative 3: Implement Water Conservation	Alternative 4: Expand the Existin Well Sites	Alternative 5: g Develop a New Well on a New Site	Alternative 6: Rely on Private Wells	Alternative 8: Extend a Nearby Water System						
	Aesthetics -Removal of vegetation -Compatibility with Landscape	(no impact)	(no impact)	(no impact)	(no impact)	Small site required	(no impact)	(no impact)						
1ENT	Heritage Properties -Disruption and/or destruction of archaeological, cultural, or heritage sites	(no impact)	(no impact)	(no impact)	(no impact)	No significant impact anticipated	(no impact)	No significant impact anticipated						
SOCIAL ENVIRONMENT	Noise and Vibration -Changes in Existing noise and vibration levels -Disruption during construction	(no impact)	(no impact)	(no impact)	There would be only minor works associated with well upgrades	Disruption will be isolated to the selected site, and only during construction	Construction duration would be extended	Disruption will extend over several kilometres						
SOCIAL F	Residential, commercial, industrial, institutional -Temporary disruption during construction -Safety and movement patterns of pedestrian traffic -Change in use or layout due to property loss	Water demands would exceed supply	The approved growth of the Town would be halted	Requirement to decrease the volume of water used compared with current use	(no impact)	Disruption will be isolated to the selected site, and only during construction	Construction duration would be extended. New properties would be responsible for maintaining their private wells	Disruption will extend over several kilometres						
	Utilities -Effects on other utilities	(no impact)	(no impact)	(no impact)	(no impact)	Most of the construction work would be confined to the selected site	(no impact)	Works would be installed along existing right-of- ways						
	Agriculture -Change in crop yield -Reduced viability due to land loss	(no impact)	(no impact)	(no impact)	(no impact)	Small site required	(no impact)	(no impact)						
ENT	Fish, Aquatic Wildlife and Vegetation -Presence of Endangered / threatened species -Effects of timing or construction activities	(no impact)	(no impact)	(no impact)	(no impact)	No significant impact anticipated	Potential impacts depending on number and location of private wells	All potential alignments will include construction near wooded areas and creek crossings						
VIRONM	Groundwater -Change in quantity -Interference with private wells -Impact on levels	(no impact)	(no impact)	(no impact)	Small increase in the aquifer drawdown (depth and radius)	Small increase in the aquifer drawdown (depth and radius)	The private wells will be relatively small, but potentially cumulative	Impact during construction only						
NATURAL ENVIRONMENT	Soil and Geology -Erosion or compaction during construction	(no impact)	(no impact)	(no impact)	(no impact)	Geological Impacts will be isolated to a relatively small site	(no impact)	Potential geological impacts along several kilometres of construction						
	Watercourses and Surface Drainage -Diversion and/or channelization of watercourses -Effects on floodplain -Water level impacts	(no impact)	(no impact)	(no impact)	(no impact)	Impact during construction only	The private wells will be relatively small, but potentially cumulative	All potential alignments will include creek crossings						
	Terrestrial Vegetation and Wildlife -Presence of Endangered/Threatened Species or their habitat	(no impact)	(no impact)	(no impact)	No significant impact anticipated	No significant impact anticipated	(no impact)	All potential alignments will include construction near wooded areas						
	Key to Magnitudes of the	ey to Magnitudes of the Potential Impacts:												
	No Impact	· stentia impacts.	Low Impact	Moderate	Impact	High Impact		Jndefined						
						0 1.000		ondenned						

Ballantrae Water



Technical Requirements

The specific Technical Requirements of each of the Alternative Solutions was identified as part of the overall evaluation

Do Nothing:

• No technical requirements

Limit Community Growth:

• Increase "Permit to Take Water" Limit

Implement Water Conservation:

• Additional Water Conservation Promotion and Incentives

Expand the Existing Well Sites:

- Increase "Permit to Take Water" Limit
- Mechanical Upgrades of 184 m³/day.

Develop a New Well, on a New Site:

- Increase "Permit to Take Water" Limit
- A New Well (184 m³/day) and treatment
- Property for well and treatment system
- Watermain connection (500m or less)

Rely on Private Wells:

• Private well on each new property

Extend a Nearby Water System:

- Minimum of 2.5km of Feedermain
- Booster Pumping Station (2.1L/s)
- Property for Booster Pumping Station
- sRechlorination Facility



Evaluation and Ranking

This summarizes the detailed evaluation and justification

	Do Nothing	Limit Community Growth	Implement Water Conservation	EXPAND THE EXISTING REGIONAL WELL SITES	Construct a New Well on a New Site	Allow Servicing of New Development Through Private Wells	Extend Adjacent System	
Technical Feasibility	Demands would exceed supply.	Technically feasible.	Yes, but this alternative carries risk.	Technically feasible.	Technically feasible.	Yes, but there could be water quality concerns	Yes, but impractical for such a small volume	
Satisfies OPA- 136	No. Future water demands would exceed supply capacity	No. Population would be limited to 5,900 (the capacity of the existing wells)	Possibly. Variability in program success presents risk.	Yes	Yes	Possibly, depending on the availability of groundwater at development sites.	Yes	
Satisfies Design Standards	No.	Yes	No, but it is possible that future employment water demands are low.	Yes.	Yes.	Yes.	Yes	
Complies with Legislative Requirements	No. Wells would operate beyond their approved production limits.	Possibly. Compliance with ORMCP would be responsibility of developers.	Possibly. Compliance with ORMCP would be responsibility of developers.	Possibly. Compliance with ORMCP would be responsibility of developers.	Possibly. Compliance with ORMCP would be responsibility of developers.	No. Private servicing contravenes the Provincial Policy Statement.	Unlikely, as there are better alternatives that do not cross the Oak Ridges Moraine	
Provides Operational Flexibility	There will be challenges, as demands will exceed supply.	This will remove all existing available operational flexibility.	Removes existing flexibility, but could result in demands of less than capacity.	No impact to existing operation.	Enhances the operational flexibility by providing another site.	No impact to existing operation.	Enhances the operational flexibility by providing access to another supply.	
Impact on Natural Environment	No impact, as no infrastructure is required.	No impact, as no infrastructure is required.	No impact, as no infrastructure is required.	No impact, as upgrades are contained within the existing facilities.	Moderate during construction, but mitigable.	Minor during construction, but mitigable	Potentially significant, due to heavy construction	
Impact on Socio-Cultural Environment	Significant, as demand would exceed supply.	Significant, in that the approved growth of the Town would be halted.	Low, as residents and businesses would need to limit consumption.	No impact, as upgrades are contained within the existing facilities.	Minor (and temporary) during construction.	Moderate, as construction duration will be extended. Homeowners will be responsible for maintaining wells	Significant, as there will be long- term construction along major arterial roads.	
Cost	Low.	Very low.	Low, with a risk of future upgrades if conservation not successful enough.	Low.	Very high.	Moderate costs will be downloaded to homeowners for future maintenance.	Very high.	
OVERALL RANKING	7	4	2	1	3	5	6	
		Lowest Impact Most Preferred			Greatest Impact Least Preferred			



Recommended Preferred Solution

The evaluation has identified that "Expand the Existing Wells Sites" is the preferred solution



Upgrade Options:

- Increase capacity of Wells 1 and 2 (same site)
- Increase capacity of Wells 1 and 3 (two sites)
- Increase the capacity of all three wells

Extent of Work Required:

Overall, the changes required are minor in nature, consisting of modifications to the operational set-points or existing mechanical equipment.

Environmental Impacts:

Minor; all upgrades within existing facilities



Next Steps: Proceed to Implementation

We will receive comments and Confirm the Preferred Alternative. We will produce a Project File for Public Review.

1. Receive and Review Comments

The Study Team will review and consider all comments.

2. Select the Preferred Solution We will confirm whether the recommended solution should be selected

3. Prepare Project File

All of the project documentation will be compiled into a document that will be made available for public review for a period of 30 days.

4. Implement the Preferred Solution

	Jun 2016	July	Aug	Sept	Oct	Nov	Dec	Jan 2017	Feb	Mar	Apr	May	Jun	July	Aug	Sept	Oct	Nov	Dec
Notice of Commencement																			
Identify problem or opportunity																			
Develop Alternative Solutions																			
Public Consultation Centre #1																			
Evaluate/Identify Recommended Solution																			
Public Consultation Centre #2																			
Prepare Final Report Agency Review																			
Notice of Completion																	\diamond		
30 Day Public Review																			



We Want to Hear from You!

Your feedback is very important. Let us know what you think.





Speak with Us

If any of the information presented is not clear, please track down a member of the Project Team (we're wearing name tags).

Complete a Comment Form

Comment forms and pens are available on the tables in the room. All responses are reviewed and considered, and become part of the Project File. Personal identifying information will be kept confidential.



Follow the Process

Information will be updated on the Region's Website: **york.ca/ea** You can also call Shivan Narine (Region PM) at 1-877-464-9675 (x75370) or e-mail BallantraeWater@york.ca to request to be kept updated.

